

Context Location Map

LOCATION:

Part Lots 4 & 5, Concession 2

APPLICANT:

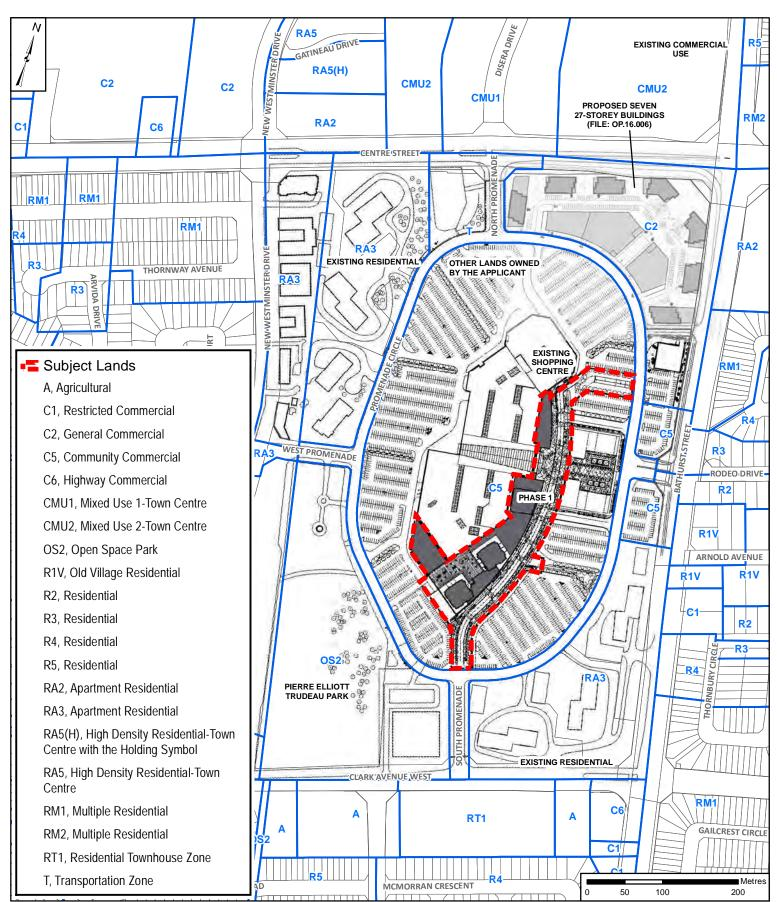
Promenade Limited Partnership



Attachment

OP.18.013, Z.18.020

DATE:



Location Map

LOCATION:

Part Lots 4 & 5, Concession 2

APPLICANT:

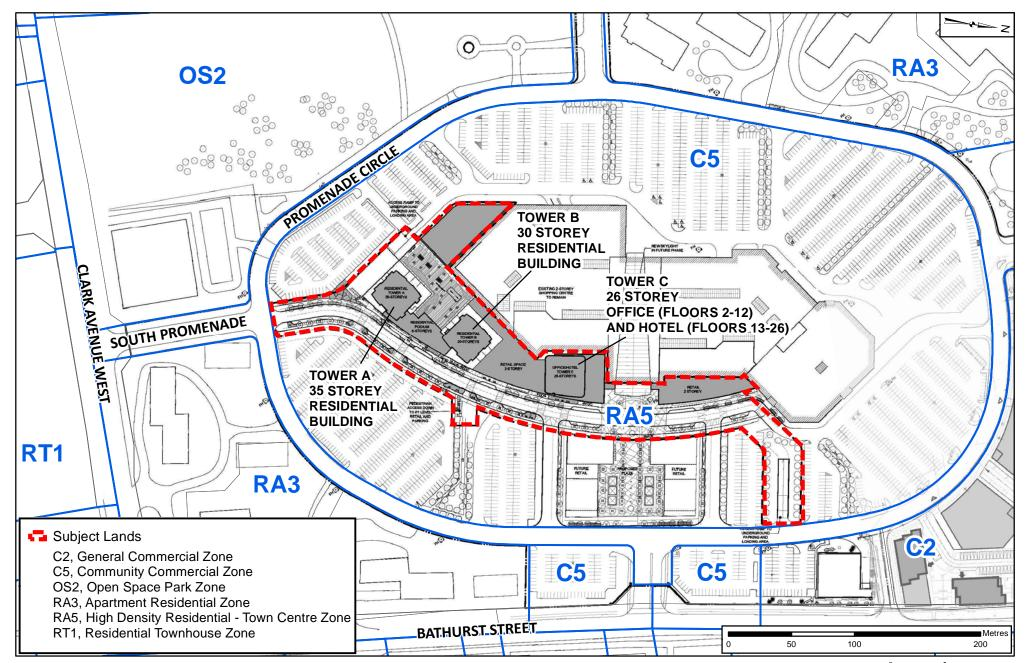
Promenade Limited Partnership



Attachment

FILES: OP.18.013, Z.18.020

DATE: January 22, 2019



Site Plan and Proposed Zoning

LOCATION:

Part Lots 4 & 5, Concession 2

APPLICANT:

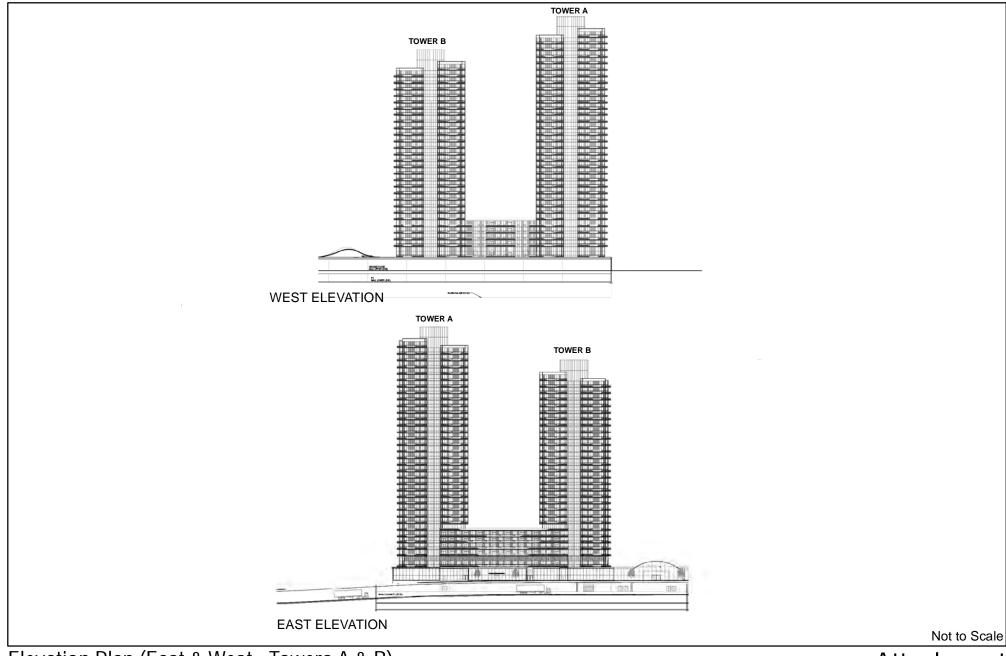
Promenade Limited Partnership



Attachment

FILES:

OP.18.013, Z.18.020



Elevation Plan (East & West - Towers A & B)

LOCATION:

Part Lots 4 & 5, Concession 2

APPLICANT:


Promenade Limited Partnership



Attachment

FILES: OP.18.013, Z.18.020

DATE:



Elevation Plan (East & West - Tower C)

LOCATION:

Part Lots 4 & 5, Concession 2

APPLICANT:

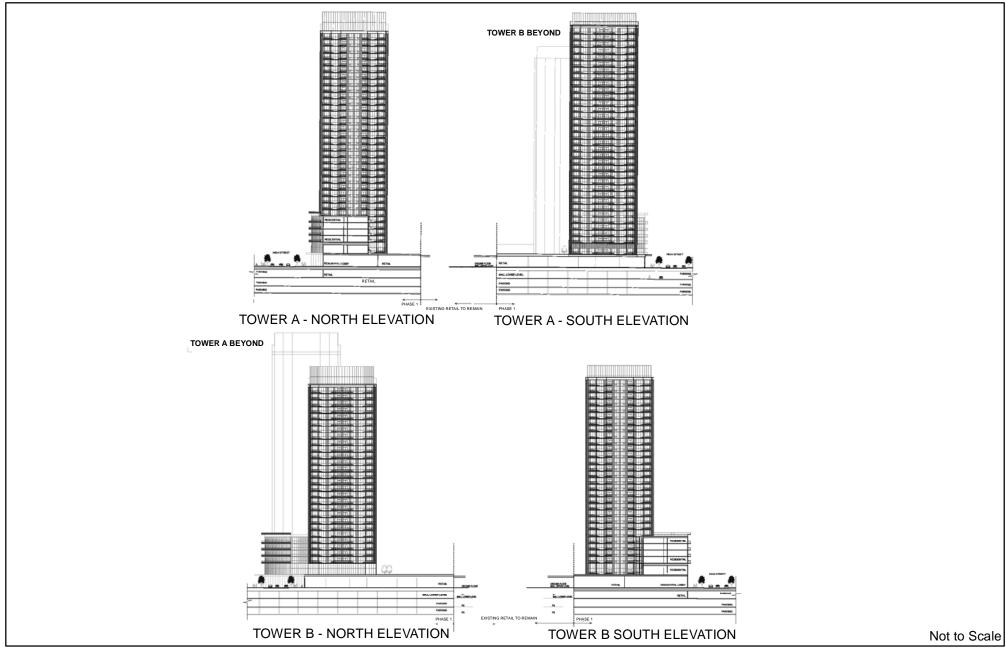
Promenade Limited Partnership



Attachment

FILES: OP.18.013, Z.18.020

DATE:



Elevation Plan (North & South - Towers A & B)

LOCATION:

Part Lots 4 & 5, Concession 2

APPLICANT:

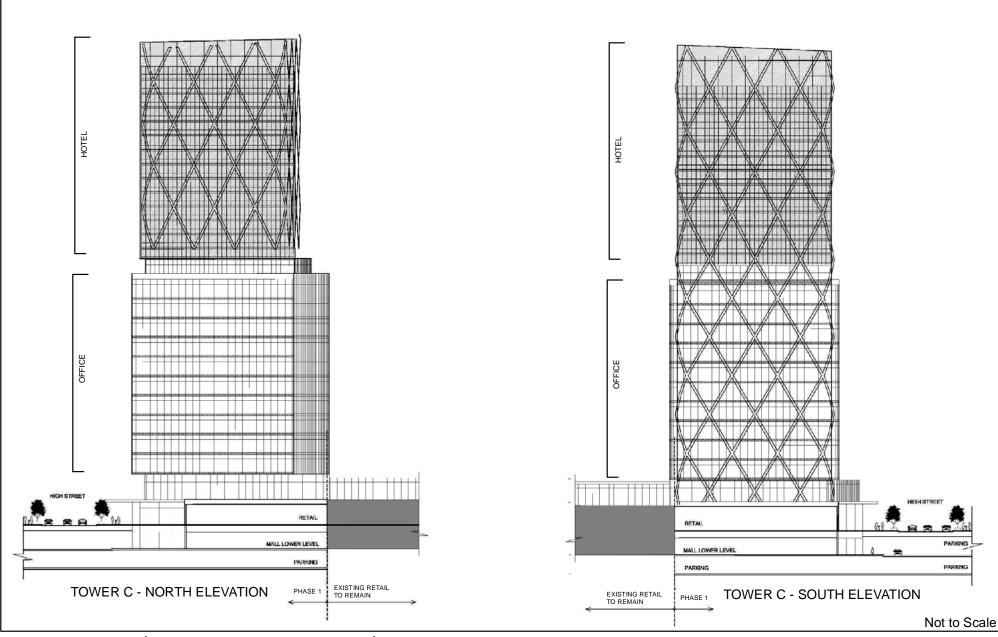
Promenade Limited Partnership



Attachment

OP.18.013, Z.18.020

DATE:



Elevation Plan (North & South - Tower C)

LOCATION:

Part Lots 4 & 5, Concession 2

APPLICANT:

Promenade Limited Partnership



Attachment

OP.18.013, Z.18.020

DATE: