

Context Location Map

LOCATION: Part of Lot 4, Concession 9; 7541 Highway 50

APPLICANT:

Arbor Memorial Inc.

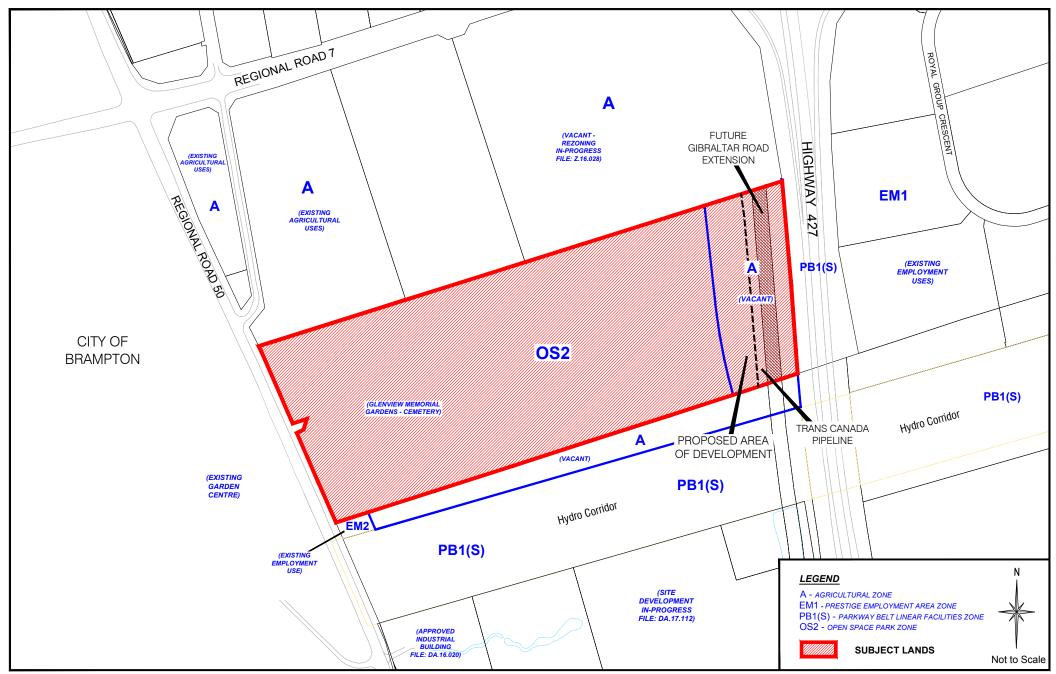


Attachment

FILE: Z.18.002

DATE:

December 5, 2018



Location Map

LOCATION: Part of Lot 4, Concession 9; 7541 Highway 50

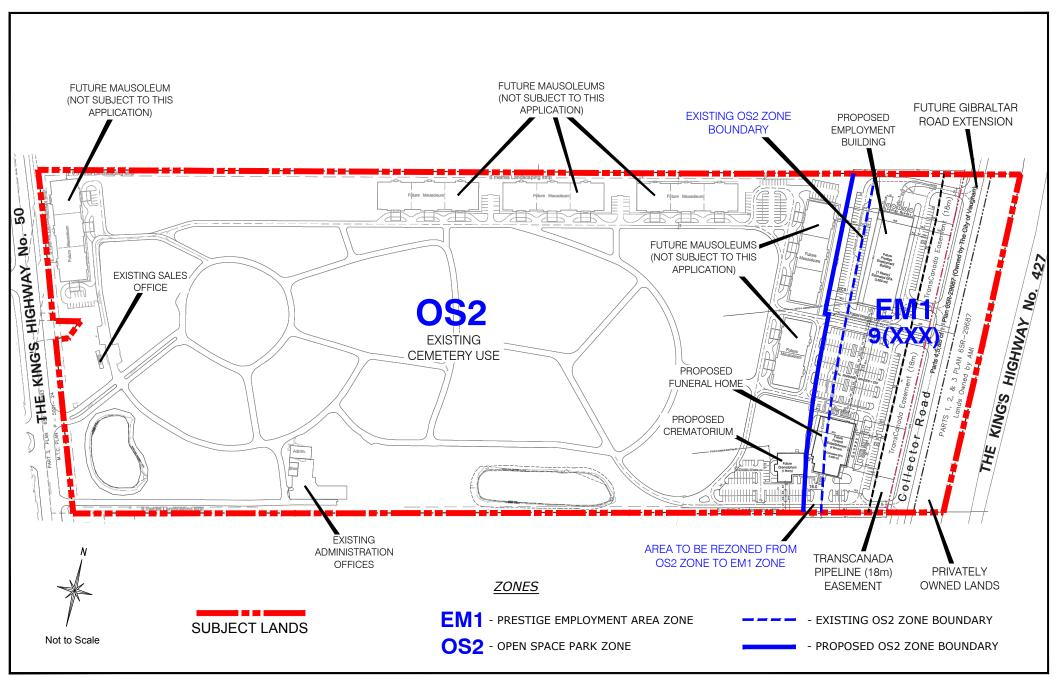
APPLICANT:

Arbor Memorial Inc.



Attachment

FILE: Z.18.002 DATE: December 5, 2018



Proposed Zoning and Overall Site Plan

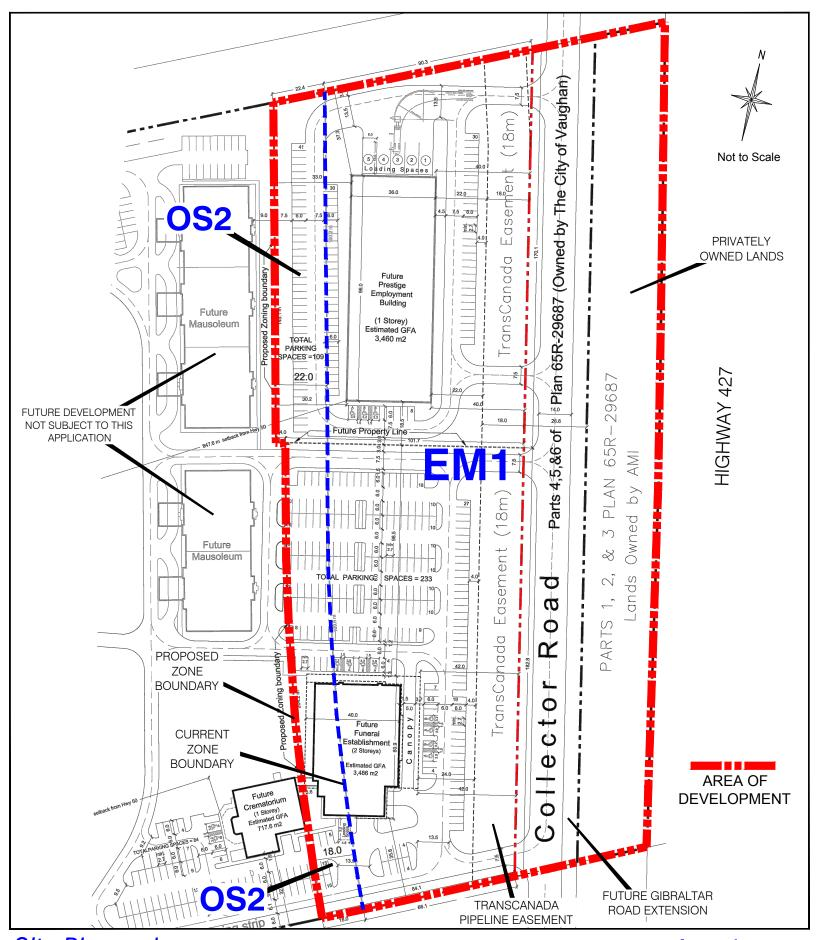
APPLICANT: LOCATION: Part of Lot 4, Concession 9;

Arbor Memorial Inc. 7541 Highway 50



Attachment

Z.18.002 DATE: December 5, 2018



Site Plan and Proposed Zoning

APPLICANT: LOCATION: Part of Lot 4,
Arbor Memorial Inc. Concession 9; 7541 Highway 50



Attachment

FILE: Z.18.002 DATE: December 5, 2018