Attachment 1

Thornhill Sustainable Neighbourhood Action Program

City of Vaughan Committee of the Whole (Working Session)







Sustainable Neighbourhood Action Program (SNAP)

A neighbourhood-based solution for sustainable urban renewal and climate action




Develops and implements Action Plans for all land uses

Brings together technical objectives with residents' priorities.

Works with local groups and develops partnerships with all sectors to make things happen.

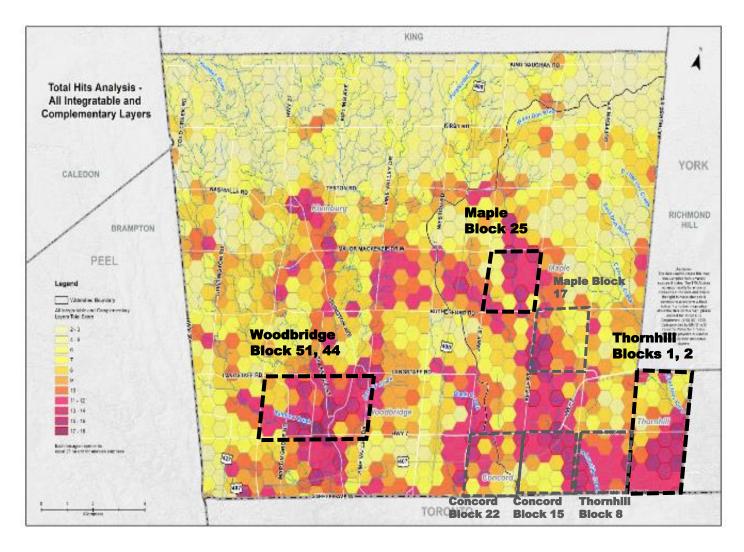


Neighbourhood Selection Process

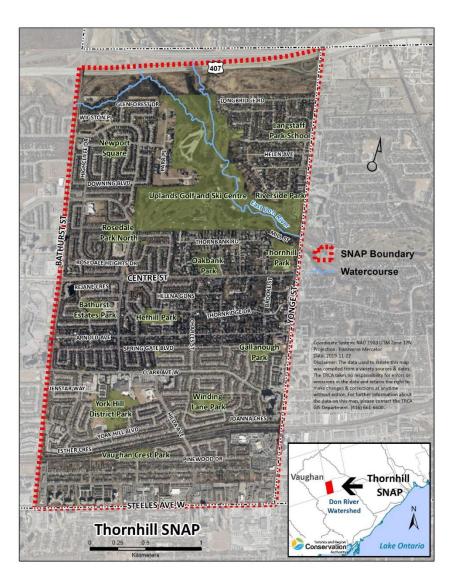


25 ha Hexagonal Units





Thornhill Neighbourhood



Key Priorities:

- Flood vulnerable area
- High priority for low impact development for stormwater mgmt.
- Highest energy use in Vaughan
- One of highest water use in York Region
- Urban heat stress
- Areas of concentrated disadvantage (South)

Planned Capital Projects

- Gallanough Park and Area SWM Improvements EA
- Gallanough & York Hill Park Redevelopment
- Garnet A. W CC Retrofit
- Road Improvements (Clark Ave., Centre St., Atkinson Av., Hilda Av.)
- York Region South York Greenway Project
- Vaughan Super Trail Project

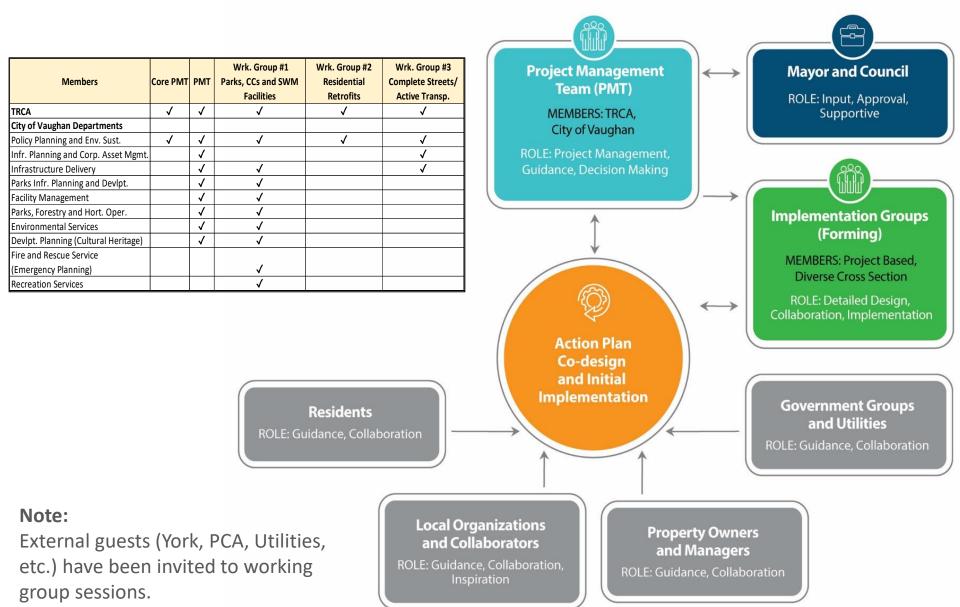
Thornhill SNAP Sustainability Framework



SNAP Action Planning Process



SNAP Governance Structure – Action Planning





Community Engagement Activities

- One-on-one meetings (9 local stakeholders)
- Survey mailed to every household (103 responses)
- Indigenous Peoples meetings (3 First Nations)
- Co-Planning workshop (70 attendees)
- 2 Virtual Open House sessions (30 attendees)
- 3 Virtual Signature Projects workshops (132 attendees)
- Site visits with local organizations
- Volunteer capacity building meetings
- E-mail exchange with residents
- Website, Newsletters, List-serve

Opportunities for Community Connections Revitalized, More Nature, and **Unique Parks Env. Education** Celebration of Green Buildings & What we Heard Historical Supports for Heritage **Home Retrofits** Improved Bike Accessibility for and Pedestrian Seniors and Users Experience More Arts and w/ Special Needs Culture

Integrated Action Areas - Design Principles







1. Connected Places, People and Ecosystems

- Connect greenspace, institutions and destinations through trails & wayfinding
- Improve walkability and bike ability
- Improve accessibility for all and places to sit
- Provide more trees and connected habitat
- Add more shade to parks and open spaces
- Create unique destinations
- Incorporate multi-age, multi-season recreation
- Incorporate art, history and culture
- Make public spaces safer
- Encourage contact with nature
- Encourage community connections

Integrated Action Areas - Design Principles







2. Residential Retrofits

- Address multiple sustainability and resiliency objectives (GHG, Water, Trees, Flood, etc.)
- Customize to local building stock
- address Thornhill residents' priorities and main obstacles
- Cross-promote through other neighbourhood initiatives
- Customize marketing and incentives
- Pilot for Local Improvement Charges Financing

Integrated Action Areas - Design Principles





- 3. Greening and Humanization of Institutional & Commercial Properties and Multi-Unit Residential Buildings (MURB)
- Create sustainable and resilient buildings
- Contribute to natural heritage
- Connect to active transportation
- Make fully accessible for all user abilities
- Encourage community connections
- Encourage environmental education
- Integrate celebration of arts, culture, history
- Consider use as emergency centres for extreme climate events
- Consider offering local food options
- Prioritize safety

Thornhill SNAP Action Plan Map

Connected Places, People & Ecosystems

Series of initiatives, including an Active Transportation Plan for improved pedestrian and cycling options, a Green Infrastructure Plan to add more trees and habitat across the neighbourhood and improve stormwater management, as well as initiatives related to the Revitalization of Parks and Open Spaces as interesting destinations with diverse amenities that respond to current community priorities. Inclusion of educational and cultural programming and events to encourage community connections.

Residential Retrofits

Provision of supports and programming for homeowners to assist them with identification and implementation of actions to make their homes and their properties more efficient and more resilient to extreme climate events.

Greening and Humanization of Commercial and Institutional (CI) Properties and Multi-Unit Residential Buildings (MURBs)

Focus on creating more sustainable and resilient buildings, parking lots and outdoor spaces associated with MUR, institutional and commercial properties within the community. Development of spaces within these properties that celebrate culture and history and that allow the community to gather and connect.

PUBLIC REALM SIGNATURE ---PROJECTS

Innovative projects that will demonstrate how multiple co-benefits and diverse, neighbourhoodwide objectives can be achieved on the site.





Next Steps

- Integrate feedback from City of Vaughan Council
- Present the draft of the Action Plan report to the community
- Bring final Action Plan report back to Council in Fall 2021
- Move forward on quick start projects
- Develop detailed designs for Signature Projects including the Thornhill Home Retrofit Program
- Continue fundraising to match capital funding for implementation

Thank you!





