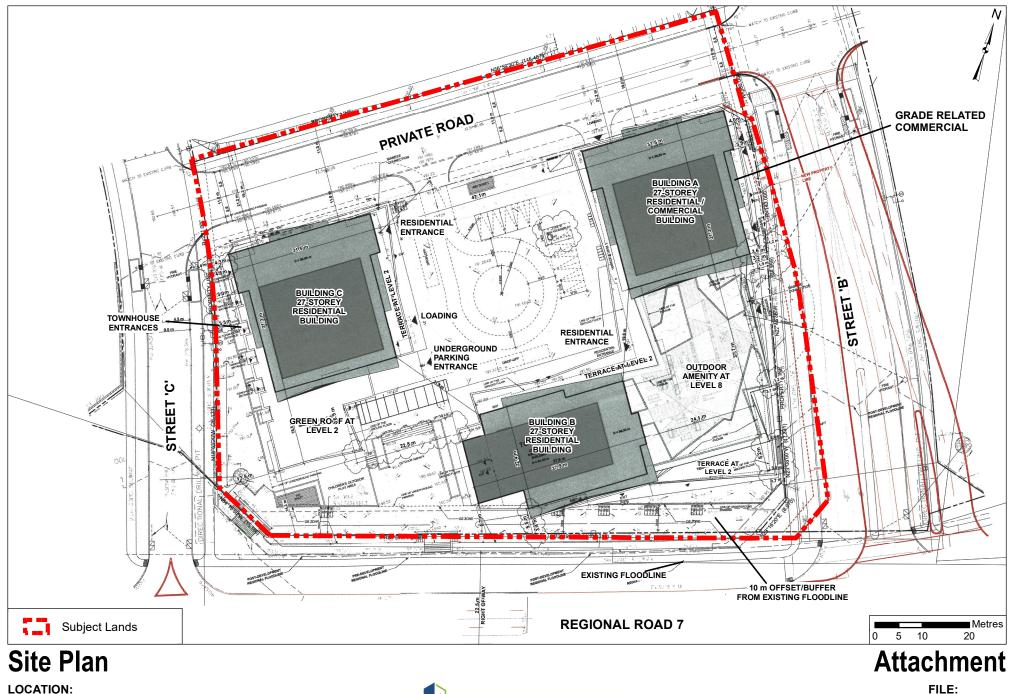


Development Planning

1834375 Ontario Inc. (Liberty Development Corporation)

DATE:

October 7, 2019



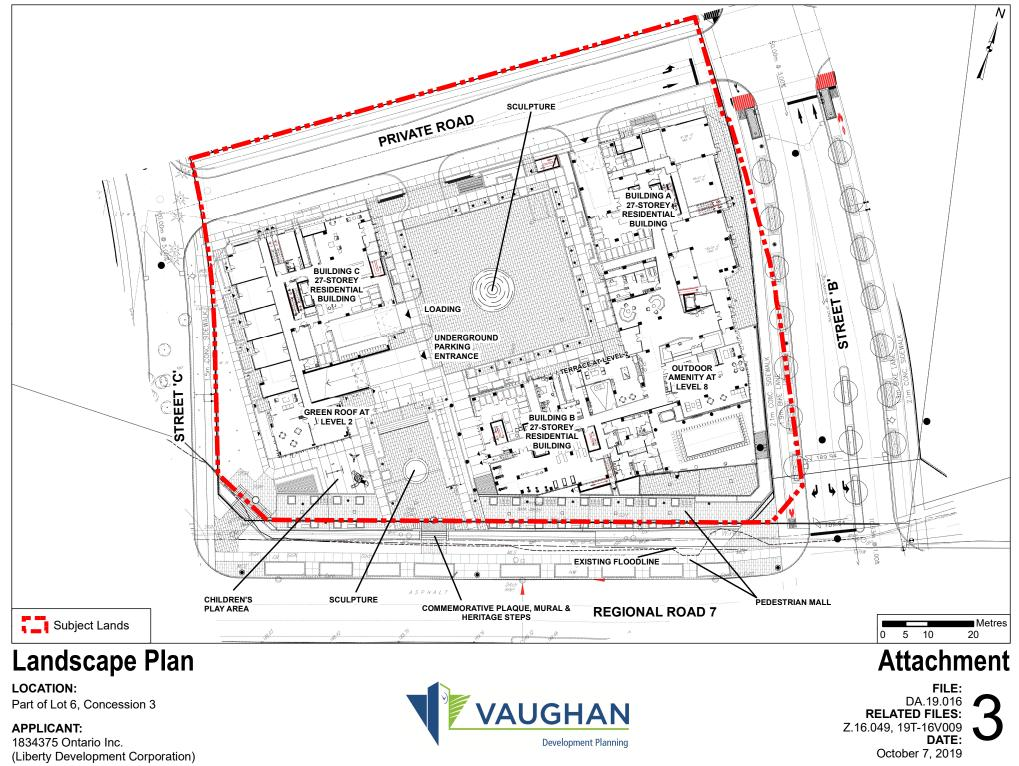
Part of Lot 6, Concession 3

APPLICANT:

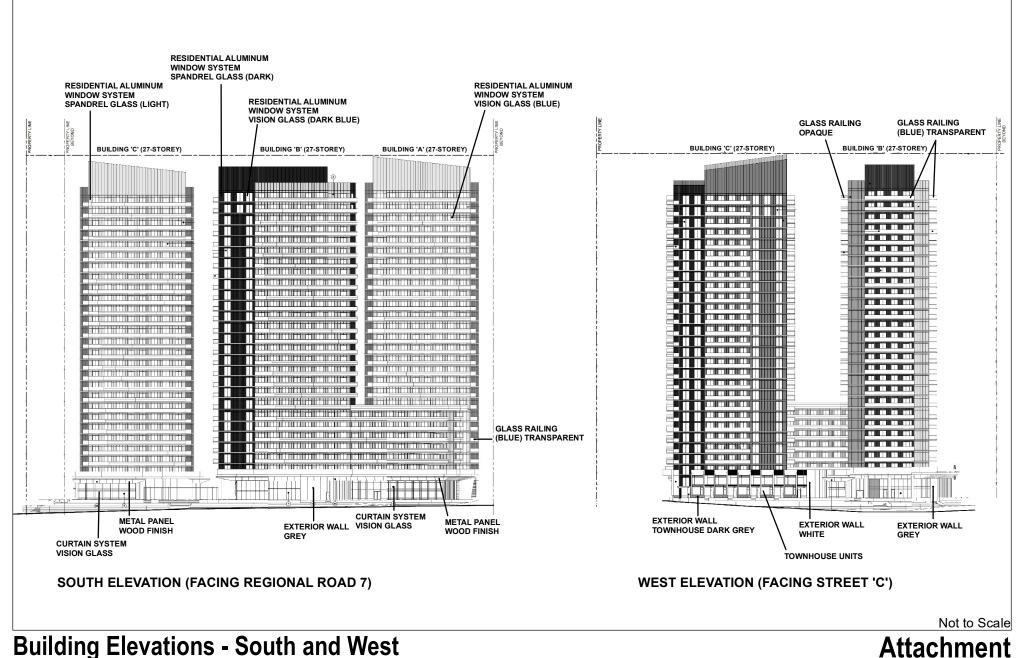
1834375 Ontario Inc. (Liberty Development Corporation) Document Path: N:\GIS_Archive\Attachments\DA\DA.19.016\DA.19.016_CW2_SitePlan.mxd



FILE: DA.19.016 RELATED FILES: Z.16.049, 19T-16V009 DATE: October 7, 2019



Document Path: N:\GIS_Archive\Attachments\DA\DA.19.016\DA.19.016_CW2_LandscapePlan.mxd



Building Elevations - South and West

LOCATION:

Part of Lot 6, Concession 3

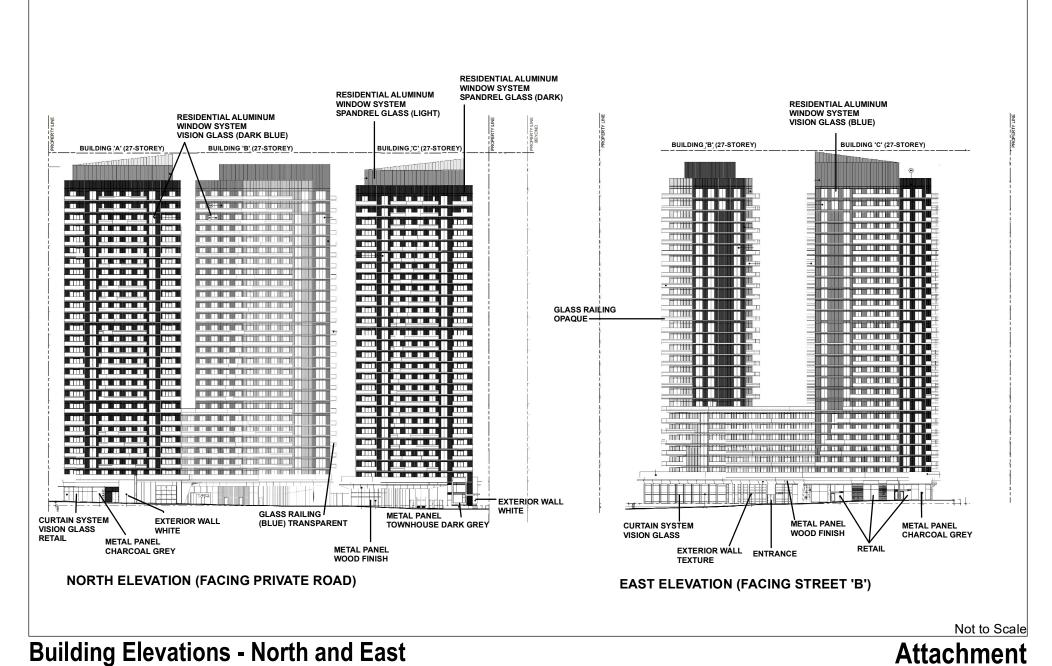
APPLICANT:

1834375 Ontario Inc. (Liberty Development Corporation) Document Path: N:\GIS Archive\Attachments\DA\DA.19.016\DA.19.016 CW2 ElevationsSW.mxd



FILE: DA.19.016 **RELATED FILES:** Z.16.049, 19T-16V009 DATE: October 7, 2019





Building Elevations - North and East

LOCATION:

Part of Lot 6, Concession 3

APPLICANT:

1834375 Ontario Inc. (Liberty Development Corporation)

Document Path: N:\GIS_Archive\Attachments\DA\DA.19.016\DA.19.016_CW2_ElevationsNE.mxd



FILE: DA.19.016 **RELATED FILES:** Z.16.049, 19T-16V009 DATE: October 7, 2019

