

∟ocation Map

LOCATION:

Part Lot 7, Concession 2

APPLICANT:

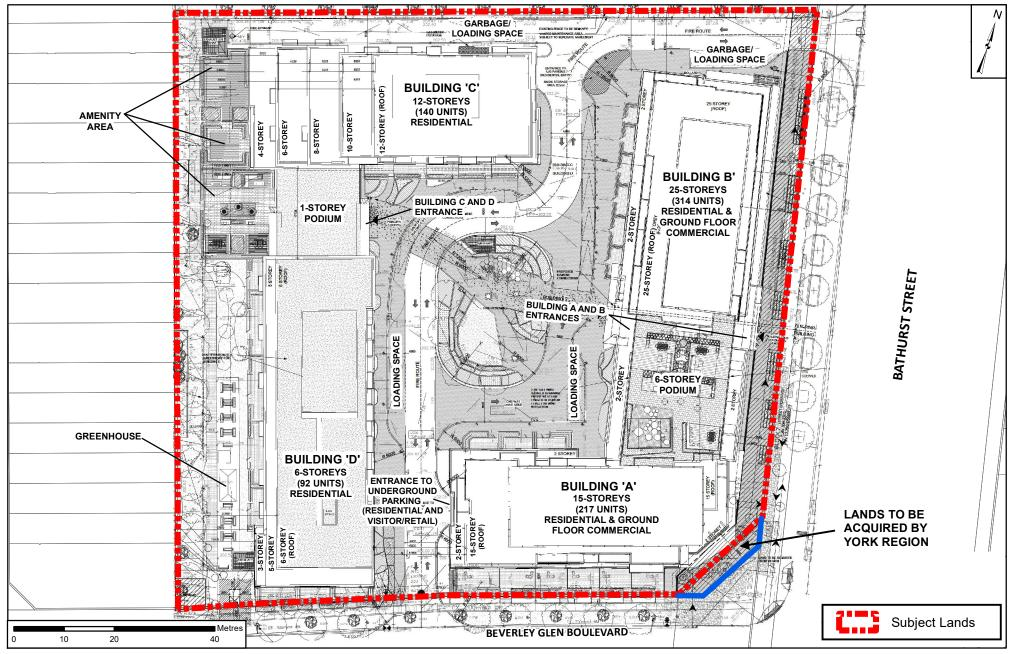
Baif Developments Limited Daniels Baif Thornhill Inc.



Attachment

FILES: DA.19.011 & Z.19.014

RELATED FILES:



Site Plan

LOCATION:

Part Lot 7, Concession 2

APPLICANT:

Baif Develoments Limited Daniels Baif Thornhill Inc.



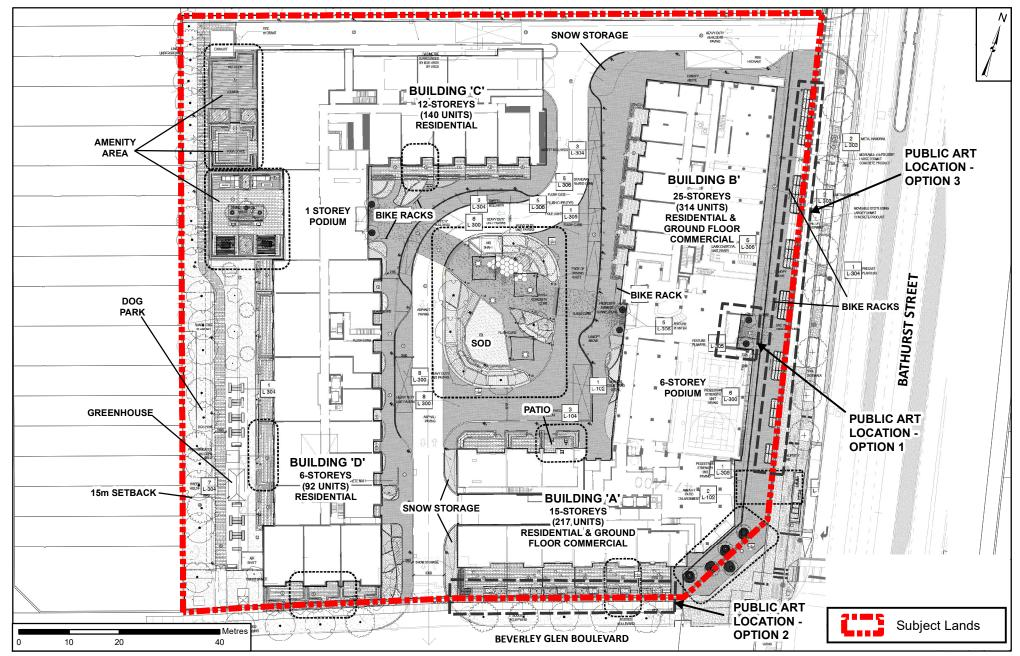
Attachment

FILES: DA.19.011 &

RELATED FILES: OP.12.019 & Z.12.047

DATE: October 7, 2019

Created on: 9/5/2019



Landscape Plan

LOCATION:

Part Lot 7, Concession 2

APPLICANT:

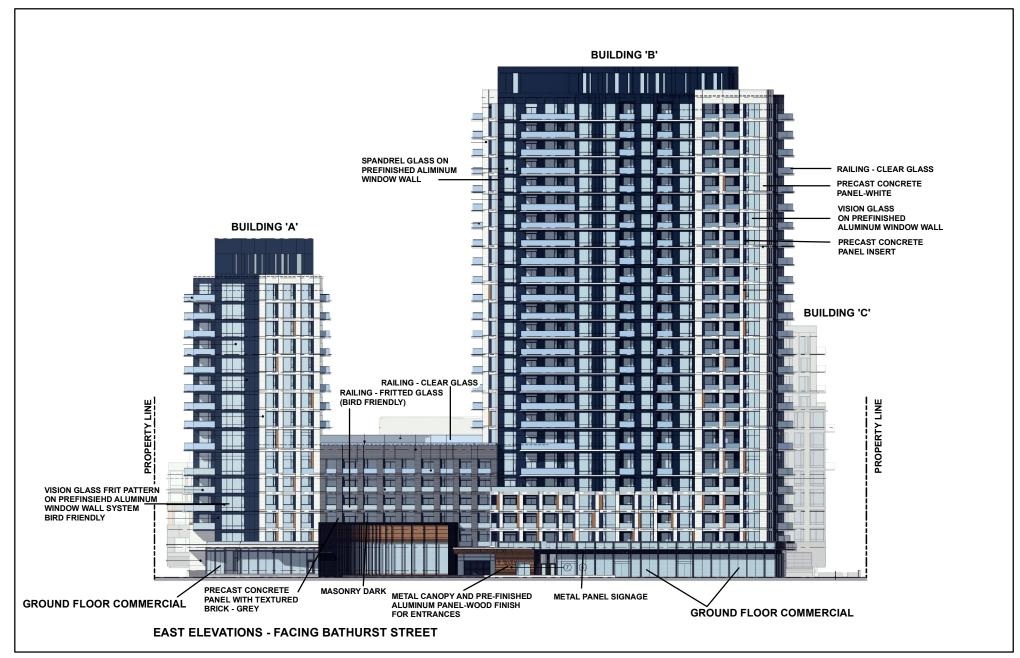
Baif Develoments Limited Daniels Baif Thornhill Inc.



Attachment

FILES: DA.19.011 &

RELATED FILES: OP.12.019 & Z.12.047



East Elevations

LOCATION:

Part Lot 7, Concession 2

APPLICANT:

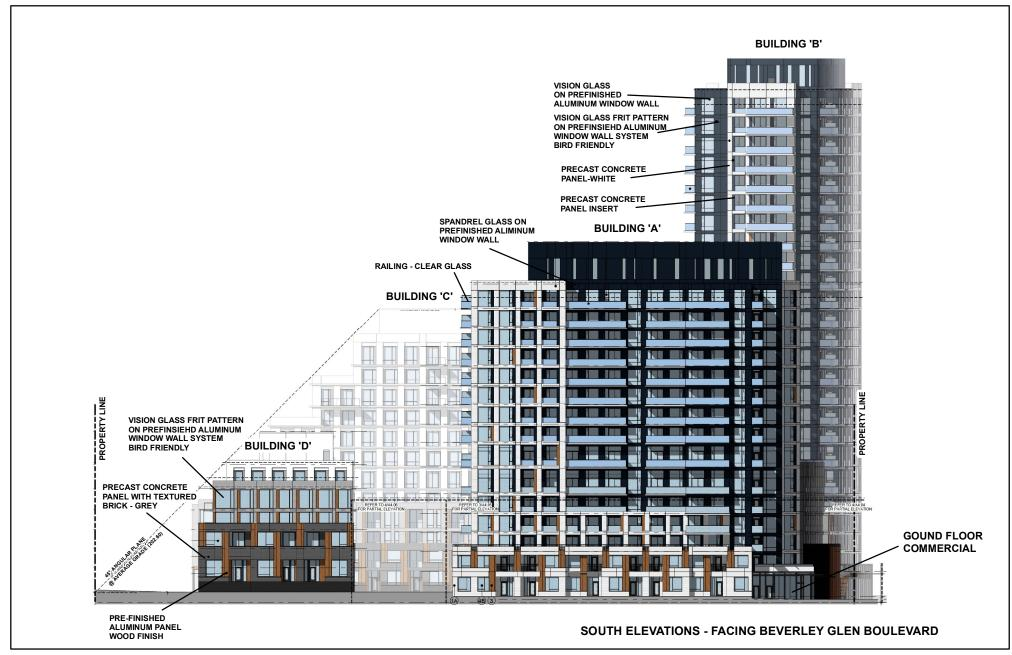
Baif Develoments Limited Daniels Baif Thornhill Inc.



Attachment

FILES: DA.19.011 & Z.19.014

RELATED FILES: OP.12.019 & Z.12.047



South Elevations

LOCATION:

Part Lot 7, Concession 2

APPLICANT:


Baif Develoments Limited Daniels Baif Thornhill Inc.



Attachment

FILES: DA.19.011 & Z.19.014

RELATED FILES: OP.12.019 & Z.12.047



North Elevations

LOCATION:

Part Lot 7, Concession 2

APPLICANT:


Baif Develoments Limited Daniels Baif Thornhill Inc.



Attachment

FILE: DA.19.011 & Z.19.014

RELATED FILES: OP.12.019 & Z.12.047



West Elevations

LOCATION:

Part Lot 7, Concession 2

APPLICANT:

Baif Develoments Limited Daniels Baif Thornhill Inc.



Attachment

FILES: DA.19.011 &

Z.19.014 **RELATED FILES:** OP.12.019 & Z.12.047