

Location Map

LOCATION: Part of Lot 30, Concession 2

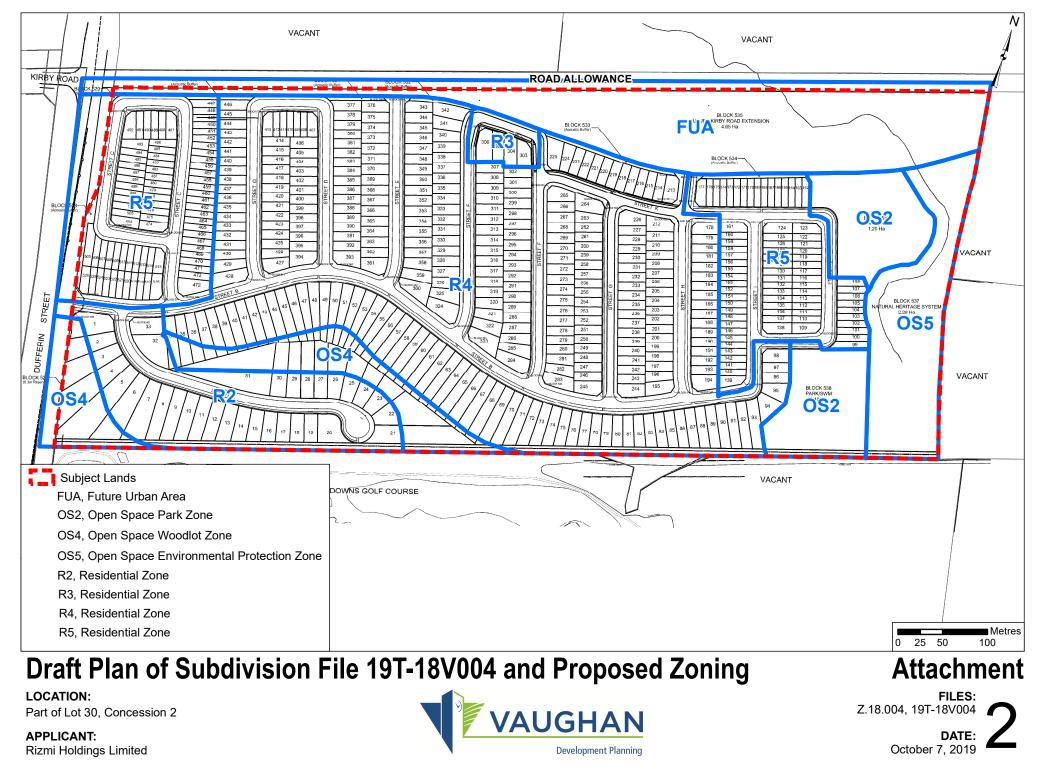
APPLICANT: Rizmi Holdings Limited

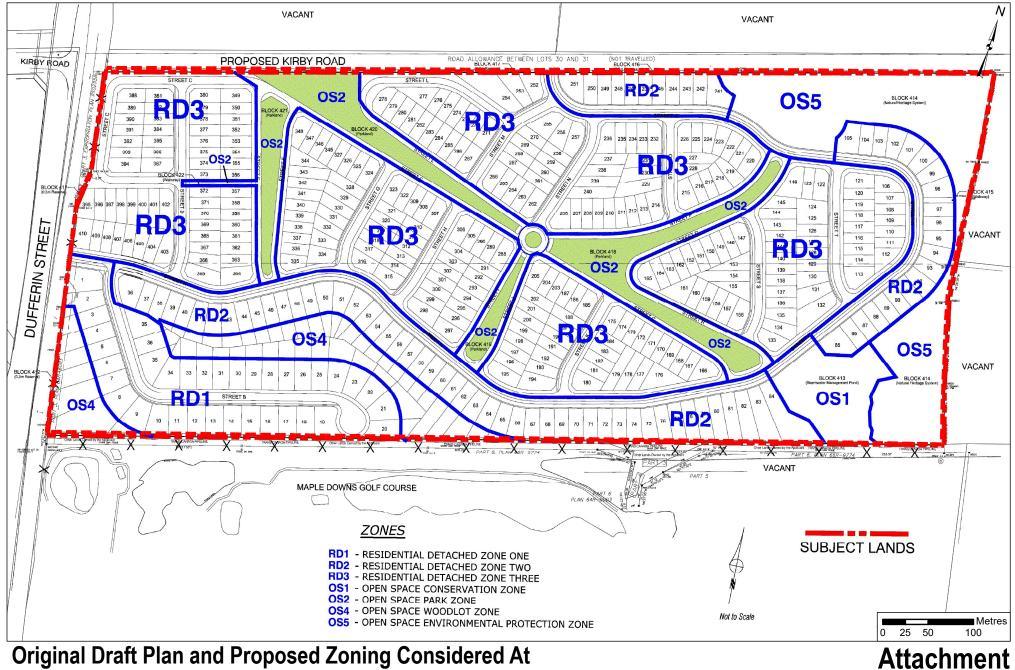


FILES: Z.18.004, 19T-18V004

> DATE: October 7, 2019

Attachment





Public Hearing June 5, 2018

LOCATION:

Part of Lot 30, Concession 2

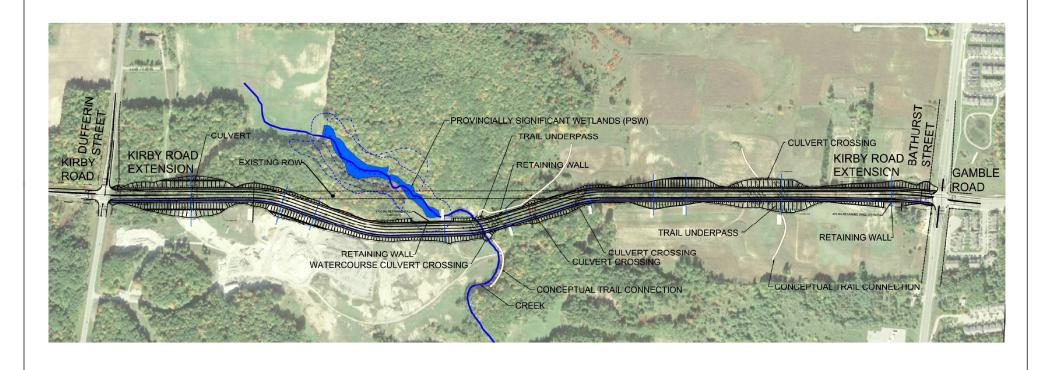
APPLICANT:

Rizmi Holdings Limited

Document Path: N:\GIS_Archive\Attachments\19T\19T-18V004\19T-18V004_PH_OriginalDraftPlan.mxd

FILES: Z.18.004, 19T-18V004 DATE: October 7, 2019

Created on: 9/17/2019



Environmental Assessment Study Kirby Road Extension (Dufferin to Bathurst Street)

LOCATION: Part of Lot 30, Concession 2

APPLICANT:

Rizmi Holdings Limited

Document Path: N:\GIS_Archive\Attachments\19T\19T-18V004\19T-18V004_PH_EnvironmentalAssessment.mxd



FILES: Z.18.004, 19T-18V004 DATE: October 7, 2019

Created on: 9/16/2019

Not to Scale **Attachment**