

Arborist Report + Tree Preservation Plan

Prepared for:
Mario Saggio
155 Maples Ave.
Vaughan ON L4L 8R9
647-409-3313
mariosaggio1@gmail.com

Site Address:

705 Nashville Rd.
Vaughan ON L4H 3N5
Same as above
Modified:
October 6, 2019

Prepared by: Mark Ellis

ISA Board Certified Master Arborist ON-1686BM www.cinereaurbanforestryservices.ca cinerea.ufs@gmail.com 905-715-5921 ©2019 Cinerea Urban Forestry Services

Table of Contents

Summary	3
Introduction & Assignment (Nature of Work)	4
Assignment Limitations	5
Methods	5
Observations	5
Tree Replacement Information	6
Pruning & Root Pruning Plan	8
Arborist Recommendations	8
Construction Notes	8
Conclusion	8
Appendix 1 – Tree Inventory	10
Appendix 2 – Tree Preservation Plan (Preview)	13
Appendix 3 – Photos (Trees Are Centred)	14
Appendix 4 - Hoarding Details	21
Appendix 5 - Tree Protection Sign	35
Appendix 6 - References	36
Appendix 7 - Arborist Qualifications	37

Summary

This arborist report is in regard to the demolition and construction of a new house and garage at 705 Nashville Rd. Vaughan ON. Trees were inventoried and assessed for health and preservation measures.

Introduction & Assignment (Nature of Work)

Cinerea Urban Forestry Services was commissioned by Mario Saggio to complete an Arborist Report and tree preservation plan. This was for the proposed demolition and construction of a new house and garage at 705 Nashvulle Rd. Vaughan ON.

The full minimum tree protection zone will be provided for all trees to be retained 20 cm dbh and greater therefore minimal injury if any will occur to preserved trees. Any potential injury to trees would be to roots found outside the minimum tree protection zones.

An inventory and general health assessment was performed for all trees located on and within 6 metres of the property line.

Assignment Limitations

Recommendations for tree preservation have been based upon the client supplied drawings.

This Arborist Report was compiled from field data collected from the ground. A basic visual assessment of the trees was performed. No level of ISA Tree Risk Assessment was performed. More data may be obtained regarding risk through a basic or advanced ISA Tree Risk Assessment. As trees change over time, this report noting conditions of health and structure of trees on site shall be void after a period of 1 year.

The opinions conveyed within this report are those of Mark Ellis, ISA BCMA ON-1686BM. Another arborist or forester may look at the same tree and have different opinions. Thus; opinions may be subjective.

Arborist recommendations have been supplied, however, due to varying ownership, recommendations may not be able to be carried out

Methods

- Tools used to assess the trees included a clinometer, metric measuring tape, metric measuring wheel, binoculars
- City trees of any diameter and all private trees measuring 15 cm or greater were recorded for the purposes of this report; only private trees measuring 20 cm or greater at the base are subject the City of Vaughan's private tree bylaw
- All diameters of trees were measured at a height of 1.4 metres for MTPZ purposes
- The MTPZ radius is measured from the outside edge of the tree base
- Photos were taken of each tree inventoried and are included

Observations

- Field work was completed by Mark Ellis on October 2, 2019.
- Weather at time of assessment was raining and 10°C
- Trees #4 and 9 on neighbouring property
- Tree # 17 shared with 695 Nashville Rd.

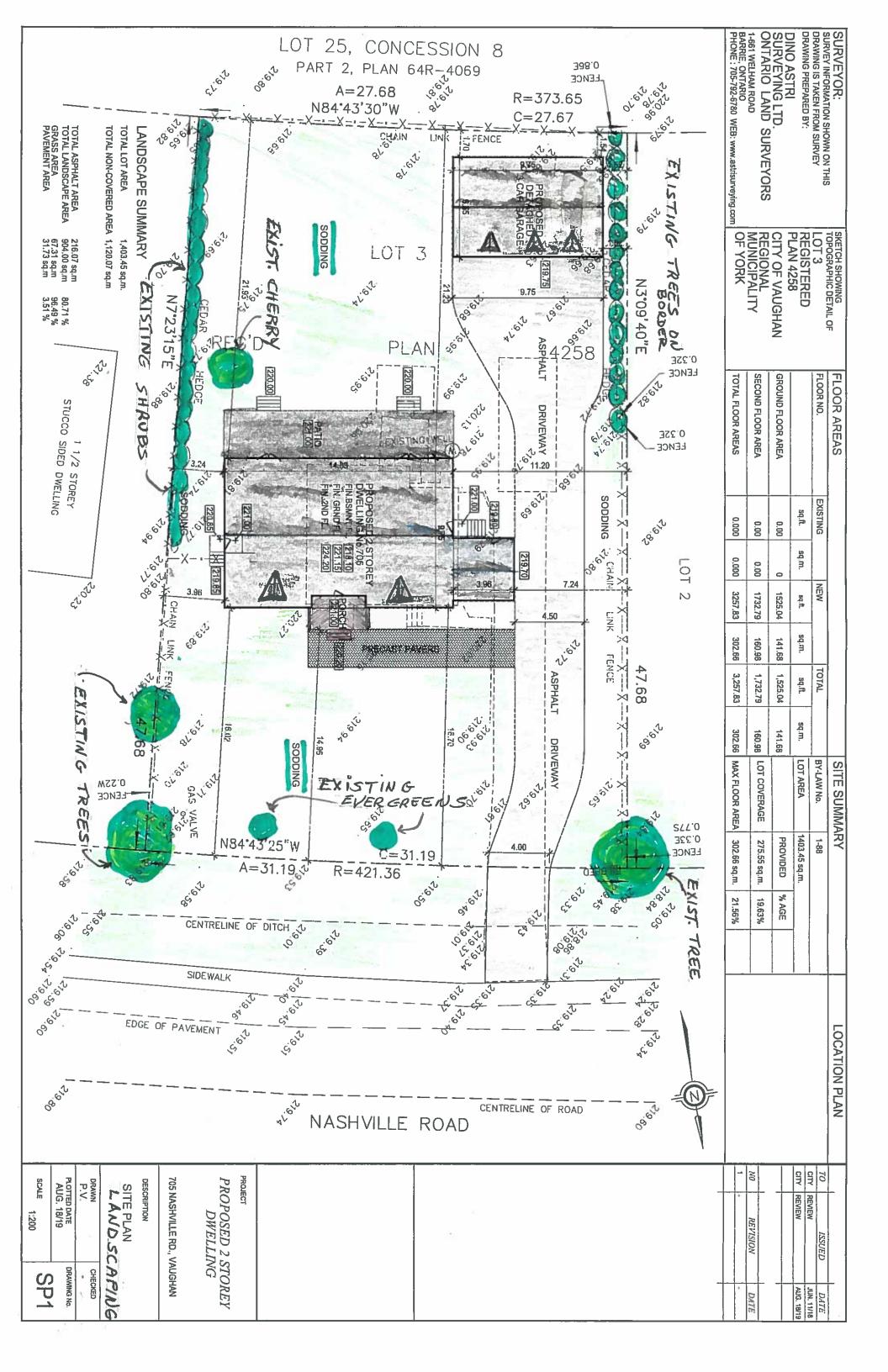
Tree Replacement Information

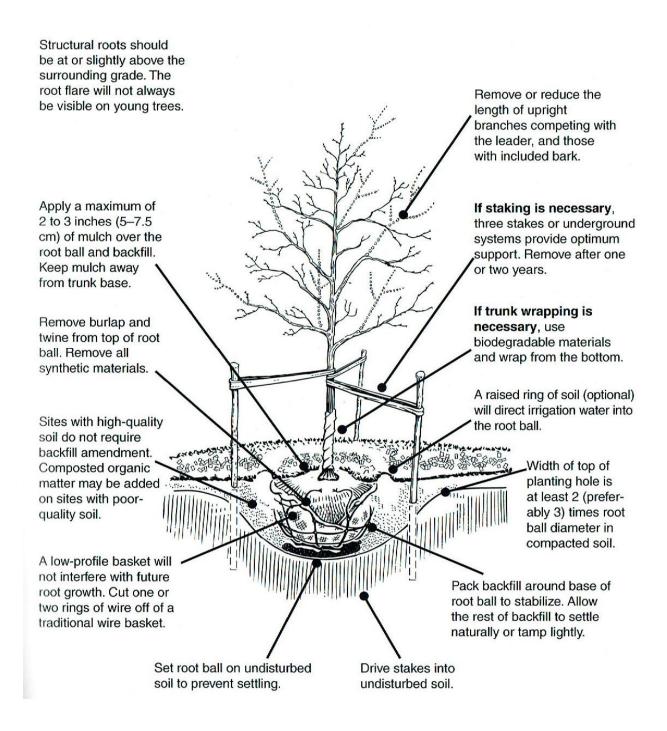
6 trees are required to be replanted at site due to the arborist recommendations of tree removal.

Coniferous (softwood) trees must meet a minimum height of 200 cm.

Deciduous (hardwood) trees must have a minimum caliper diameter of 50 mm

A replanting plan shall be prepared by Cinerea Urban Forestry Services upon finalization of amount of trees to be replanted at site.





Pruning & Root Pruning Plan

No above or below ground pruning is required to facilitate construction at 705 Nashville Rd.

Arborist Recommendations

- Install hoarding as per the City of Vaughan Urban Forestry specification and as per the Tree Preservation Plan
- Remove trees # 2, 4, 9, 16, 17
- Submit arborist report and tree preservation plan in person to City of Vaughan, Joint Operations Centre, 2800 Rutherford Rd. Vaughan ON L4K 2N9.

Construction Notes

No construction materials or debris are to be stored within the Minimum Tree Protection Zones of any tree as noted on the Tree Protection Plan. All hoarding is to remain in place for duration of the construction. Hoarding is to be removed once construction is completed.

Conclusion

The scope of construction is straightforward. All trees recommended for removal are in declining health and or structure/overall condition. It is a proactive measure to remove all of the noted trees independent of construction. With the removal of the noted trees, the MTPZs of any trees over 20 cm at the base will not be infringed upon. Due to this, no root pruning, hand digging or AirSpading will be required by an ISA Certified Arborist.

Six trees are required to be replanted at the property due to the proposed removal of the trees within this arborist report. Cinerea Urban Forestry Services shall prepare a replanting plan in conjunction with the client should they wish, to supplement this arborist report and tree preservation plan.

Tree # 4, at 715 Nashville Rd. is 100% dead and should be removed immediately.

Tree protection fencing is to be installed as per the tree protection plan. It is very important to construct tree protection fencing as per the specification and for it to be rigid. All too often tree protection fencing is just slapped together and does not meet the minimum specification.

Should all tree protection measures and tree protection plan be followed, no injury shall occur within the MTPZ of any retained trees on site. All documentation shall be submitted to the City of Vaughan, Joint Operations Centre, 2800 Rutherford Rd. Vaughan ON L4K 2N9.

Inventory	
- Tree J	
x 1	
ppendi	
\triangleleft	

Arborist Recommendation	Tree protection fencing	Remove tree	Consider removal Tree protection fencing	Remove tree	Existing chain link fence acting as tree protection fencing	Existing chain link fence acting as tree protection fencing
Comments	3 stems at 1.4 metres in height 35, 37, 48 cm		Very small crown compared to height and size of tree		Main trunk split and has fallen but still attached	Tag # 354
Location	4.3 metres south of centreline of ditch 0.4 metres west of east property line	8.8 metres south of centreline of ditch 0.5 metres east of west property line	20.5 metres south of centre line of ditch 0.5 metres east of west property line	32.7 metres south of centre line of ditch 2.3 metres west of east property line	0.3 metres south of south property line 8.9 metres east of west property line	On south property line 1.4 metres west of east property line
Searba	715 Nashville Rd.	705 Nashville Rd.	705 Nashville Rd.	715 Nashville Rd.	705 Nashville Rd.	715 Nashville Rd.
Replacement Trees redd		2		0		
Overall Condition	Fair- Poor	Poor	Fair- Poor	Dead	Poor	Fair
Structure	Poor	Poor	Poor	Dead	Poor	Fair
Health	Fair	Fair- Poor	Fair	Dead	Fair	Poob
Ownership	City	Private	Private	Private	Private	Private
Crown Spread (m)	6	3	ю	0	10	7
(m) Height	∞	6	22	19	12	18
City of Vaughan Minimum Tree	m	2.4	2.4	ю	В	1.8
m 4.1 ₪ 1.4 m	48	33	33	45	44	28
Diameter at Base	70	36	39	55	20	37
nijeJ	Acer negundo	Pinus sylvestris	Pinus strobus	Pinus resinosa	Acer negundo	Ulmus pumila
Соттоп Иате	Manitoba Maple	Scots Pine	Eastern White Pine	Red Pine	Manitoba Maple	Siberian Elm
Tree #	н	2	ю	4	5	9

Tree protection fencing	Existing chain link fence acting as tree protection fencing	Remove tree	Tree protection fencing	Tree protection fencing	Tree protection fencing	Tree protection fencing	
Tag # 355		Tag # 357	Tag # 357 Foliage on north side of tree only		Tag # 360		
On south property line 0.4 metress west of east property line	On south property line 1.2 metres east of west property line	2 metres south of south property line of 705 Nashville Rd. 5 metres east of west property line of 705 Nashville Rd.	1.4 metres south of south property line of 705 Nashville Rd. 10.2 metres east of west property line of 705 Nashville Rd.	2.3 metres south of south property line of 705 Nashville Rd. 16.4 metres east of west property line of 705 Nashville Rd.	2 metres south of south property line of 705 Nashville Rd. 17.3 metres east of west property line of 705 Nashville Rd.	2.1 metres south of south property line of 705 Nashville Rd. 18 metres east of west property line	
715 Nashville Rd.	705 Nashville Rd.	Lot 25, Concession 8 Lot 25, Concession 8 Lot 25, Concession 8		Lot 25, Concession 8	Lot 25, Concession 8	Lot 25, Concession 8	
		1					
Fair- Poor	Poor	Dead	Fair- Poor	Poor	Poor	Poor	
Poor	Poor	Dead	Poor	Poor	Poor	Poor	
Poob	Fair	Dead	Fair	Fair	Fair	Fair	
Private	Private	Private	Private	Private		Private	
6	6	0	3	4 7		3.5	
10	7	9	ω ω ω		^	7	
1.8	1.8	1.8	2.4 2.4		1.8		
27	21	118 118 24		24	25		
37	56	27	23	23 36 28		34	
Acer negundo	Acer negundo	Acer negundo	Acer negundo	Acer negundo Acer negundo		Acer negundo	
Manitoba Maple	Manitoba Maple	Manitoba Maple	Manitoba Maple	Manitoba Maple	Manitoba Maple	Manitoba Maple	
7	8	6	10	11	12	13	

≜©2019 Cinerea Urban Forestry Services

	Tree protection fencing	Tree protection fencing	Remove tree	Remove tree, tree becoming a nuisance detracting value from property	Tree protection fencing	Tree protection fencing	Tree protection fencing
	60° lean of stem Tag # 362		North side of main stem is dead		7 stems avg diameter at 1.4 m = 12 cm, largest diameter stem 18		
of 705 Nashville Rd.	2.5 metres south of south property line of 705 Nashville Rd. 19.7 metres east of west property line of 705 Nashville Rd.	1.6 metres south of south property line of 705 Nashville Rd. 4 metres west of east property line of 705 Nashville Rd.	5 metres south of south building line 3.3 metres west of east property line	13 metres south of centre line of ditch Shared on property lines	4.6 metres south of centreline of ditch 1 metre west of east property line	4.2 metres south of centreline of ditch 19.7 metres east of west property line	4.2 metres south of centreline of ditch 16 metres east of west property line
	Lot 25, Concession 8	Lot 25, Concession 8	705 Nashville Rd.	695/705 Nashville Rd.	705 Nashville Rd.	705 Nashville Rd.	705 Nashville Rd.
			H	2			
	Poor	Fair	Fair	Fair- Poor	Fair	Good	роо5
	Poor	Fair	Fair	Poor	Fair	Good	Good
	Fair	роо9	Fair	Good	Poog	Poob	Poob
	Private	Private	Private	Private	City	City	City
	8	9	4	8	8	1.5	2
	10	19	9	10	8	7	ъ
	m	2.4	1.8	2.4	1.8	1.2	1.2
	41	33	18	32	18	3	2
	52	42	22	34	20	9	5
	Acer negundo	Ulmus pumila	Prunus avium	Acer negundo	Thuja occidentalis	Picea pungens	Picea pungens
	Manitoba Maple	Siberian Elm	Sweet Cherry	Manitoba Maple	Eastern White- cedar	Colorado Blue Spruce	Colorado Blue Spruce
	14	15	16	17	18	19	20


≜©2019 Cinerea Urban Forestry Services

Appendix 2 – Tree Preservation Plan (Preview) – Print to 24"x36"

ATTACHED AS A SEPARATE DOCUMENT. MUST SUPPLEMENT THIS REPORT

Appendix 3 – Photos (Trees Are Centred)











































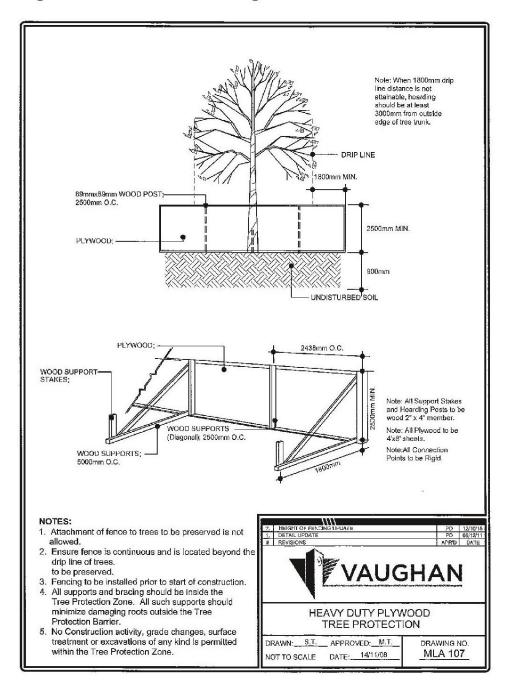






Appendix 4 - Hoarding (Temporary Tree Protection Fencing) Details

Figure 1 - Standard Hoarding Detail



Appendix 5 - Tree Protection Sign

A sign resembling the sign below shall be mounted on in a conspicuous area on all sides of the Tree Protection Fencing. This is a sample only.



Tree Protection Zone (TPZ)

All construction related activities including grade alteration, excavation, soil compaction, any materials or equipment storage, disposal of liquid and vehicular traffic are NOT permitted within this TPZ.

This tree protection barrier must remain in good condition and must not be removed or altered without authorization of City of Toronto, Urban Forestry.

Concerns or inquiries regarding this TPZ can be directed to: 311 or 311@toronto.ca

Appendix 6 - References

- 1. A silvicultural guide to managing southern Ontario forests. (2000). [Toronto]: [Ministry of Natural Resources].
- 2. Anderson, H. and Corlett, A. (2004). *Ontario tree marking guide*. [Toronto]: Ministry of Natural Resources.
- 3. Dunster, J., Smiley, E., Matheny, N. and Lilly, S. (n.d.). *Tree risk assessment manual*.
- 4. Fite, K. and Smiley, E. (2008). *Best management practices Managing trees during construction*. Champaign, IL: International Society of Arboriculture.
- 5. Gilman, E. (2002). *Best management practices Tree Pruning*. Champaign, IL: International Society of Arboriculture.
- 6. Matheny, N. and Clark, J. (2008). *Municipal specialist certification study guide*. Champaign, IL: International Society of Arboriculture.
- 7. Lily, Sharon. *Glossary Of Arboricultural Terms*. 1st ed. Champaign: International Society of Arboriculture, 2015. Print.
- 8. Vaughan.ca. (2018). *Tree Bylaws and Policies*. [online] Available at: https://www.vaughan.ca/services/residential/parks_forestry_operations/forestry_services/tree bylaws/Pages/default.aspx [Accessed 1 Oct. 2019].

Appendix 7 - Arborist Qualifications



Mark Ellis is the owner/operator at Cinerea Urban Forestry Services. He has previously held positions as Senior Consulting Arborist with Davey Resource Group, Arborist Foreman with Regional Municipality of Wood Buffalo and Forest Health Care with the City of Toronto. He is one of only five persons in Canada that hold both the ISA Board Certified Master Arborist & ISA Certified Arborist Municipal Specialist certifications. Mark has over 10 years of experience working for not-for-profit corporations, private

companies, and municipalities in arboriculture, forestry and urban forestry. His experience includes planning the urban forest, tree climbing and removal, integrated pest management, surveying for destructive forest pests, and GIS based mapping to name a few. More recently, he has been involved in developing an Urban Forest Master Plan for the Regional Municipality of Wood Buffalo, post-failure investigations, and providing expert witness testimony in court cases.

Education

Sir Sandford Fleming – Forest Technician Diploma

Industry Related Certifications

- ISA Board Certified Master Arborist Municipal Specialist # ON-1686BM (2016-2022)
- ISA Tree Risk Assessment Qualification (TRAQ) (2013-2023)
- MOECC Butternut Health Assessor #532
- Ontario Certified Seed Collector #383
- Ontario MOE Pesticide License #046418 (Forestry, Industrial Vegetation, & Landscape Exterminator)
- OFSWA Chainsaw Operator Certification
- Arboriculture Canada Technical Tree Falling & Cutting
- Certified Ontario Tree Marking Course
- SP-102 Forest Industry Wildland Firefighting

Member

- International Society of Arboriculture Member #221000
- International Society of Arboriculture Ontario Chapter Member #221000

