

LOCATION: 10130, 10144, 10160 Weston Road Part of Lot 21, Concession 6

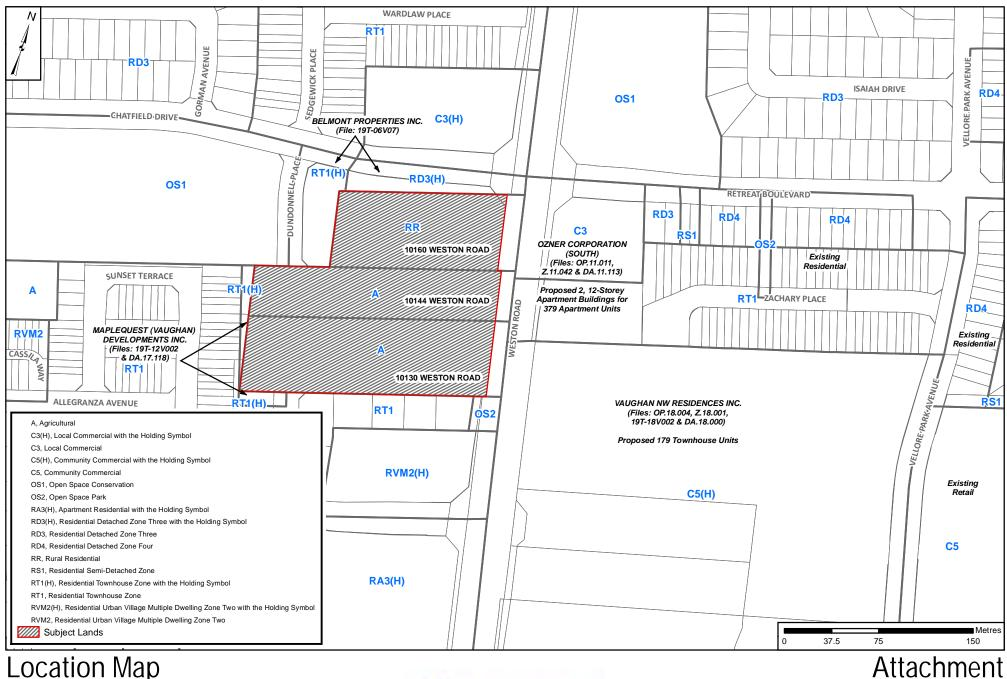
Document Path: N:\GIS_Archive\Attachments\Z\Z.16.018_19T-16V003\Z.16.018_19T-16V003_1_ContextLocationMap.mxd

APPLICANT:



FILES: Z.16.018, 19T-16V003 DATE: September 17, 2018





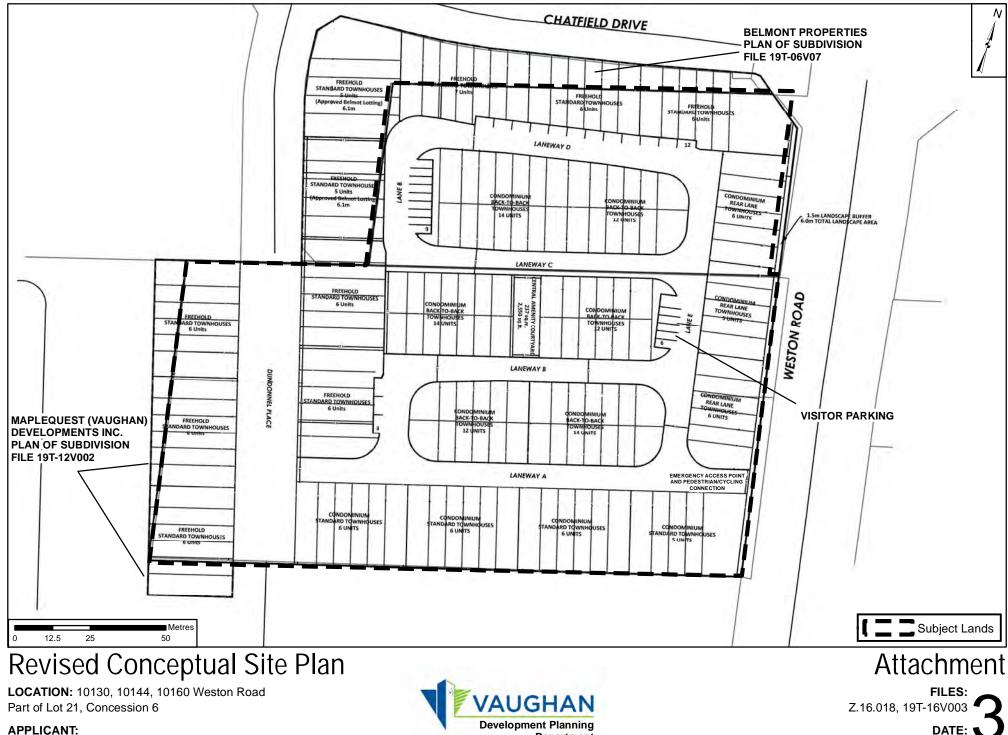
Location Map

LOCATION: 10130, 10144, 10160 Weston Road Part of Lot 21, Concession 6

APPLICANT: Celvin Estates Inc.



FILES: Z.16.018, 19T-16V003 DATE: September 17, 2018

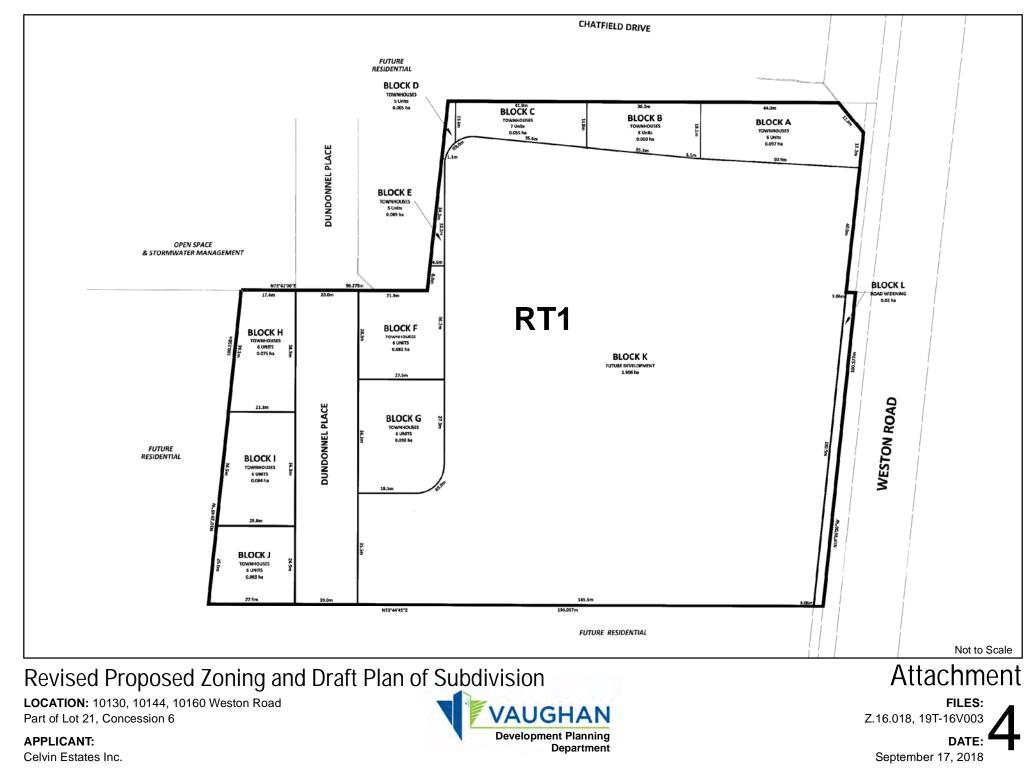


APPLICANT:

Celvin Estates Inc.

September 17, 2018





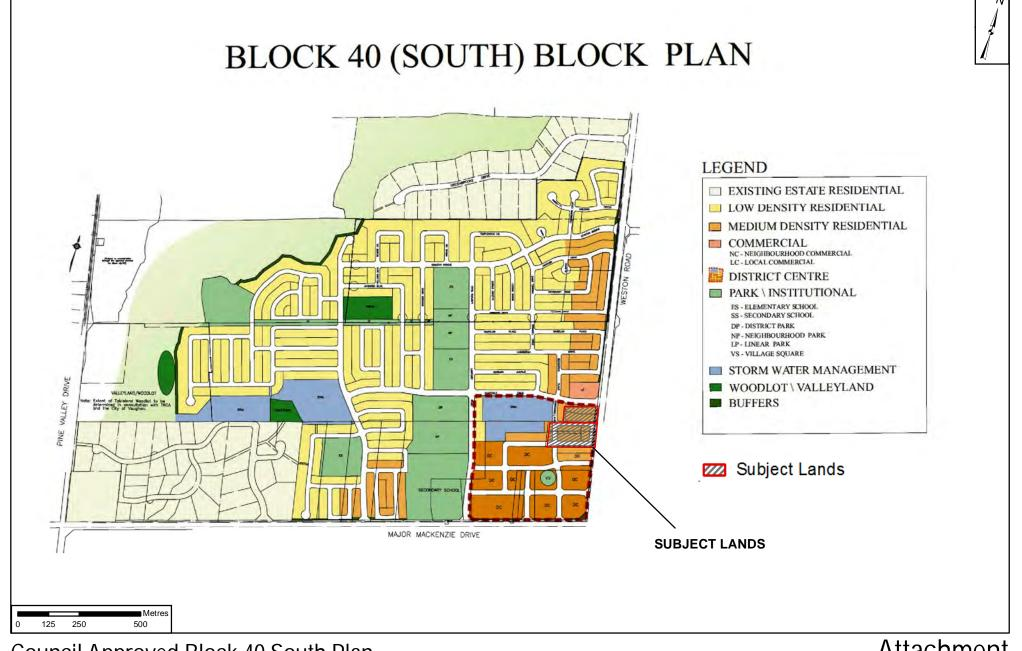


APPLICANT: Celvin Estates Inc.

Document Path: N:\GIS_Archive\Attachments\Z\Z.16.018_19T-16V003\Z.16.018_19T-16V003_5_Elevations.mxd



DATE: September 17, 2018



Council Approved Block 40 South Plan

LOCATION: 10130, 10144, 10160 Weston Road Part of Lot 21, Concession 6

APPLICANT:

Celvin Estates Inc.





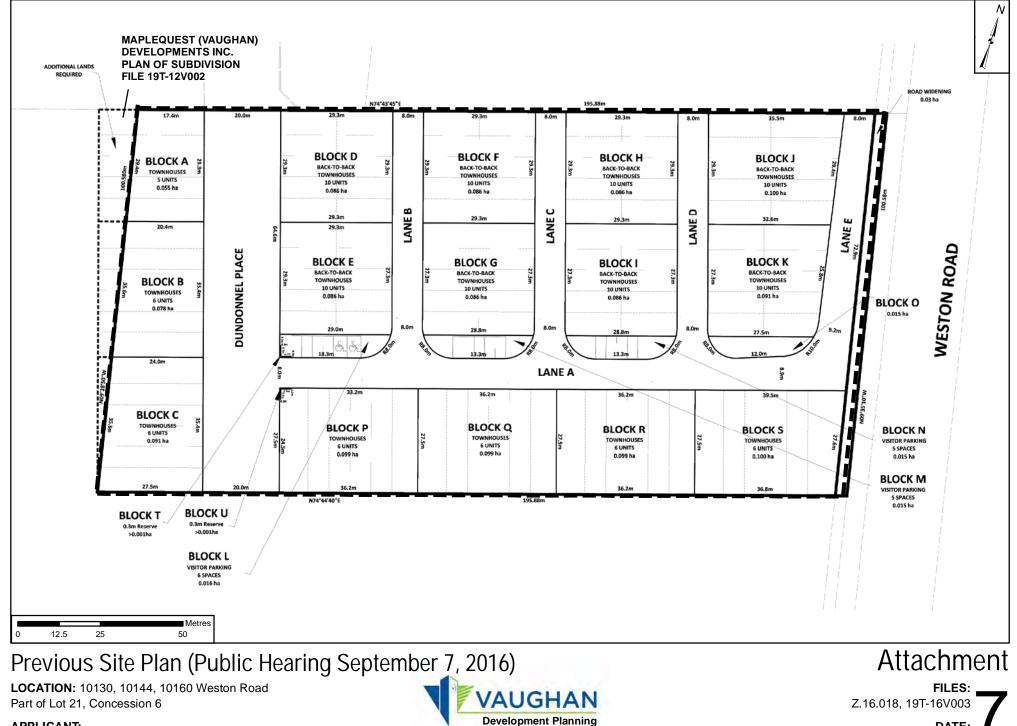
Attachment

Z.16.018, 19T-16V003

September 17, 2018

FILES:

DATE:



Department

APPLICANT:

Celvin Estates Inc.

DATE:

September 17, 2018