

Context Location Map

LOCATION:

89 + 99 Nashville Road & 10515 Regional Road 27 Part of Lot 24, Concession 8

APPLICANT:

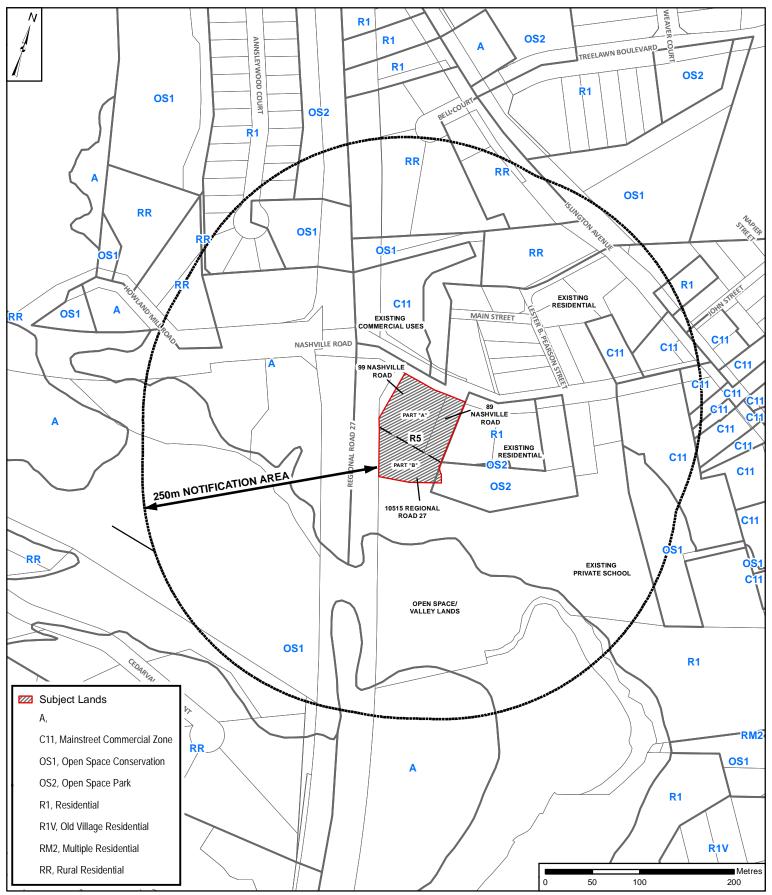
Highview Building Corp Inc.



Attachment

FILES:
OP.16.009, Z.16.036, 19T-18V006
RELATED FILE:
DA 18 028

DA.18.028 **DATE**:



ocation Map / Notification Area

89 + 99 Nashville Road & 10515 Regional Road 27 Part of Lot 24, Concession 8

APPLICANT:

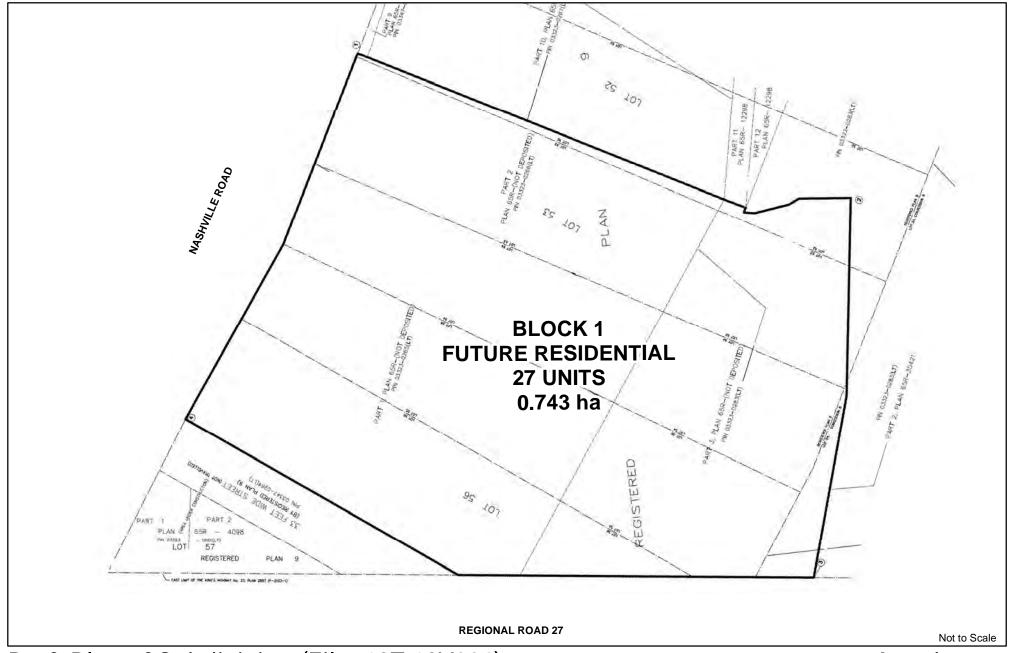
Highview Building Corp Inc.



Attachment

OP.16.009, Z.16.036, 19T-18V006

RELATED FILE: DA.18.028 DATE:



Draft Plan of Subdivision (File: 19T-18V006)

LOCATION:

89 + 99 Nashville Road & 10515 Regional Road 27 Part of Lot 24, Concession 8

APPLICANT:

Highview Building Corp Inc.

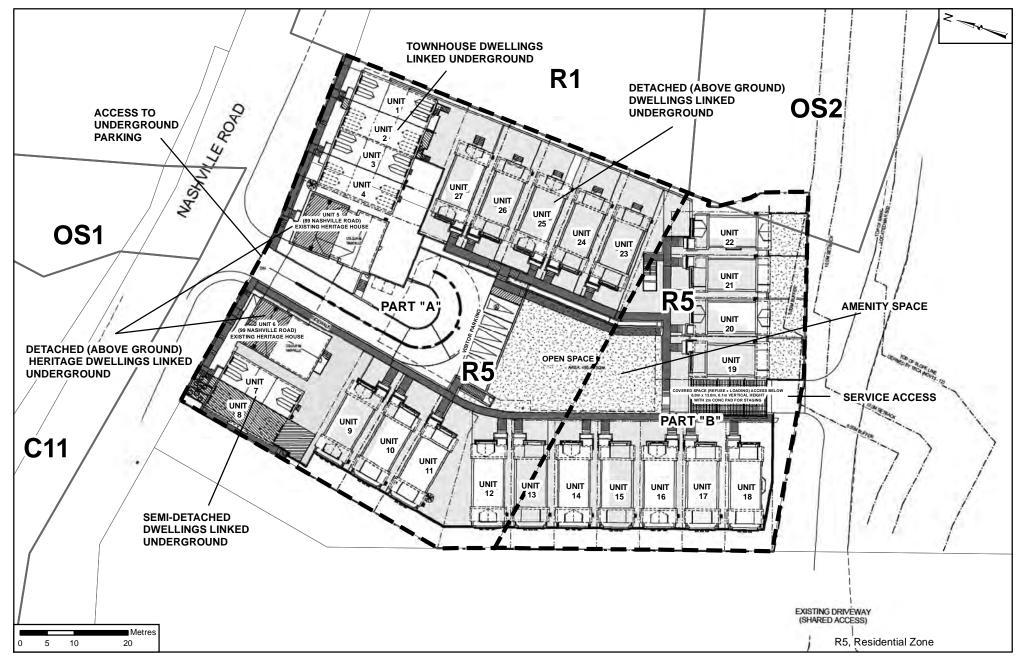


Attachment

OP.16.009, Z.16.036, 19T-18V006

DA.18.028
DATE:

September 17, 2018



Proposed Zoning and Site Plan

89 + 99 Nashville Road & 10515 Regional Road 27 Part of Lot 24, Concession 8

APPLICANT:

Highview Building Corp Inc.



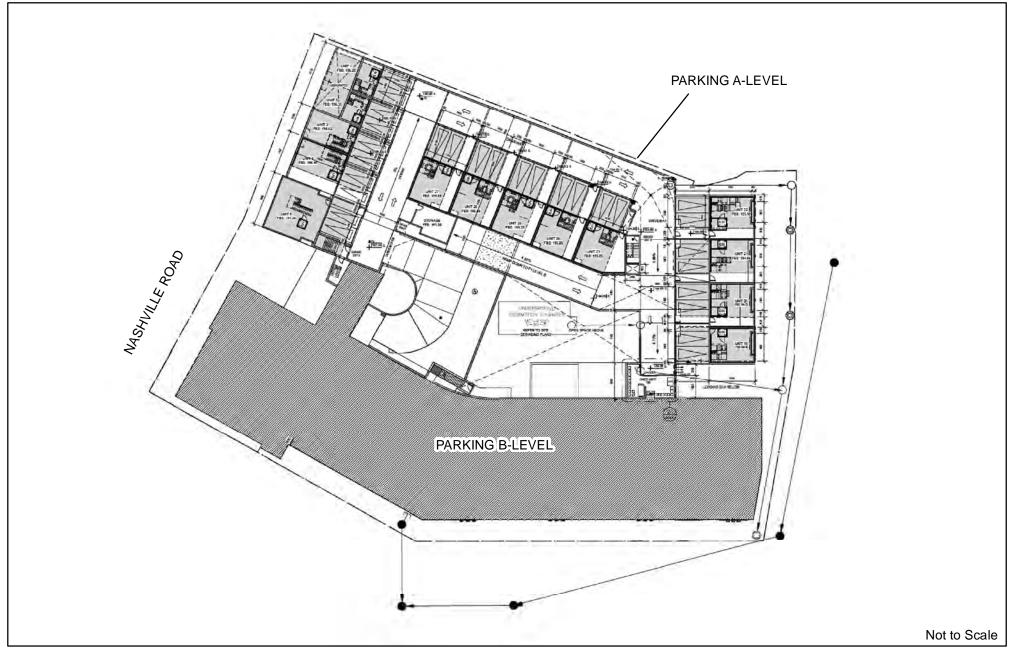
Attachment

OP.16.009, Z.16.036, 19T-18V006

DA.18.028

September 17, 2018

tember 17, 2018 Printed on: 8/1/2018



Underground Parking (A-Level)

89 + 99 Nashville Road & 10515 Regional Road 27 Part of Lot 24, Concession 8

APPLICANT:

Highview Building Corp Inc.

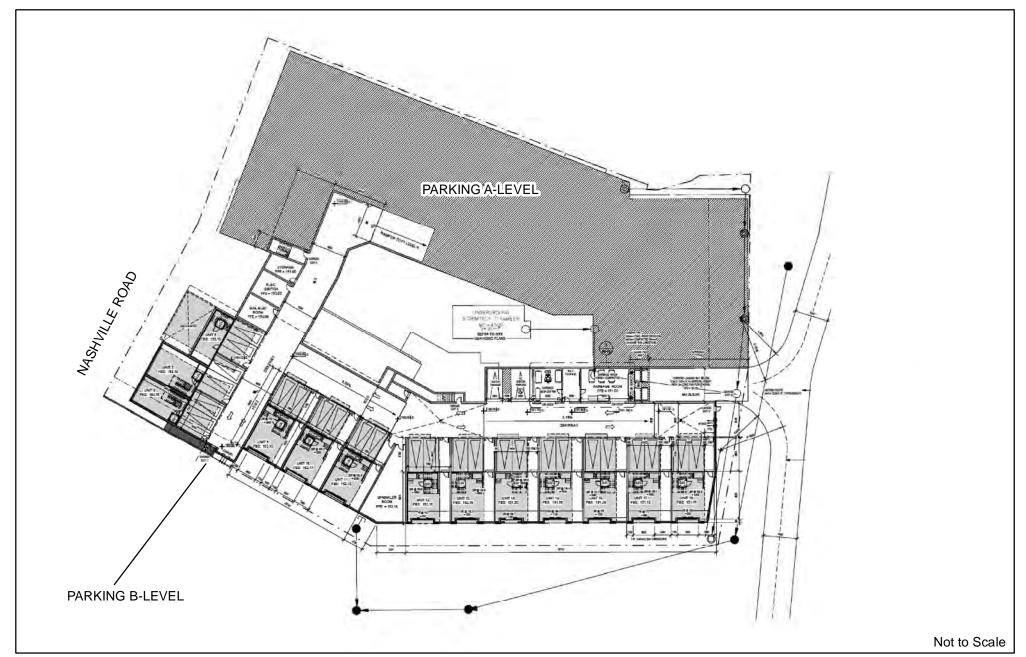


FILES:

OP.16.009, Z.16.036, 19T-18V006

RELATED FILE:
DA.18.028
DATE:

September 17, 2018



Underground Parking (B-Level)

89 + 99 Nashville Road & 10515 Regional Road 27 Part of Lot 24, Concession 8

APPLICANT:

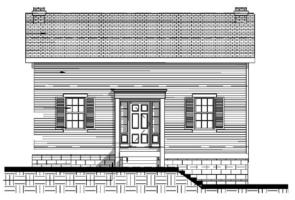
Highview Building Corp Inc.



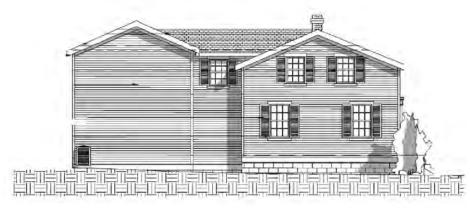
FILES: OP.16.009, Z.16.036, 19T-18V006 RELATED FILE:

DA.18.028 **DATE**:

September 17, 2018



NORTH ELEVATION (FACING NASHVILLE ROAD)



EAST ELEVATION



WEST ELEVATION



SOUTH ELEVATION

Not to Scale

Elevation Plan (89 Nashville Road)

89 + 99 Nashville Road & 10515 Regional Road 27 Part of Lot 24, Concession 8

APPLICANT:

Highview Building Corp Inc.



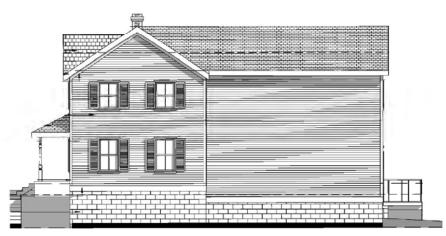
FILES: OP.16.009, Z.16.036, 19T-18V006

RELATED FILE: DA.18.028 DATE:

September 17, 2018



NORTH ELEVATION (FACING NASHVILLE ROAD)



WEST ELEVATION



EAST ELEVATION



SOUTH ELEVATION

Not to Scale

Elevation Plan (99 Nashville Road)

89 + 99 Nashville Road & 10515 Regional Road 27 Part of Lot 24, Concession 8

APPLICANT:

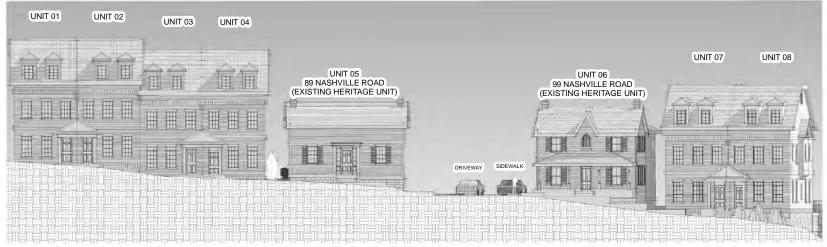
Highview Building Corp Inc.



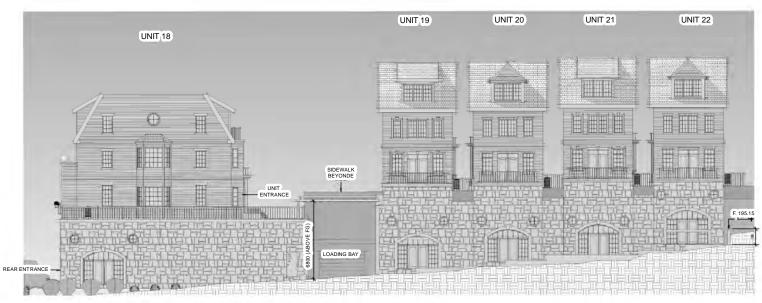
FILES: OP.16.009, Z.16.036, 19T-18V006

RELATED FILE: DA.18.028 DATE:

September 17, 2018



NORTH SITE ELEVATION - NASHVILLE ROAD



SOUTH SITE ELEVATION

Not to Scale

Elevation Plan (North & South)

89 + 99 Nashville Road & 10515 Regional Road 27 Part of Lot 24, Concession 8

APPLICANT:

Highview Building Corp Inc.



Attachment

OP.16.009, Z.16.036, 19T-18V006

DA.18.028 DATE:



WEST SITE ELEVATION A (FACING REGIONAL ROAD 27)



WEST SITE ELEVATION B (FACING REGIONAL ROAD 27)

Not to Scale

Elevation Plan (West)

89 + 99 Nashville Road & 10515 Regional Road 27 Part of Lot 24, Concession 8

APPLICANT:

Highview Building Corp Inc.



Attachment

OP.16.009, Z.16.036, 19T-18V006

RELATED FILE: DA.18.028 DATE:



EAST SITE ELEVATION B

Not to Scale

Elevation Plan (East)

89 + 99 Nashville Road & 10515 Regional Road 27 Part of Lot 24, Concession 8

APPLICANT:

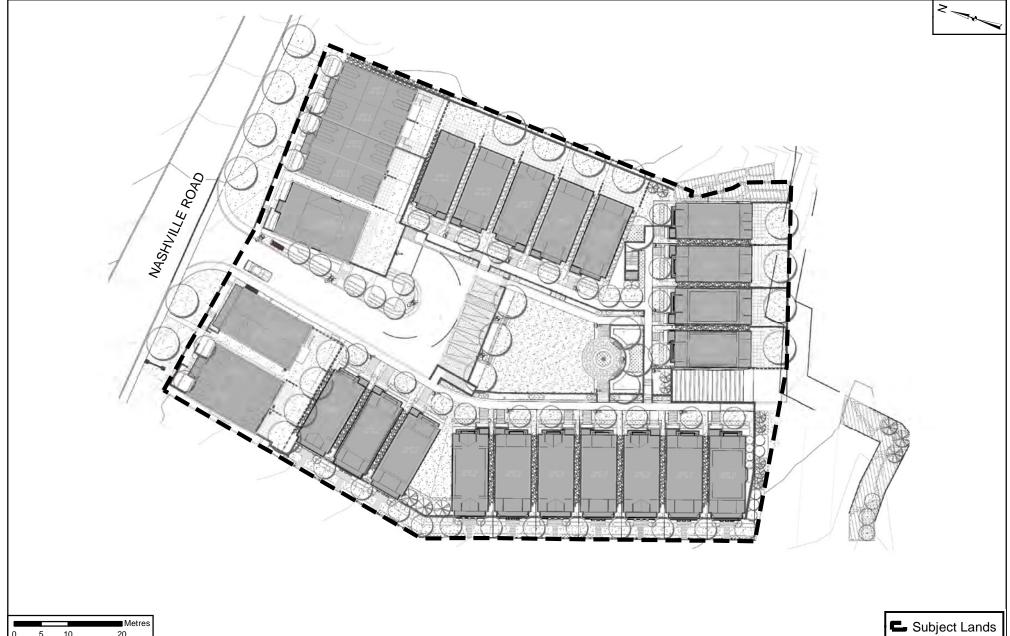
Highview Building Corp Inc.



Attachment

OP.16.009, Z.16.036, 19T-18V006

RELATED FILE: DA.18.028 DATE:



Landscape Plan

89 + 99 Nashville Road & 10515 Regional Road 27 Part of Lot 24, Concession 8

APPLICANT:

Highview Building Corp Inc.



Subject Lands

Attachment

FILES:
OP.16.009, Z.16.036, 19T-18V006
RELATED FILE:
DA.18.028
DATE:



Original Site Plan

89 + 99 Nashville Road & 10515 Regional Road 27 Part of Lot 24, Concession 8

APPLICANT:

Highview Building Corp Inc.



Attachment

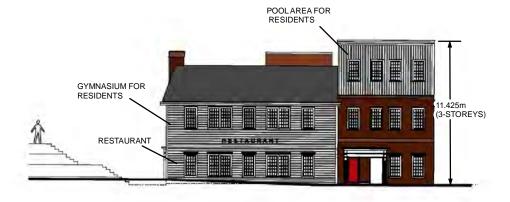
OP.16.009, Z.16.036, 19T-18V006 RELATED FILE:

DA.18.028 DATE:

FILES:

DATE:





FRONT (NORTH) ELEVATION (FACING NASHVILLE ROAD)

WEST ELEVATION





SOUTH ELEVATION

EAST ELEVATION

Not to Scale

Original Elevation Plan (Building A - 2 Storey Building)

LOCATION:

89 + 99 Nashville Road & 10515 Regional Road 27 Part of Lot 24, Concession 8

APPLICANT:

Highview Building Corp Inc.



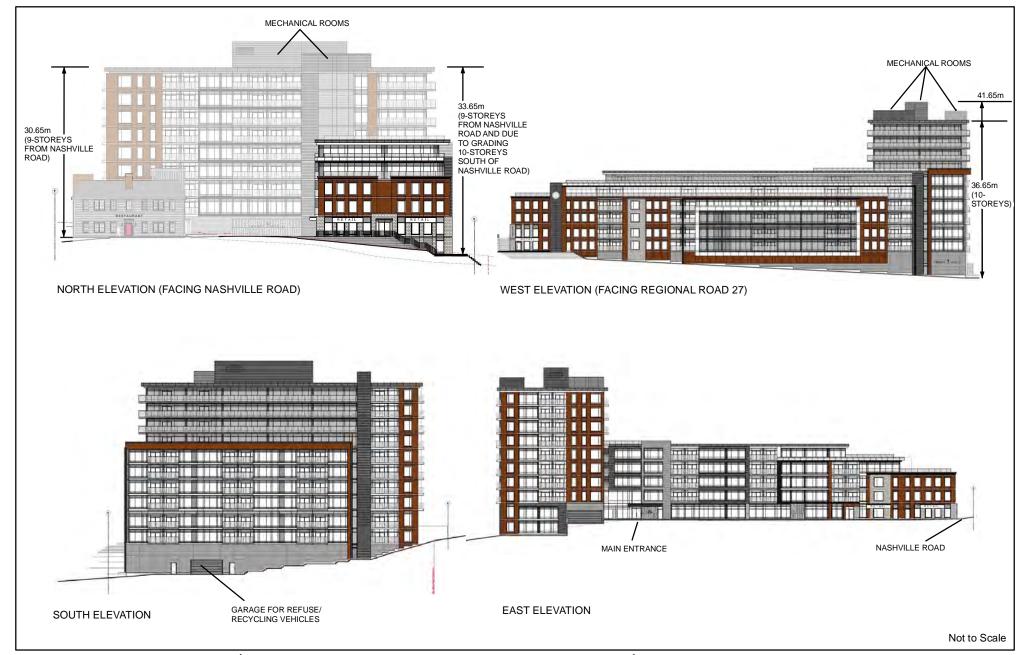
Attachment

OP.16.009, Z.16.036, 19T-18V006

RELATED FILE: DA.18.028

DA.18.028 **DATE:**

FILES:



Original Elevation Plan (Building B - 10 Storey Mixed-Use Building)

LOCATION:

89 + 99 Nashville Road & 10515 Regional Road 27 Part of Lot 24, Concession 8

APPLICANT:

Highview Building Corp Inc.



Attachment

OP.16.009, Z.16.036, 19T-18V006

DA.18.028

FILES:

DATE: