C 2

Communication

CW(WS) - March 5, 2025

Item No. 2

# Public Facing Construction Map Map Viewer

March 2025



## Nice to meet you



Sylvia Cardenas

Spatial Data & Technology Specialist
Program Management Office



Helen Gao
GIS Technician
Program Management Office




## Agenda



- 1. Overview of Project
- 2. Current State vs Desired State
- 3. Eclipse Connection to Map
- 4. Municipal Scan
- 5. Present Public Facing Capital Projects Map
- 6. Next Steps





## **Project Objective**

Create a public facing map to display all active and upcoming construction projects and programs.

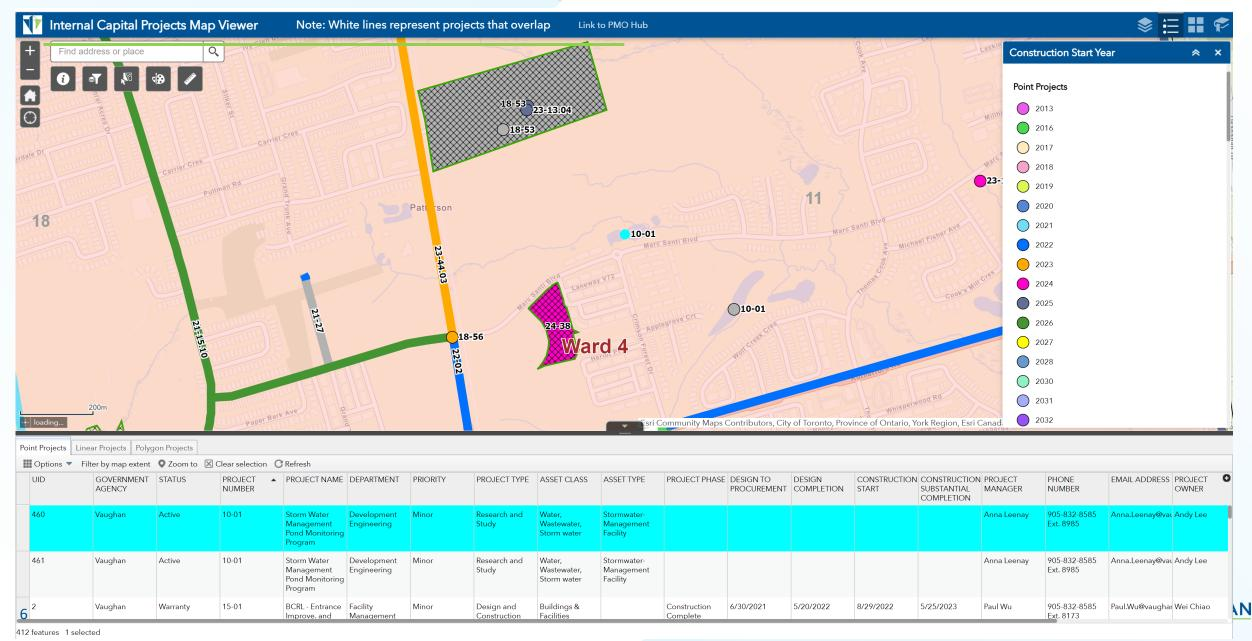


## **Current State**

- Lack of Map-Based Information: Residents are not able to view city projects and construction schedules on a map to identify those affecting their neighborhoods.
- External Stakeholder Coordination: External stakeholders are not able to view City of Vaughan updates on ongoing capital projects, i.e., Rogers and Bell Canada.



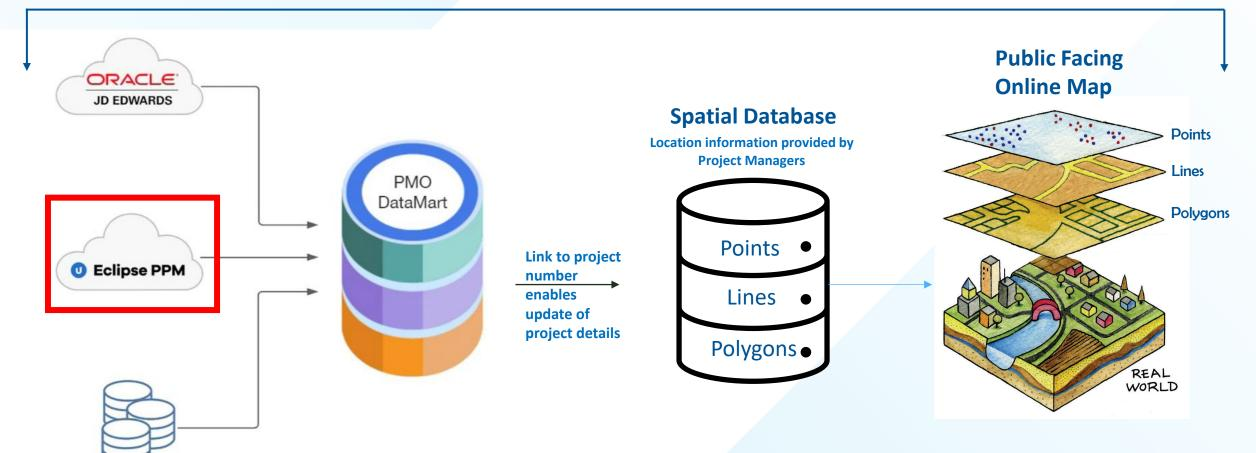
## **Internal Capital Projects Map Viewer**



## **Desired Future State**

Other Sources (Cross reference files)

#### **Updated Daily**





## Accurate Data, Reliable Maps: The Importance of Regular Updates



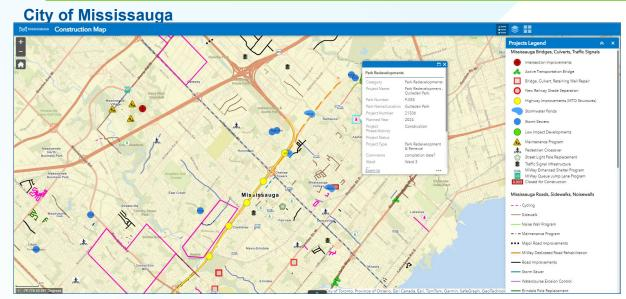


# Municipal Scan of Construction Project Maps

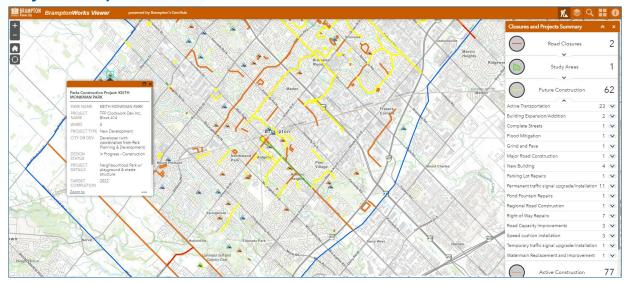
- City of Mississauga
- City of Brampton
- Town of Aurora
- City of Toronto



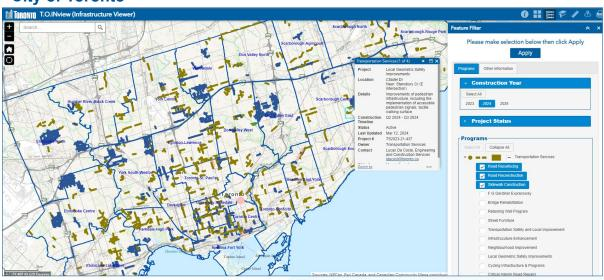
## Municipal Scan



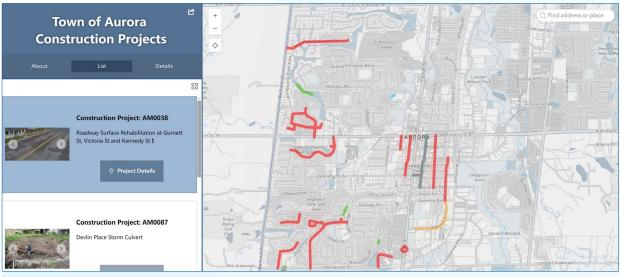
#### **City of Brampton**



#### **City of Toronto**

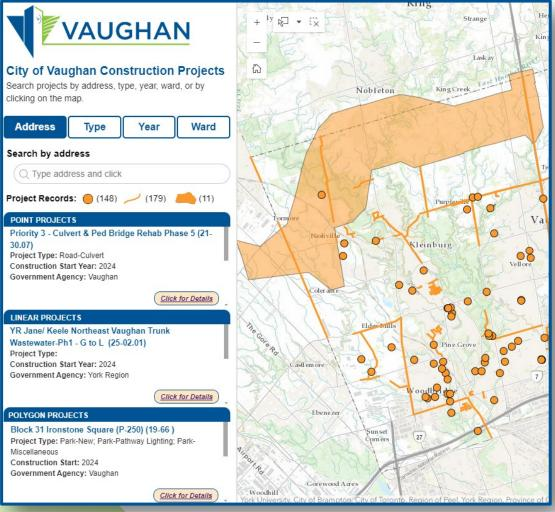


#### **Town of Aurora**

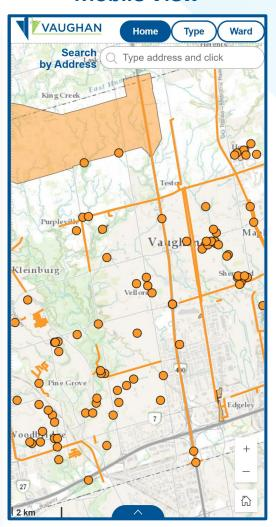


## **Proposed Public Facing Construction Map**

#### **Desktop View**



#### **Mobile View**



#### **Expected Functionality**

- Search location by address
- Pop-up window provides project details, including expected start and end dates and project manager information
- View projects by asset type& construction start year

## Enhanced Design

#### With one click of a tab:

- Isolate projects by ward, with links to councillor websites
- Filter maps by asset type
- View projects by construction year



### Filters Applied to Public Facing Map:

Status

**Active** 

#### **Construction Start Year**

2025

2026

- Includes all active projects in 2025 & projects approved for 2026
- Exclude records with missing Construction Start and Substantial Completion dates

#### **Project Type**

Construction

**Design and Construction** 

#### **Government Agency**

Metrolinx

MTO

**Peel Region** 

Vaughan

**York Region** 

#### **Department**

**Development Engineering** 

**Facilities Delivery** 

**Infrastructure Delivery** 

**IPCAM** 

**Parks Delivery** 





## **Next Steps**

Next Steps		
	March	April
Finalize Technical Infrastructure		
Testing		
Launch External Communications		
Launch Map		

#### OCIO

Communications, Marketing & Engagement PMO & OCIO



## Thank you!

