### THE CITY OF VAUGHAN

# BY-LAW

#### **BY-LAW NUMBER 025-2025**

A By-law to amend City of Vaughan By-law 001-2021, as amended.

**WHEREAS** the matters herein set out are in conformity with the Official Plan of the Vaughan Planning Area, which is approved and in force at this time;

**AND WHEREAS** there has been no amendment to the Vaughan Official Plan adopted by Council but not approved at this time, with which the matters herein set out are not in conformity;

**NOW THEREFORE** the Council of The Corporation of the City of Vaughan ENACTS AS FOLLOWS:

- 1. That City of Vaughan By-law Number 001-2021, as amended, be and it is hereby further amended by:
  - a) Amending the following tables to add a reference to notation (1) for <u>Public</u>
    <u>Parking</u> as follows:
    - i) Table 8-2: Permitted Uses in the LMU, MMU, HMU, GMU, CMU and EMU Zones:

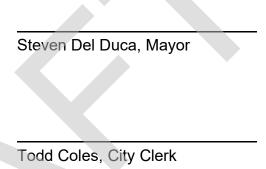
Public parking <sup>(1)</sup>		•	•	•	•	•		
ii) Table 8-4: Permitted Uses in the KMS, WMS and MMS Zones:								
Public parking <sup>(1)</sup>		•		•				
iii) Table 9-2: Permitted Uses in the Commercial Zones:								

Public parking<sup>(1)</sup>

iv)	Table	10-2:	Permitted	Uses	in	the	Vaughan	Metropolitan	Centre
	Zones:	:							

Public parking <sup>(1)</sup>	•		•	•	•			
	l	<u> </u>						
v)	v) Table 13-2: Permitted Uses in the Institutional and Other Zones:							
Public parking <sup>(1)</sup>		•						

Voted in favour by City of Vaughan Council this 25th day of February, 2025.



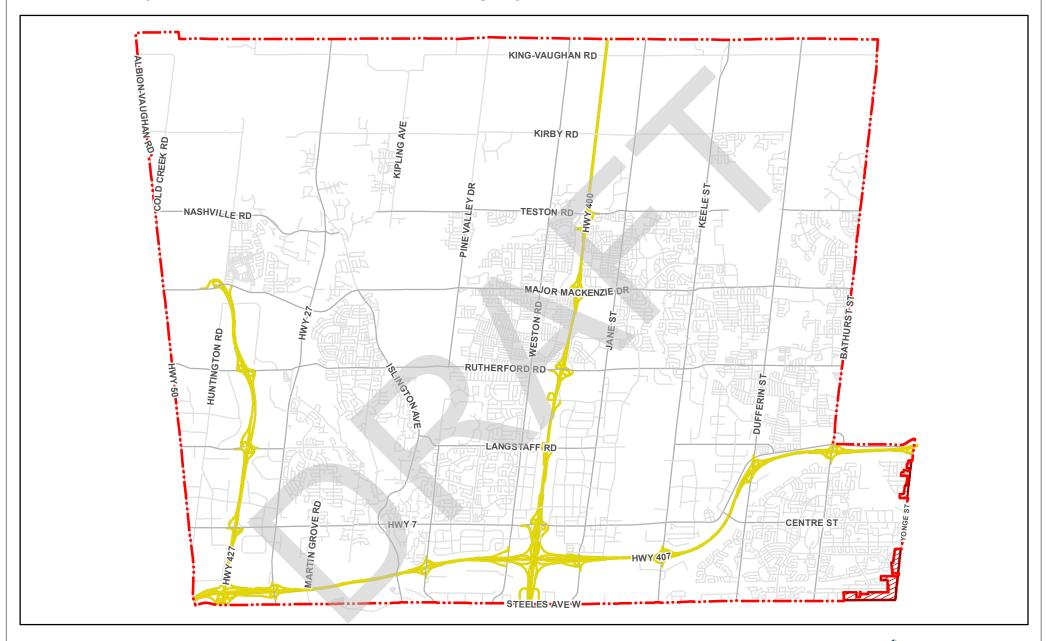
#### SUMMARY TO BY-LAW 025-2025

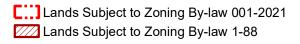
The lands subject to this By-law include all lands within the City of Vaughan, in the Regional Municipality of York, with the exception of lands in the vicinity of Yonge Street and Steeles Avenue, where By-law 001-2021 is applicable.

The purpose of this by-law is to amend City of Vaughan Zoning By-law 001-2021 to add the reference to Part 5 of By-law 001-2021 for <u>Public Parking</u> as the requirements of Section 5.16 Public Parking are applicable to the <u>use</u>. This By-law is an administrative correction to Zoning By-law 001-2021 and is deemed a "reference error" under Policy 10.1.4.7.b of Vaughan Official Plan, 2010.



## Lands Subject to Comprehensive Zoning By-law 001-2021







nent Path: N:\GIS\_Archive\ByLaws\Misc\2020-2024\CityWide\CityWide\_ZBA\_LocationMap rev.mxd