PUBLIC MEETING

239-251 Woodbridge Avenue City of Vaughan

October, 2023



Applicant: 2103604 ONTARIO LIMITED C/O HARDROCK GROUP OF COMPANIES

City Files: OP.23.012 and Z.22.011



SUBJECT PROPERTY



Aerial Photo of the Subject Property

- Southeast of the intersection of Kipling Avenue and Woodbridge Avenue
- West of the CN rail line
- Currently vacant
- Frontage along Woodbridge Ave: approx. 40 m
- Total Area: approx. 0.23 hectares (0.57 acres)



ADJACENT USES / CONTEXT



LEGEND

SUBJECT BOUNDARY

- 800m RADIUS

PARKS

SCHOOLS

PLACE OF WORSHIP

CHILD CARE CENTRE

COMMERCIAL / RETAIL

PARK

1 RAINBOW CREEK PARK

NORTH JOHNSON PARK

(3) VETERANS PARK

(4) DOCTOR MCLEAN DISTRICT PARK

5 FRED ARMSTRONG PARKETTE

SCHOOL

(1) WOODBRIDGE PUBLIC SCHOOL

TORONTO DISTRICT CHRISTIAN
HIGH SCHOOL

3 VILLAGE ACADEMY PRIVATE SCHOOL

PLACE OF WORSHIP

OH HINDS' FEET CHRISTIAN FELLOWSHIP

2 FAITH DELIVERANCE INTERNATIONAL MINISTRIES

(3) MAPLE COMMUNITY CHRUCH

WOODBRIDGE UNITED CHURCH

CHILD CARE

PROMISED FUTURE INC.

MARKET LANE EARL' LEARNING CENTRE

COMMERCIAL / RESTAURANT

PLANET SILVER JEWELLERY

(2) PHO ASIA

3) BMO BANK OF MONTREAL

4 RBC ROYAL BANK

(5) CC'S CREATIONS

ANGEL CUPBOARD BOUTIQUE

7 NINO D'AVERSA BAKERY

(8) SINALOA FACTORY

9 PRIMAVERA FLOWERS AND MORE

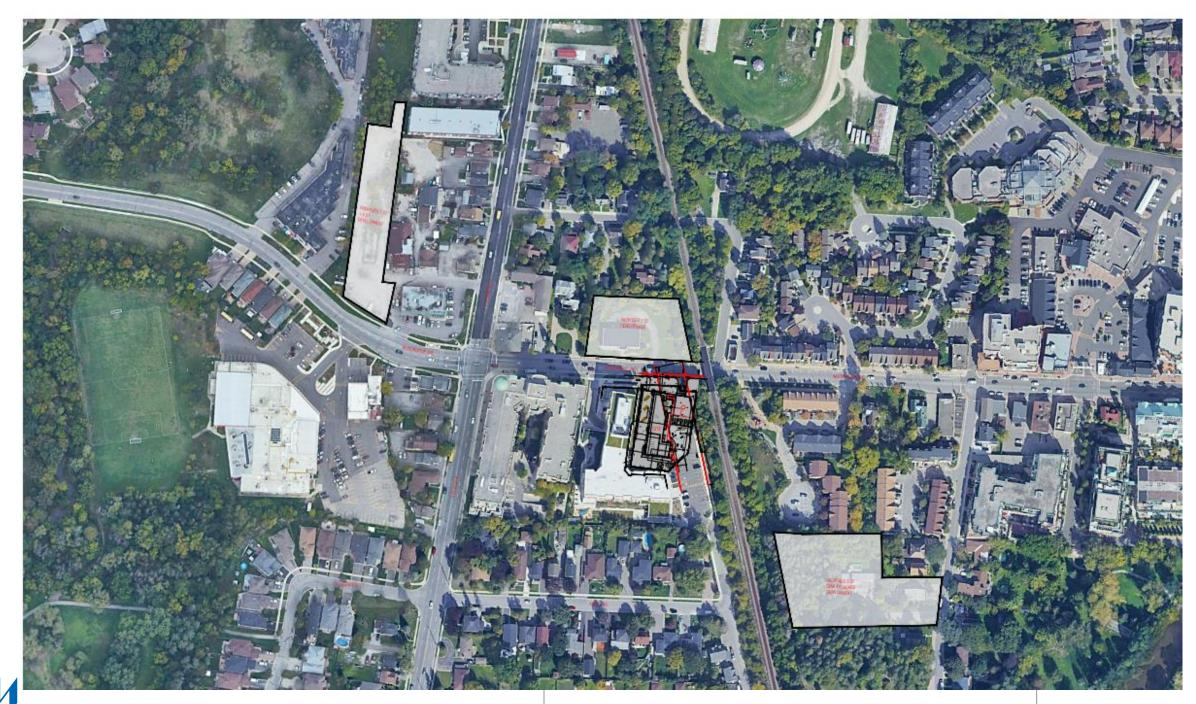
HEALTH CARE

(1) WOODBRIDGE DENTAL ARTS

MEDBRANDS IDA PHARAMCY

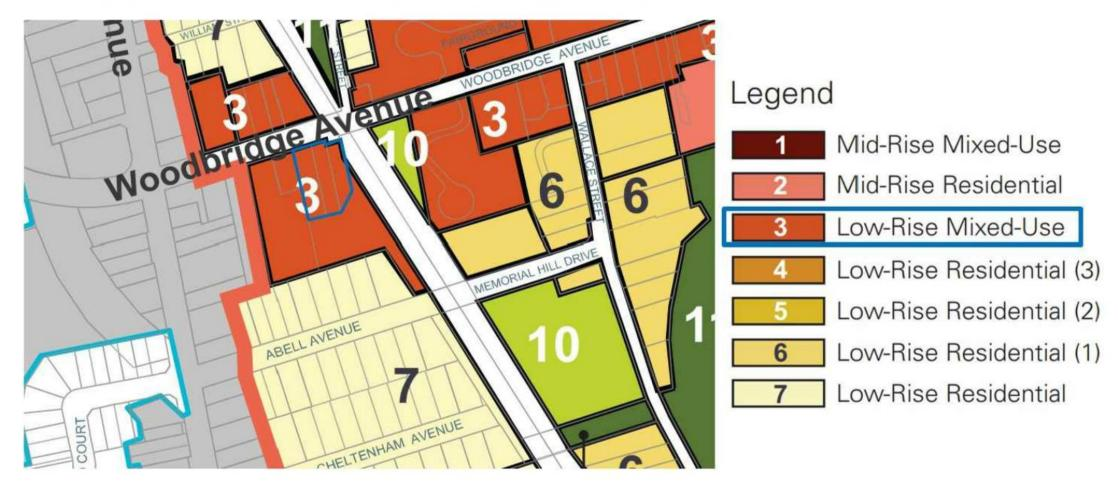


PRECEDENTS IN THE VICINITY





WOODBRIDGE CENTRE SECONDARY PLAN - LAND USE

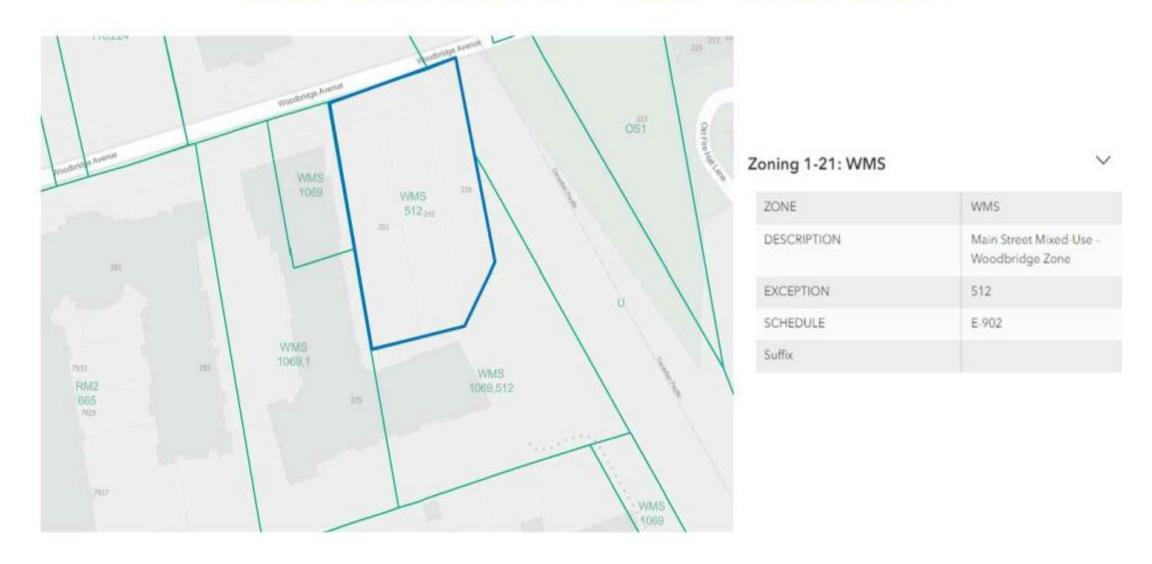


Land Use Designation- Low-rise Mixed-use

- primarily residential areas with an integrated mix of community and small-scale retail uses intended to serve the local population
- Permitted Density: 1.7 FSI
- Permitted Height: 4-6 storeys (13 m to 19 m)



ZONING BY-LAW 001 - 2021 - ZONING MAP



Permitted uses:

• A mix of uses in the core area of Woodbridge, including an apartment dwelling, block townhouse dwelling and multiple-unit townhouse dwelling, in addition to retail and office uses.



ZONING BY-LAW AMENDMENT

Main Street Mixed-Use - Woodbridge Zone Exception 512

PROVISION1.46	PROPOSED	REQUIRED (WMS)
Minimum lot area (sq m)	2,314	650
Minimum front yard (m)	3.7	2
Maximum front yard (m)	3.7	6
Minimum rear yard (m)	9.7	7.5
Minimum interior side yard (m)	20	1.8
Maximum exterior side yard (m)	20	4.5
Maximum lot coverage (%)	22.5	50
Minimum height (m)	25.72	8
Maximum height (m)	25.72	11
Parking - Residents	32 Residential Spaces	32 Residential Spaces
- Visitors	6 Visitor/Retail Spaces	6 Visitor Spaces
- Retail		7 Retail Spaces
	Total: 38 Spaces	Total: 45 Spaces



REGULATION EXCEPTIONS

- 1. Maximum Exterior Side Yard shall be 20 metres;
- The Side Yard setback of 20 metres is required by CN Rail due to the setback from the railway.
- Maximum height shall be 25.72 metres;
- The proposed heigh is compatible with the surrounding buildings.
- Surface parking shall be permitted on the side yard;
- Given the constraints of the site, which include an irregular property shape and mandated setback requirements, we are proposing limited surface parking along the east property side yard, adjacent to the rail line.
- These spaces are not visible to pedestrians along Woodbridge Ave

- 4. Apartment Dwelling Resident Parking: 1.18 space/unit including the visitor parking spaces; The reduction of parking spaces has been justified through the following reasons:
- · Location of the Bus Stop along Woodbridge
- Access to community facilities within an 800 metre radius of the subject property, including the below:
 - Schools
 - Churches
 - Daycares, and
 - Pharmacy and Dental clinic.
- The tenure system is rental



TECHNICAL STUDIES

- Stormwater Management and Functional Servicing Report
- Heritage Conservation District Conformity Report
- Traffic Impact Study
- Noise Impact Study
- Cultural Heritage Assessment
- Hydrogeologic Assessment Report
- Arborist Report
- Tree Protection Plan



CULTURAL HERITAGE AND HERITAGE CONSERVATION DISTRICT CONFORMITY

Heritage Character Areas (Woodbridge HCD Plan and Guidelines - Section 6.1)

 Generally, new buildings along Woodbridge Avenue should be no taller than 4 floors (13 m) and must be sympathetic to, and transition from, the height of adjacent contributing buildings with a minimum 45-degree angular plane, starting from the existing height of the contributing building, measured at the building's edge.

Response: the site has two grade levels and the proposed building height along Woodbridge Avenue is 25.72m from the established grade at the front of the property with a 1.5 m step back at the fifth level at 18.06m from the grade.



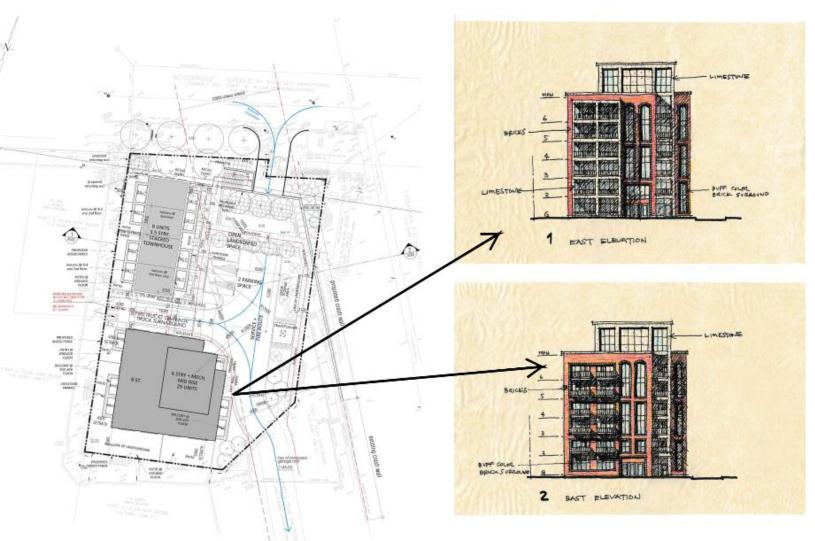
TRAFFIC IMPACT STUDY

Conclusion:

- The overall impact of the development-generated traffic is negligible to the operation of the study area intersections and traffic flow along Woodbridge Avenue, Kipling Avenue and Clarence Street with no geometric improvements required to accommodate the proposed development.
- The minimum sight distance requirements as required by TAC are satisfactorily met for the proposed driveway on Woodbridge Avenue.



SITE PLAN



Initial Site Plan



Proposed Site Plan (prepared by G+C Architects)



SITE PLAN

0.051		
2. GFA		MID-RISE RESIDENTIAL: 3,145 m2 / 33,855 ft2 RETAIL 247 m2 / 2,660 ft2
		TOTAL GFA: 3,392 m2 / 36,515 ft2
3. FSI		1.46 x
4. BUILDING HEIGHT		4/6 STOREYS + MECH. (25.72 m + MECH) HEIGHT MEASURED FROM ESTABLISHED GRADE DATUM OF 159.88 WHICH IS MEASURED ALONG WOODBRIDGE. AVE.
5. UNIT COUNT		1B 9 UNITS 1B+D 8 UNITS 2B 9 UNITS 2B+D 6 UNITS Total 32 u**
6. AMENITY	(8.0M2 PER UNIT FOR FIRST 8 UNITS 5.0M2 PER UNIT FOR ADDITIONAL UNITS) =8.0M2 X 8 UNITS = 64.0M2 =5.0M2 X 24 UNITS = 120.0M2	IINDOOR OUTDOOR GROUND LEVEL: 67 M2 290 M2
	TOTAL REQUIRED 184 m2	TOTAL PROVIDED 357 m2
7. PARKING RESIDENTS	1.0 X 32 u. = 32 SPACES***	RESIDENTIAL: 32 SPACES (OF WHICH 1 SPACE IS BARRIER FREE)
WSITORS	0.20 x 32 u. = 6.4 (6) SPACES***	VISITOR/RETAIL: 6 SPACES *
RETAIL	2.7SP/100M2 X 247M2 = 6.6(7) SPACES	*(visitor and retail to be shared) (of which 1 space is barrier free)
	TOTAL REQUIRED 45 SPACES***	TOTAL PROVIDED 38 SPACES***
8. BUILDING SETBACKS		NORTH 3.7 m WEST 12.0 m SOUTH 9.7 m EAST 20 m
9. BICYCLE STORAGE RESIDENTS + VISITORS	AS PER VAUCHAN GREEN STANDARD: RESIDENTIAL ZONE = 0.5 SP/UNIT OCCUPANT 0.5 x 32** = 16 16 BICYCLE SPACES VISITOR ZONE = 0.1 SP/UNIT VISITOR	BICYCLE SPACES PROVIDED: RESIDENTIAL ZONE UNDERGROUND = 16 SPACES VISITOR ZONE
	0.1 x 32**= 3.2 3 BICYCLE SPACES	SURFACE = 03 SPACES
RETAIL	RETAIL SHORT TERM = 3 SPACES RETAIL LONG TERM = 1 SPACES	SURFACE (RETAIL FRONTAGE ON WOODBRIDGE AVE.)= 3 SPACE SURFACE (RETAIL FRONTAGE ON WOODBRIDGE AVE.)= 1 SPACE
	TOTAL REQUIRED 23 SPACES	TOTAL PROVIDED 23 SPACES
MECTON	I 4 4 4	





LANDSCAPE PLAN





MASSING VIEWS



VIEW LOOKING WEST



WOODBRIDGE AVENUE

VIEW LOOKING SOUTH



VIEW LOOKING SOUTH WEST



Thank You

Comments & Questions?

Katie Pandey, MAES, MCIP, RPP
Weston Consulting
905-738-8080 ext. 335

kpandey@westonconsulting.com

