Report Date: March 28, 2024

THIS REPORT CONTAINS COMMENTS FROM THE FOLLOWING DEPARTMENTS & AGENCIES (SEE SCHEDULE B):

Additional comments from departments and agencies received after the publication of the report will be made available on the City's <u>website</u>.

Internal Departments *Comments Received	Condition	s Required	Nature of Comments
Committee of Adjustment	Yes 🗆	No 🖂	General Comments
Building Standards (Zoning)	Yes 🗆	No 🖂	General Comments
Development Planning	Yes 🗆	No 🗆	Application Under Review
Development Engineering	Yes 🗆	No 🗆	Application Under Review
Development Finance	Yes 🗆	No 🖂	General Comments
Forestry	Yes 🖂	No 🖂	General Comments w/Conditions

External Agencies *Comments Received	Conditions Required		Nature of Comments *See Schedule B for full comments
Alectra	Yes 🗆	No 🖂	General Comments
Region of York	Yes 🗆	No 🖂	General Comments
TRCA	Yes 🗵	No 🗆	General Comments w/Conditions

PUBLIC & APPLICANT CORRESPONDENCE (SEE SCHEDULE C)

All personal information collected because of this public meeting (including both written and oral submissions) is collected under the authority of the Municipal Act, the Municipal Freedom of Information and Protection of Privacy Act (MFIPPA), the Planning Act and all other relevant legislation, and will be used to assist in deciding on this matter. All personal information (as defined by MFIPPA), including (but not limited to) names, addresses, opinions and comments collected will become property of the City of Vaughan, will be made available for public disclosure (including being posted on the internet) and will be used to assist the Committee of Adjustment and staff to process this application.

Correspondence Type	Name	Address	Date Received (mm/dd/yyyy)	Summary
Applicant	Steven McIntyre	5841 Kirkby Road	09/29/2023	Application Cover Letter
Applicant	Steven McIntyre	5841 Kirkby Road	03/13/2024	Presentation to Committee

BACKGROUND (SCHEDULE D, IF REQUIRED) * Background Information contains historical development approvals considered to be related to this file.		
This information should not be considered comprehensive.		
Application No. (City File) Application Description		
,	(i.e. Minor Variance Application; Approved by COA / OLT)	
N/A	N/A	

ADJOURNMENT HISTORY		
* Previous hearing dates where this application was adjourned by the Committee and public notice issued.		
Hearing Date Reason for Adjournment (to be obtained from NOD_ADJ)		
March 14, 2024	March 14, 2024 Minor Variance Application A177/23 was adjourned by the Committee of Adjustment to April 4, 2024, to permit time to address Development Planning comments.	

SCHEDULES		
Schedule A	Drawings & Plans Submitted with the Application	
Schedule B	Comments from Agencies, Building Standards & Development Planning	
Schedule C (if required)	Public & Applicant Correspondence	
Schedule D (if required)	Background	



MINOR VARIANCE APPLICATION FILE NUMBER A177/23 5841 KIRBY ROAD, VAUGHAN

CITY WARD #:	1
APPLICANT:	Lisa & Alessandro Vitaro
AGENT:	Steven McIntyre & Aaron Hershoff
PROPERTY:	5841 Kirby Road, Vaughan
ZONING DESIGNATION:	See below.
VAUGHAN OFFICIAL PLAN	Vaughan Official Plan 2010 ('VOP 2010'): "Agricultural".
(2010) DESIGNATION:	
RELATED DEVELOPMENT	None
APPLICATIONS:	
PURPOSE OF APPLICATION:	Relief from the Zoning By-law is being requested to facilitate the
	construction of Copper Creek Pumping Station. Relief is also being requested to recognize the existing lot size.

The following variances have been requested from the City's Zoning By-law:

The subject lands are zoned RE – Estate Residential Zone (Established Neighbourhood) under Zoning By-law 001-2021, as amended.

#	Zoning By-law 001-2021	Variance requested
1	A minimum Lot frontage of 45 metres is required [Table 7-3]	To permit a minimum lot frontage of 24.50 metres.
2	A minimum Lot area of 4,000 m2 is required [Table 7-3].	To permit a minimum lot area of 1,400 m2.
3	A minimum front yard of 15 metres is required [Table 7-3].	To permit a minimum front yard of 5.9 metres.
4	A minimum setback of 3.5 m is required for a retaining wall with a maximum height of 3.5m [Table 4-1].	To permit a retaining wall with a maximum height of 3.5 m to be setback 0 metres to the front lot line, and 2 metres from the interior side lot line.

HEARING INFORMATION

DATE OF MEETING: Thursday, April 4, 2024 **TIME:** 6:00 p.m.

MEETING LOCATION: Vaughan City Hall, Woodbridge Room (2nd Floor), 2141 Major Mackenzie Drive LIVE STREAM LINK: <u>Vaughan.ca/LiveCouncil</u>

PUBLIC PARTICIPATION

If you would like to speak to the Committee of Adjustment at the meeting, either remotely or in person, please complete the **Request to Speak Form** and submit to **cofa@vaughan.ca**

If you would like to submit written comments, please quote file number above and submit by mail or email to:

Email: <u>cofa@vaughan.ca</u>

Mail: City of Vaughan, Office of the City Clerk, Committee of Adjustment, 2141 Major Mackenzie Drive, Vaughan, ON, L6A 1T1

To speak electronically, pre-registration is required by completing the <u>Request to Speak Form</u> on-line and submitting it to <u>cofa@vaughan.ca</u> no later than NOON on the last business day before the meeting.

THE DEADLINE TO REGISTER TO SPEAK ELECTRONICALLY OR SUBMIT WRITTEN COMMENTS ON THE ABOVE NOTED FILE(S) IS <u>NOON</u> ON THE LAST BUSINESS DAY BEFORE THE MEETING.

INTRODUCTION

Staff and Agencies act as advisory bodies to the Committee of Adjustment. The comments contained in this report are presented as recommendations to the Committee.

Section 45(1) of the Planning Act sets the criteria for authorizing minor variances to the City of Vaughan's Zoning By-law. Accordingly, review of the application may consider the following:

That the general intent and purpose of the by-law will be maintained. That the general intent and purpose of the official plan will be maintained. That the requested variance(s) is/are acceptable for the appropriate development of the subject lands. That the requested variance(s) is/are minor in nature.

Public written and oral submissions relating to this application are taken into consideration by the Committee of Adjustment as part of its deliberations and final decision on this matter.

COMMITTEE OF ADJUSTMENT		
Date Public Notice Mailed:	March 21, 2024	
Date Applicant Confirmed Posting of Sign:	March 21, 2024	
Applicant Justification for Variances: *As provided in Application Form	The location of the proposed pumping station/property limit does not comply with the front yard setback, minimum lot frontage and lot area outlined in Vaughans Zoning By-law	
Was a Zoning Review Waiver (ZRW) Form submitted by Applicant: *ZRW Form may be used by applicant in instances where a revised submission is made, and zoning staff do not have an opportunity to review and confirm variances prior to the issuance of public notice.	Yes □ No ⊠	
COMMENTS:		

On March 6, 2024, Development Planning provided:

We've had some further discussion about this Application as we've come across some complexities with having this move forward in advance of the lot being created. There are also additional issues with having the access easement as a condition of approval. I would like to set up a meeting as soon as possible to discuss our concerns. At this time, we do recommend that this Application be adjourned but we can discuss further at the meeting.

On March 6, 2024, Committee of Adjustment provided:

We request a site plan showing the entirety of the land, all existing structures and setbacks to those structures as we are now aware that the lot as shown on the site plan does not reflect the entirety of the parcel.

On March 13, 2024, Development Planning Provided:

Thank you for the drawing which provides the approximate location for the interim driveway access for the dwelling on the subject lands. We have had further internal discussions throughout the day on this matter and have come to the conclusion that additional time is needed to properly address the interim driveway access item. Therefore, Development Planning will be structuring a memo that outlines the merits of the proposal in addition to outlining why the adjournment is being requested.

While I know this is different from the approach we discussed with you at last week's meeting, the challenge we are confronted with right now is that most of the interim driveway access easement is on the subdivision lands, which are not part of this variance application, and the portion of the future easement that is on the subject lands cannot be created until the lands are under municipal ownership. As it is my understanding that:

- (1) The pumping station will not be conveyed until it is operational,
- (2) The pumping station sits upon the driveway, compelling driveway relocation before pumping station construction
- (3) Tying a condition of variance approval to lands beyond the subject lands could be quite challenging with respect to enforceability
- (4) Some of the variances are needed to site the building and retaining walls closer to Kirby Road regardless of whether/when the pumping station lot gets created.

Further discussions are needed between Development Engineering, Planning, and Legal to identify which application process is best to identify and require the access easement(s) and what the condition(s) would look like and there is insufficient time to hold such a meeting in advance of tomorrow's C of A meeting. We want to ensure that any imposed conditions are able to be reasonably fulfilled and may be fulfilled in

COMMITTEE OF ADJUSTMENT

the correct order with respect to the construction timelines for Copper Creek and the pumping station without hindering the development stages of those processes.

On March 18, 2024, Development Planning requested adjournment to permit additional time for internal departments to discuss the proposal.

On March 18, 2024, the applicant confirmed that they want to proceed to the April 4, 2024, hearing date.

Should the application be adjourned from the April 4, 2024, hearing date additional fees (Adjournment Fee - \$605.78) would be required to reschedule the application.

Committee of Adjustment RecommendedNoneConditions of Approval:

BUILDING STANDARDS (ZONING)

**See Schedule B for Building Standards (Zoning) Comments

Building Standards Recommended Conditions of Approval:

DEVELOPMENT PLANNING

None

TBD

**See Schedule B for Development Planning Comments. Application under review

Development Planning Recommended Conditions of Approval:

DEVELOPMENT ENGINEERING

<u>Link to Grading Permit</u> <u>Link to Pool Permit</u> <u>Link to Curb Curt Permit</u> <u>Link Culvert Installation</u> Application Under Review.

Development Engineering	TBD
Recommended Conditions of	
Approval:	

PARKS, FORESTRY & HORTICULTURE (PFH)

None	
PFH Recommended Conditions of Approval:	A Private Property Tree Removal & Protection Permit (Construction/Infill) is required for the removal/injury to trees (over 20cm DBH) on the subject property or municipally owned trees of any size and trees located within 6 meters of the subject property, as per By-Law 052-2018

DEVELOPMENT FINANCE	
No comment no concerns	
Development Finance Recommended Conditions of Approval:	None
Conditions of Approval:	

BY-LAW AND COMPLIANCE, LICENSING AND PERMIT SERVICES No comments received to date BCLPS Recommended Conditions of Approval:

BUILDING INSPECTION (SEPTIC)			
No comments received to date			
Building Inspection Recommended None Conditions of Approval:			
FIRE DEPARTMENT			

No comments received to date

 Fire Department Recommended
 None

 Conditions of Approval:
 None

the	uld the Committee find it appropriate to approve sketch submitted with the application, as require ditions have been recommended:	
#	DEPARTMENT / AGENCY	CONDITION
1	Parks, Forestry and Horticulture Operations zachary.guizzetti@vaughan.ca	A Private Property Tree Removal & Protection Permit (Construction/Infill) is required for the removal/injury to trees (over 20cm DBH) on the subject property or municipally owned trees of any size and trees located within 6 meters of the subject property, as per By-Law 052-2018.
2	TRCA <u>Kristen.Regier@trca.ca</u>	 That the applicant provides the required fee amount of \$1250.00 payable to the Toronto and Region Conservation Authority. That the applicant obtains a permit for the proposed works pursuant to Ontario Regulation 166/06.
3	Development Planning Joshua.cipolletta@vaughan.ca	ТВА
4	Development Engineering Rex.bondad@vaughan.ca	ТВА

All conditions of approval, unless otherwise stated, are considered to be incorporated into the approval "**if required**". If a condition is no longer required after an approval is final and binding, the condition may be waived by the respective department or agency requesting conditional approval. A condition cannot be waived without written consent from the respective department or agency.

IMPORTANT INFORMATION

CONDITIONS: It is the responsibility of the owner/applicant and/or authorized agent to obtain and provide a clearance letter from respective department and/or agency (see condition chart above for contact). This letter must be provided to the Secretary-Treasurer to be finalized. All conditions must be cleared prior to the issuance of a Building Permit.

APPROVALS: Making any changes to your proposal after a decision has been made may impact the validity of the Committee's decision.

An approval obtained from the Committee of Adjustment, where applicable, is tied to the building envelope shown on the plans and drawings submitted with the application and subject to the variance approval.

A building envelope is defined by the setbacks of the buildings and/or structures shown on the plans and drawings submitted with the application, as required by Ontario Regulation 200/96. Future development outside of an approved building envelope, where a minor variance was obtained, must comply with the provisions of the City's Zoning By-law.

Elevation drawings are provided to reflect the style of roof (i.e. flat, mansard, gable etc.) to which a building height variance has been applied. Where a height variance is approved, building height is applied to the style of roof (as defined in the City's Zoning By-law) shown on the elevation plans submitted with the application.

Architectural design features that are not regulated by the City's Zoning By-law are not to be considered part of an approval unless specified in the Committee's decision.

DEVELOPMENT CHARGES: That the payment of the Regional Development Charge, if required, is payable to the City of Vaughan before issuance of a building permit in accordance with the Development Charges Act and the Regional Development Charges By-law in effect at the time of payment.

That the payment of the City Development Charge, if required, is payable to the City of Vaughan before issuance of a building permit in accordance with the Development Charges Act and the City's Development Charges By-law in effect at the time of payment.

That the payment of the Education Development Charge if required, is payable to the City of Vaughan before issuance of a building permit in accordance with the Development Charges Act and the Boards of Education By-laws in effect at the time of payment

IMPORTANT INFORMATION

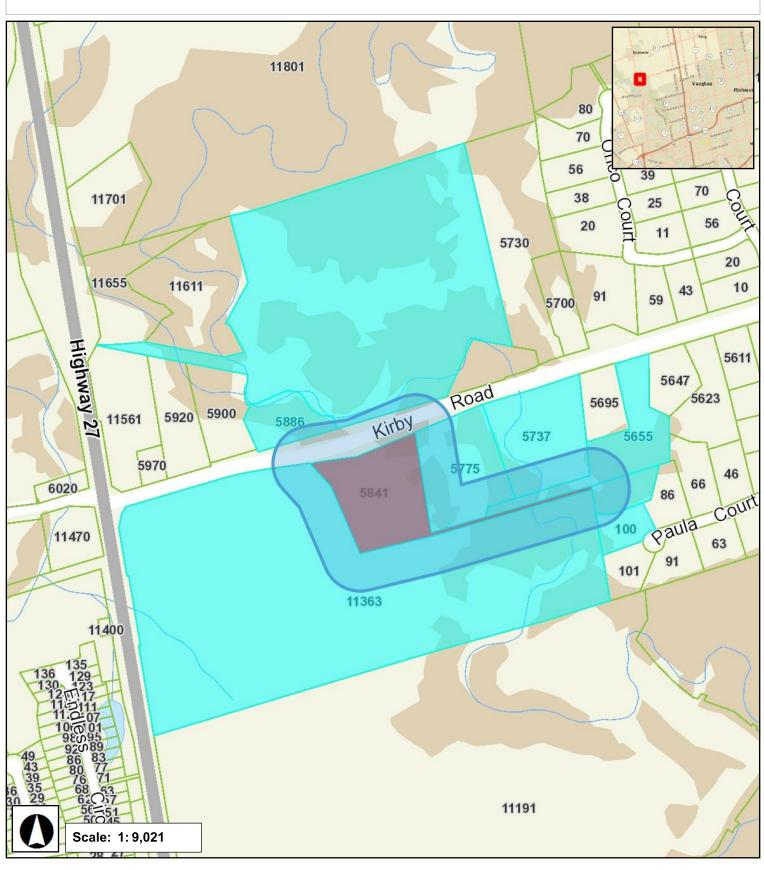
That the payment of Special Area Development charge, if required, is payable to the City of Vaughan before issuance of a building permit in accordance with the Development Charges Act and The City's Development Charge By-law in effect at the time of Building permit issuance to the satisfaction of the Reserves/Capital Department.

NOTICE OF DECISION: If you wish to be notified of the decision in respect to this application or a related Ontario Land Tribunal (OLT) hearing you must complete a Request for Decision form and submit to the Secretary Treasurer (ask staff for details). In the absence of a written request to be notified of the Committee's decision you will **not** receive notice.

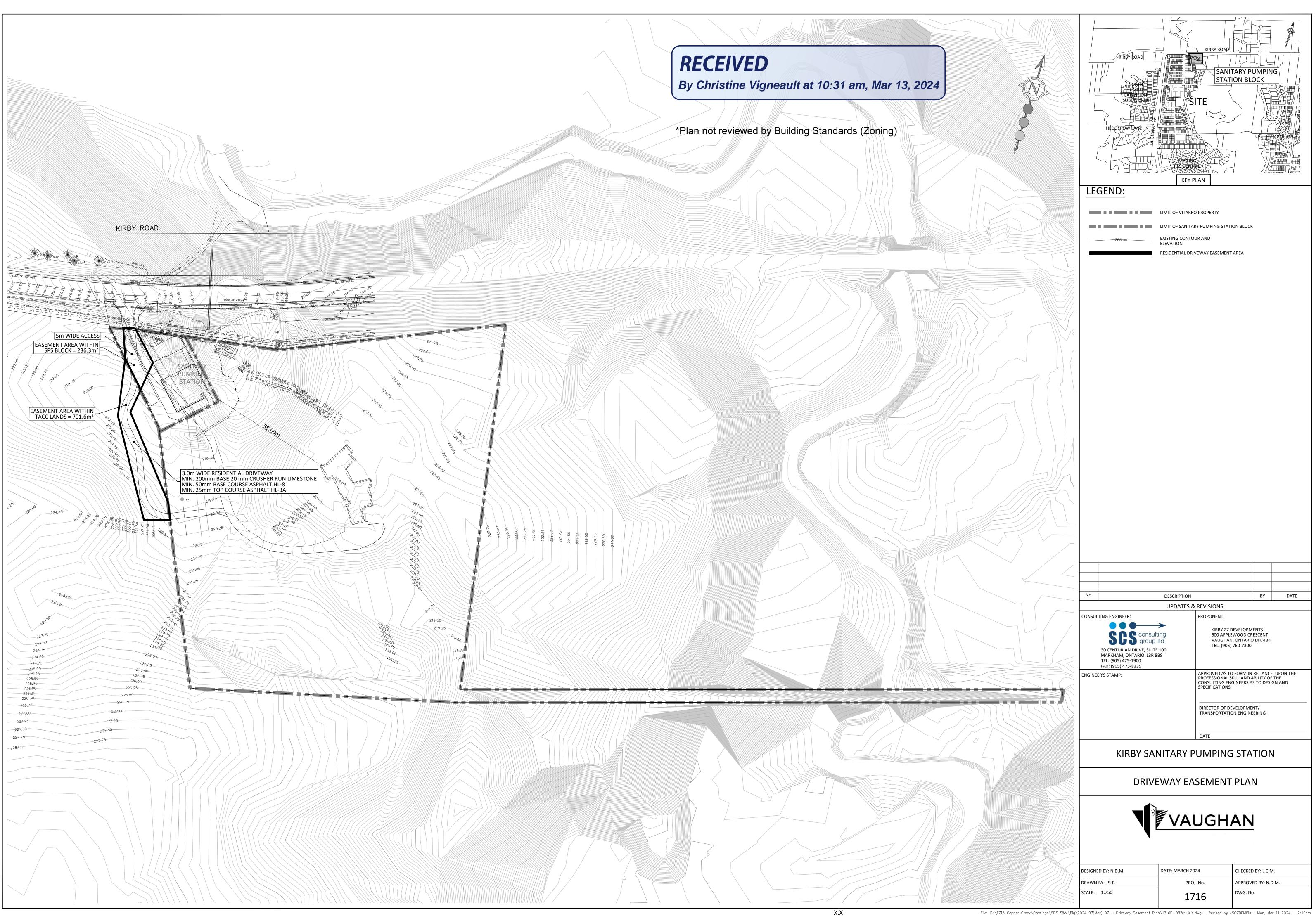
SCHEDULE A: DRAWINGS & PLANS

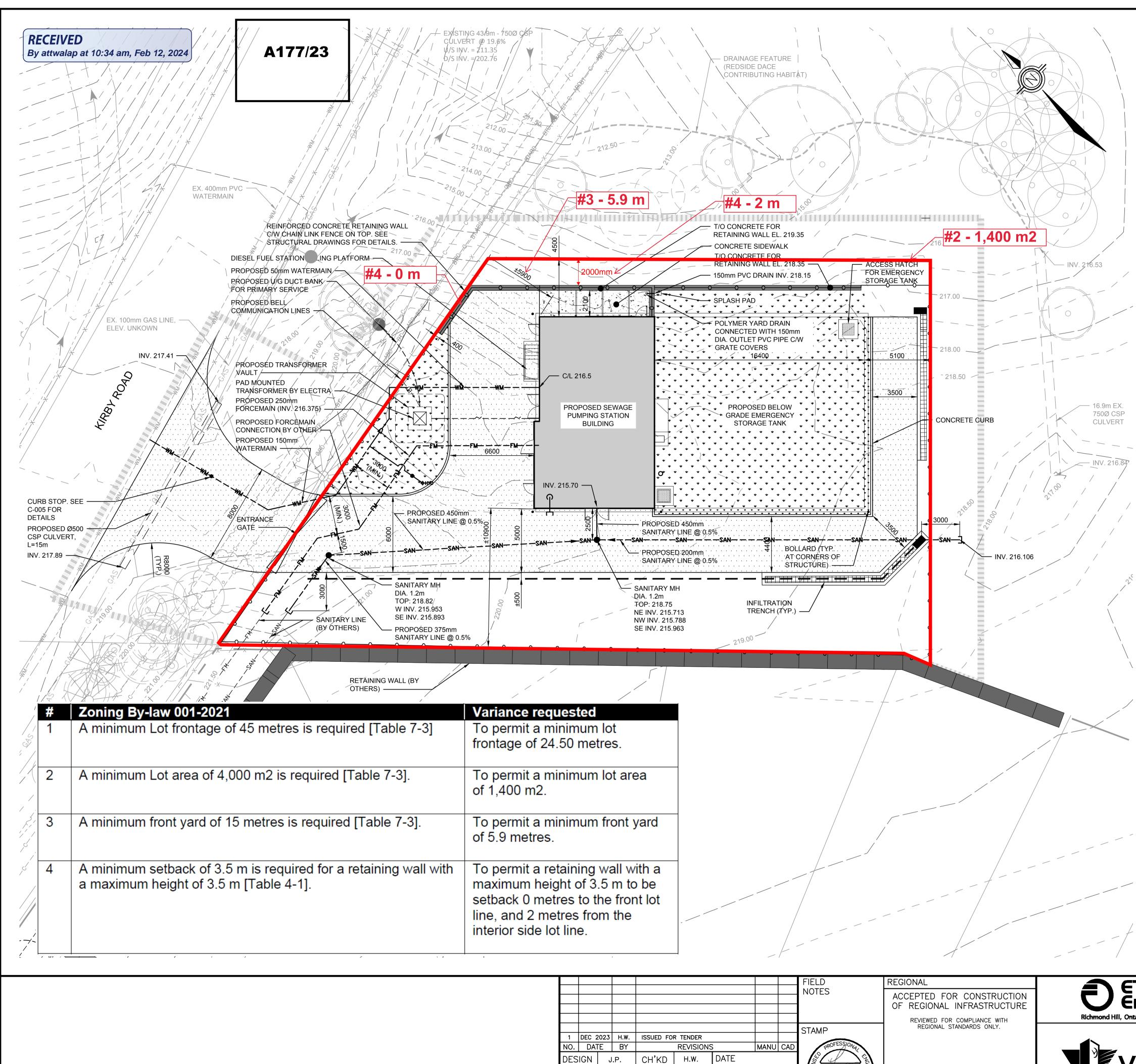
LOCATION MAP - A177/23

5841 KIRBY ROAD, KLEINBURG



January 8, 2024 2:23 PM





DRAWN

SCALE

1:150

L.C. CH'KD

DIRECTOR	

MANAGER

H. T. CHEN

100131872

December 19,

DEC 2023

REFERENCES

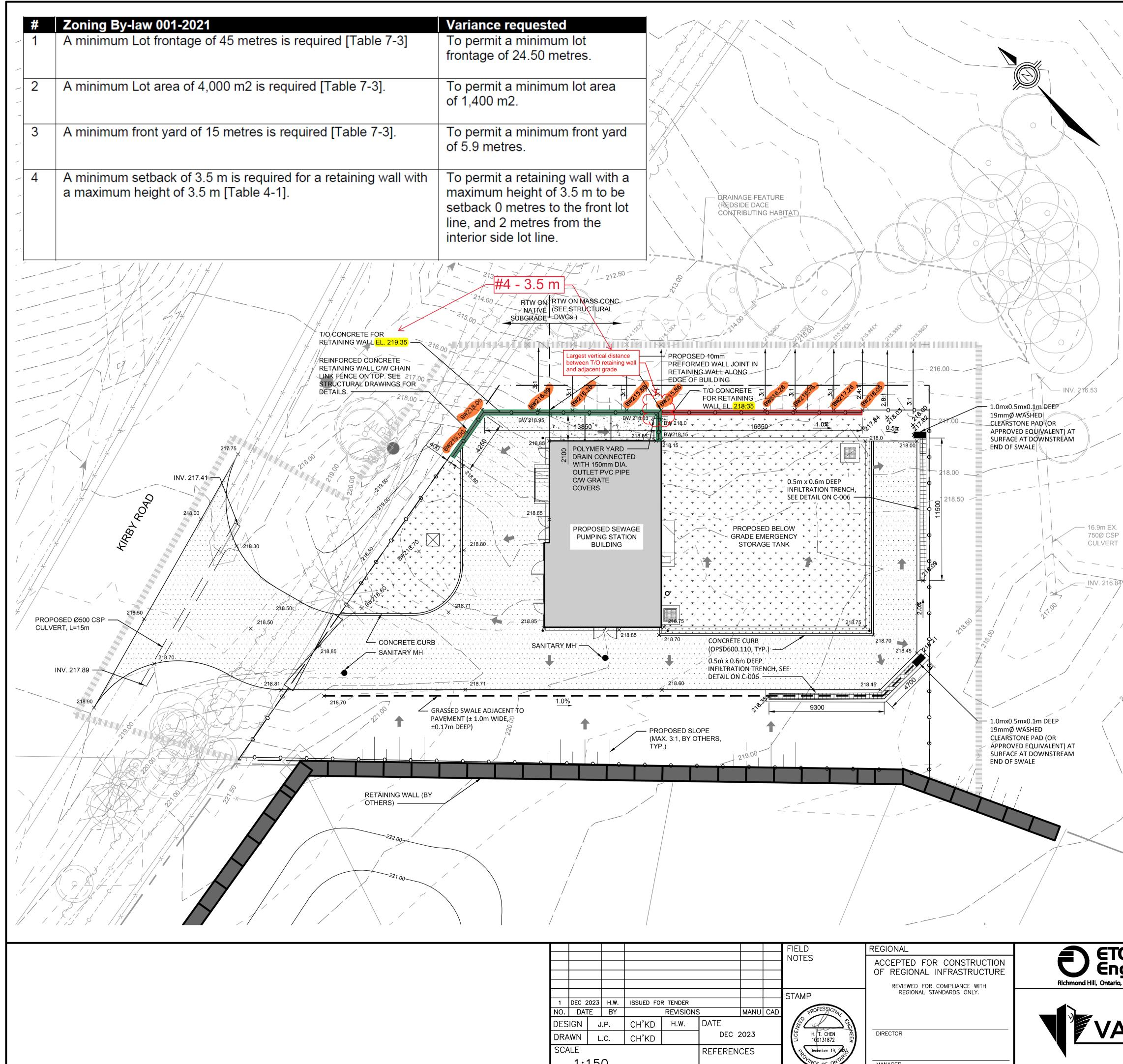


LEGEND:			
	NEW ASPHALT PAVING	KIR	
d	NEW CONCRETE PAVERS		
$ \begin{array}{cccccccccccccccccccccccccccccccccccc$	SODDING		
	INFILTRATION TRENCH (SEE DETAIL ON C-006)		
	RETANING WALL	HIGHNA	
——————————————————————————————————————	PROPOSED SANITARY LINE	HIGHNIAX NO. 22	
— —wm— — — —wm— — —	PROPOSED WATERMAIN	KEY	PLAN N.T.S.
— — FM— — — — FM— — —	PROPOSED SANITARY FORCEMAIN		
৵ᢣ৵ᢣ৵ᢣ-	PROPOSED ELECTRICAL LINE		
	SWALE		
	ENTRANCE GATE	WM	EXISTING WATERMAIN
	PROPERTY LINE		EXISTING ELECTRICAL LINE
	PROPERTY FENCE (1.8m TALL)	— — c— — — — — — — — — — — — — — — — —	EXISTING BELL / ROGERS CABLE LINE
	LIMIT OF DISTURBANCE	GAS	EXISTING GASMAIN
	EXISTING MAJOR CONTOUR LINE		EXISTING GUARD RAIL
	EXISTING MINOR CONTOUR LINE	XX	EXISTING FENCE
	EXISTING DRAINAGE FEATURE	— — BT— — — BT— —	EXISTING BELL CABLE
	EXISTING DITCH	——————————————————————————————————————	ABANDONED BELL CABLE
$\{\cdot\} \not \models \odot$	EXISTING TREE		

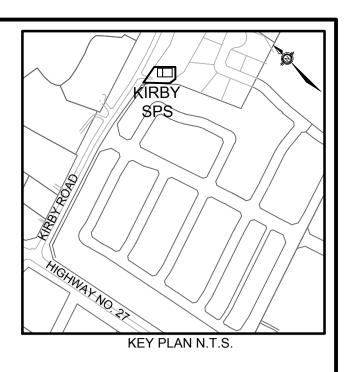
UTILITY (SANITARY SEWERS, MAINTENANCE HOLES, SANITARY FORCEMAINS, WATER SERVICES) NOTES

- MINIMUM COVER ON WATER SERVICE PIPES TO BE 1.8 METERS.
- WATER SERVICE PIPES TO BE TYPE K SOFT COPPER TUBING AT A DIAMETER OF 50mm, OR AS INDICATED ON THE CONTRACT DRAWINGS.
- WATER SERVICES TO BE INSTALLED TO GRADES AS SHOWN ON THE CONTRACT DRAWINGS. COPY OF THE GRADE SHEET MUST BE SUPPLIED TO THE CITY INSPECTOR PRIOR TO COMMENCEMENT OF WORK
- 4. ALL WATER SERVICES PIPES AND APPURTENANCES TO CONFORM TO THE CITY OF VAUGHAN
- MATERIAL SPECIFICATIONS. 5. FOR WATER SERVICE CROSSINGS OVER UTILITIES, A MINIMUM 0.3m VERTICAL CLEARANCE SHALL BE PROVIDED. WHEN WATER SERVICE CROSSING UNDER UTILITIES, THE MINIMUM VERTICAL CLEARANCE SHALL BE 0.5m. A MINIMUM 2.5m HORIZONTAL SEPARATION FROM SANITARY SEWERS MUST BE MAINTAINED.
- 6. FOR A WATER SERVICE CROSSING A SANITARY SEWER, WATER SERVICE JOINTS/CONNECTIONS ARE TO BE OFFSET A MINIMUM OF 2.5m HORIZONTALLY FROM THE CENTER LINE OF THE SANITARY SEWER.
- 7. SANITARY SEWERS SHALL BE PVC PIPE, AS PER DR35 CSA B182.2-06 CERTIFIED ASTM D3034-040, F679-03.
- SANITARY MAINTENANCE HOLES SHALL BE CONSTRUCTED IN ACCORDANCE WITH OPSD 701.010 OR 701 .011 AS INDICATED ON THE CONTRACT DRAWINGS. FRAME AND COVER AS PER OPSD 401.010 TYPE 'A' CLOSED. BENCHING SHALL BE AS PER OPSD 701.021. TO THE SPRING LINE OF THE INLET SEWER.
- SANITARY FORCEMAINS SHALL BE PVC PIPE, AS PER DR21 CSA B137.3, OR AS INDICATED ON THE CONTRACT DRAWINGS. THE CONTRACTOR SHALL SUPPLY AND INSTALL WARNING TAPE AT THE TOP OF THE COVER MATERIAL INDICATED THE PRESENCE OF A FORCEMAIN. MINIMUM COVER ON THE 250mm SANITARY FORCEMAIN TO BE 1.8m.
- BEDDING AND COVER MATERIAL FOR ALL PIPELINES SHALL BE GRANULAR 'A' AS PER OPSS 1010, 11 MODIFIED TO RESTRICT THE MAXIMUM STONE SIZE TO 19mm. ALL BEDDING COVER MATERIAL SHALL BE COMPACTED TO 98% SPMDD.
- 12. TRACER WIRE SHALL BE INSTALLED ON ALL WATER SERVICE PIPING. TRACER WIRE TO BE MINIMUM #10 GUAGE (3.2mm) TWU STRANDED COPPER WIRE LAID ALONG THE TOP OF THE WATERMAIN, AND FASTENED WITH STRAPS AT 6.0m CENTERS. TRACER WIRE TO BE BROUGHT TO GRADE AND TERMINATED IN A TEST BOX. TRACER WIRE TO BE TESTED FOR CONTINUITY PRIOR TO THE INITIAL ACCEPTANCE OF THE WORKS.
- 13. THE CONTRACTOR SHALL TEST, DISINFECT, AND FLUSH PROPOSED WATER SERVICE PIPE PRIOR TO CONNECTING TO THE EXISTING WATERMAIN IN ACCORDANCE WITH CONTRACT SPECIFICATIONS.
- 14. FOR ALL PRESSURE PIPING, THE CONTRACTOR SHALL INSTALL RESTRAINED JOINTS AT ALL BENDS.
- 15. THE WATER SERVICE BOX SHALL BE INSTALLED AT THE LOCATION INDICATED ON CONTRACT DRAWINGS, AND SHALL BE THE CAST IRON SLIDING TYPE, COMPLETE WITH VALVE GUIDE PLATES AS PER OPSD 1104.020.
- 16. PIPE JOINT DEFLECTIONS ARE NOT ALLOWED. CATHODIC PROTECTION IS REQUIRED ON ALL WATER SERVICE PIPING AND SANITARY FORCEMAIN, INCLUDING ALL METALLIC FITTINGS, STAINLESS STEEL NUTS AND BOLTS WHICH ARE TO BE USED ON ALL FITTINGS AND JOINT RESTRAINTS.
- THE CONTRACTOR TO BACKFILL THE UNDERSIDE OF THE SANITARY FORCEMAIN AND SANITARY SEWER AND AREAS OF DISTURBED SOIL TO A MINIMUM OF 5.0m FOR THE WET WELL BACKFILL MATERIAL TO BE UNSHRINKABLE FILL 0.4MPa.
- 19. TRACER WIRE TO BE INSTALLED ON ALL NEW UNDERGROUND PIPING UNDER THIS CONTRACT.

TO ngineering ario, Canada Tel: 289.599.7755	CITY OF VAUGHAN KIRBY SEWAGE PUMPING STATION CIVIL PROPOSED SITE PLAN		
AUGHAN	CONSULTANT FILE NO. 19077	REGIONAL DRAWING NO.	
	CONTRACT NO. 19077–00	DRAWING NO. C-002 SHEET OF	



_							_		FIELD	REGIONAL	
									NOTES	ACCEPTED FOR CONSTRUCTION OF REGIONAL INFRASTRUCTURE	Richmond
þ									STAMP	REVIEWED FOR COMPLIANCE WITH REGIONAL STANDARDS ONLY.	
ľ	1 DEC NO. DA	2023 ATE	н.w. BY	ISSUED FOI	R TENDER REVISION	S	MANU	CAD	PROFESSION		
	DESIGN	J	.P.	CH'KD	H.W.	DATE			H. T. CHEN		
[DRAWN	L	.C.	CH'KD		DEC	2023		С	DIRECTOR	
	SCALE					REFEREN	ICES		December 19, 2023		
	1:	15	0						LINCE OF ONTA	MANAGER	·



LEGEND

× ^{297.52}

× 296.96	PROPOSED SPOT ELEVATION
× TW296.96	PROPOSED TOP O
× BW296.96	PROPOSED BOTTC OF WALL ELEVATIC
× TC296.96	PROPOSED TOP OF CURB ELEVATION
2.0%	PROPOSED SLOPE
\rightarrow	OVERLAND FLOW DIRECTION
	SWALE
	ENTRANCE GATE
·	PROPERTY LINE
oo	PROPERTY FENCE (1.8m TALL)
XXX.X	CONTOUR LINE (MAJOR)
<u>XXX.X</u>	CONTOUR LINE (MINOR)
	INFILTRATION TREND (SEE DETAIL ON C-00
	NEW ASPHALT PAVIN
d	NEW CONCRETE PAVERS
* * * * * * * * * * * * * * * *	SODDING
	RETANING WALL
	LIMIT OF DISTURBANCE
	EXISTING MAJOR CONTOUR LINE
	EXISTING MINOR CONTOUR LINE
	EXISTING DRAINAGE FEATURE
	EXISTING DITCH
$ \bigcirc \ \ \ \ \ \ \ \ \ \ \ \ \ \ \ \ \ \ $	EXISTING TREE
—WM —	EXISTING WATERMA
	EXISTING ELECTRIC/ LINE
C C C	EXISTING BELL / ROGERS CABLE LINE
GAS	EXISTING GASMAIN
	EXISTING GUARD RA
XX	EXISTING FENCE
— — BT— — — BT— —	EXISTING BELL CABL
——————————————————————————————————————	ABANDONED BELL CABLE

EXISTING ELEVATION
PROPOSED SPOT ELEVATION
PROPOSED TOP OF WALL ELEVATION
PROPOSED BOTTOM OF WALL ELEVATION
PROPOSED TOP OF CURB ELEVATION
PROPOSED SLOPE
OVERLAND FLOW DIRECTION

ERTY LINE ERTY FENCE ΓALL) OUR LINE OUR LINE

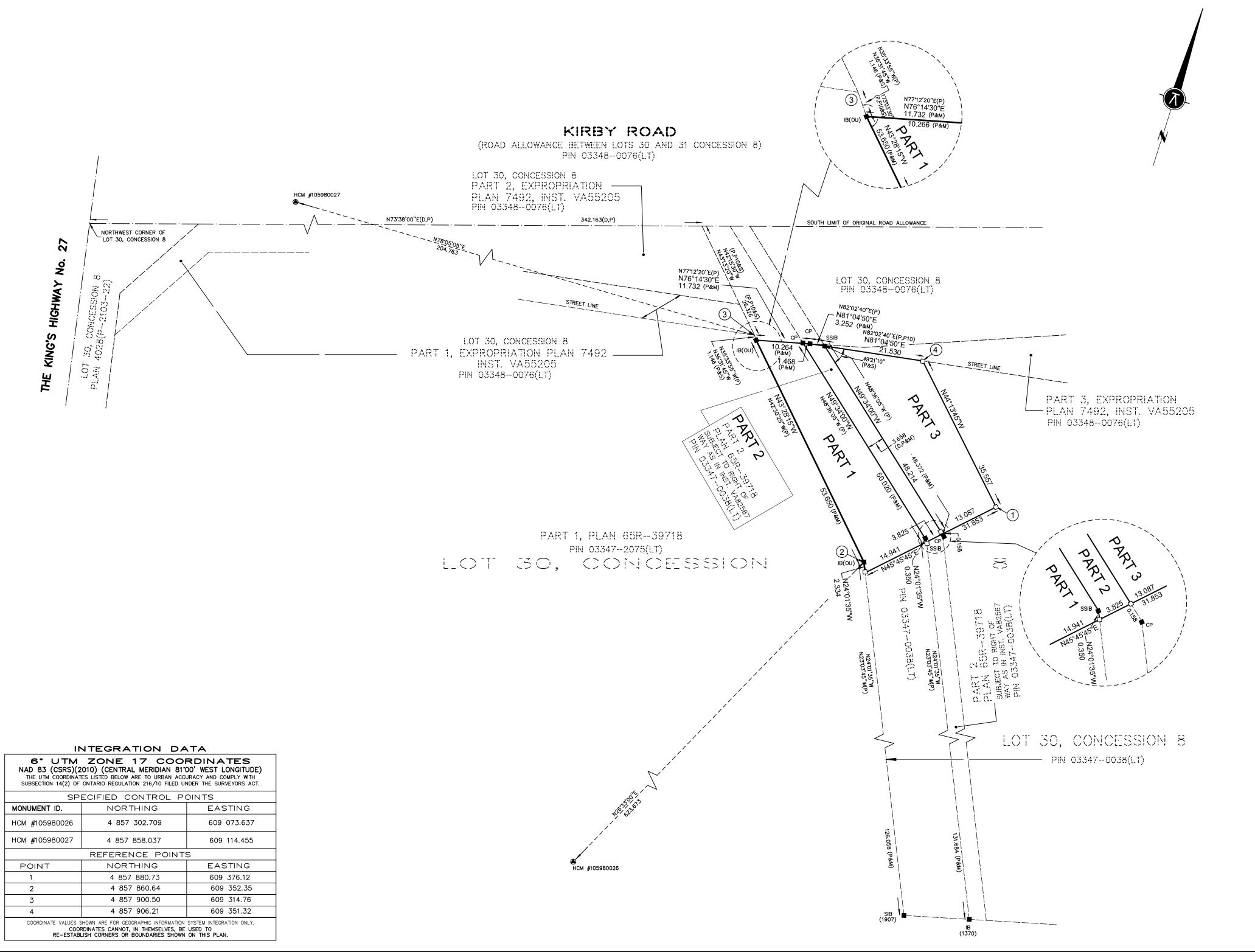
RATION TRENCH ETAIL ON C-006) SPHALT PAVING

NG WATERMAIN NG ELECTRICAL

NG GUARD RAIL

NG BELL CABLE ONED BELL

Dio, Canada Tel: 289.599.7755	CITY OF VAUGHAN KIRBY SEWAGE PUMPING STATION CIVIL GRADING PLAN				
AUGHAN	CONSULTANT FILE NO. 19077	REGIONAL DRAWING NO.			
	CONTRACT NO. 19077–00	DRAWING NO. C-003 SHEET OF			



THE UTM COORDINATES LISTED BELOW ARE TO URBAN ACCURACY AND COMPLY WITH SUBSECTION 14(2) OF ONTARIO REGULATION 216/10 FILED UNDER THE SURVEYORS ACT.					
SP	ECIFIED CONTROL PO	DINTS			
MONUMENT ID.	NORTHING	EASTING			
HCM #105980026	609 073.637				
HCM #105980027	609 114.455				
	REFERENCE POINTS				
POINT NORTHING EASTING					
1 4 857 880.73 609 376.					
2 4 857 860.64 609 3					
3 4 857 900.50 609 314.76					
4 4 857 906.21 609 351.32					
COORDINATE VALUES SHOWN ARE FOR GEOGRAPHIC INFORMATION SYSTEM INTEGRATION ONLY. COORDINATES CANNOT, IN THEMSELVES, BE USED TO RE-ESTABLISH CORNERS OR BOUNDARIES SHOWN ON THIS PLAN.					

			-		
	IRE THIS PLAN TO THE LAND TITLES		F	LAN 65R-	-
			RE	CEIVED AND DEPOS	SITED
₽₽₽₽		2024	<u>م</u>	ΛТЕ	2024
DAIL		, 2024		···E	, 2024
	STUART M. MC	ORE		PRESENTATIVE FOR LA	
	ONTARIO LAND SUF			E LAND TITLES DIVISIO 0.65)	ON OF YORK REGION
PART	LOT	CONCESSI		PIN	AREA (m²)
1	PART OF LOT 30	8		PART OF PIN 03347–0038(LT)	612.1 181.4
3 ART 2	- SUBJECT TO RI	 GHT OF WAY AS	S IN		626.5
	OF SURVEY				
	RT OF L				
	ICESSION		ΉΔN	I, COUNTY OF `	(ORK)
	Y OF VA			, JUUNII UI	
	NAL MUNICIF		• •	RK	
	1:500	0 20		30 40n	n
KR	CMAR SURVEY	DRS LTD.	202	24	
	C: DISTANCES ANI	COORDINATES	SHC	WN HEREON ARE I	N METRES
				BY DIVIDING BY 0.	
EARII	NG				
NTROL	MONUMENTS No.	105980026 ANI	D No	DERIVED FROM HO . 105980027, AND M ZONE 17 CENTR	ARE
RIDIAN	I 81'00' WEST LON	GITUDE. (NAD 8	33 (C		
NVERT	ED TO GRID DISTA			ANCES AND CAN B NG BY A COMBINED	
EGEI	of 0. 0.999723. ND				
	DENOTES SURVE DENOTES SURVE				
онсм IB	DENOTES HORIZO DENOTES STAND	ONTAL CONTROL ARD IRON BAR	. MOI	NUMENT	
SIB } P	DENOTES SHORT DENOTES IRON E DENOTES CONCR	BAR	N B	٩K	
M) 5)	DENOTES MEASU DENOTES SET	RED			
WIT) D)	DENOTES WITNES DENOTES INSTRU	JMENT VA48848	1		
⊃) ⊃10)	DENOTES PLAN DENOTES EXPRO		749	2	
					10
APP PLAN		OTATION FO		AD83 CSRS 20 ⁻ ROTATION ANGL	
D,P,P1	0 ASTRONOMIC	2		-00 ° 57'50"	
	EYOR'S CERT	IFICATE			
THIS S				IN ACCORDANCE	
AND 1	THE REGULATIONS	MADE UNDER T	HEM.	ND THE LAND TITLE	
THE S	SURVEY WAS COMF	LETED ON THE		DAY OF	, 2024
ATE	,	2024			
		-		STUART M. MOOF ONTARIO LAND SURVE	
				ATES TO AOLS IMBER V-60239	
	PAL ADDRESS: No.				
IELD:				·····	0B NO: 01-192
1137	Centre Street Thornhill	ON L4J 3M6	905.73	2/Jan/2024 WORK 0F 38.0053 F 905.738.92 otectYourBounda	21 www.krcmar.ca
		·····			
		K	┢	RCM	ΛR

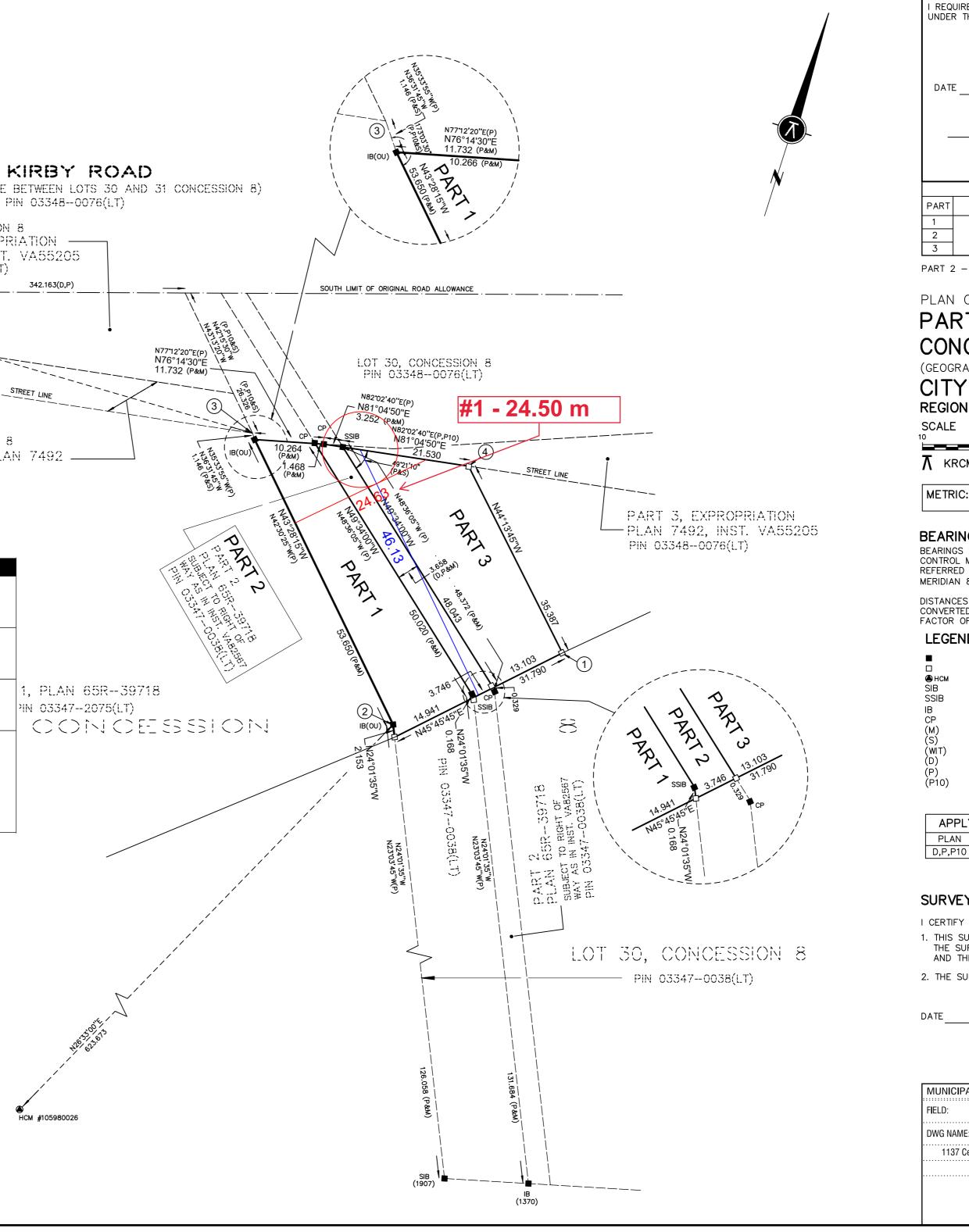
DĽ CO FΑ

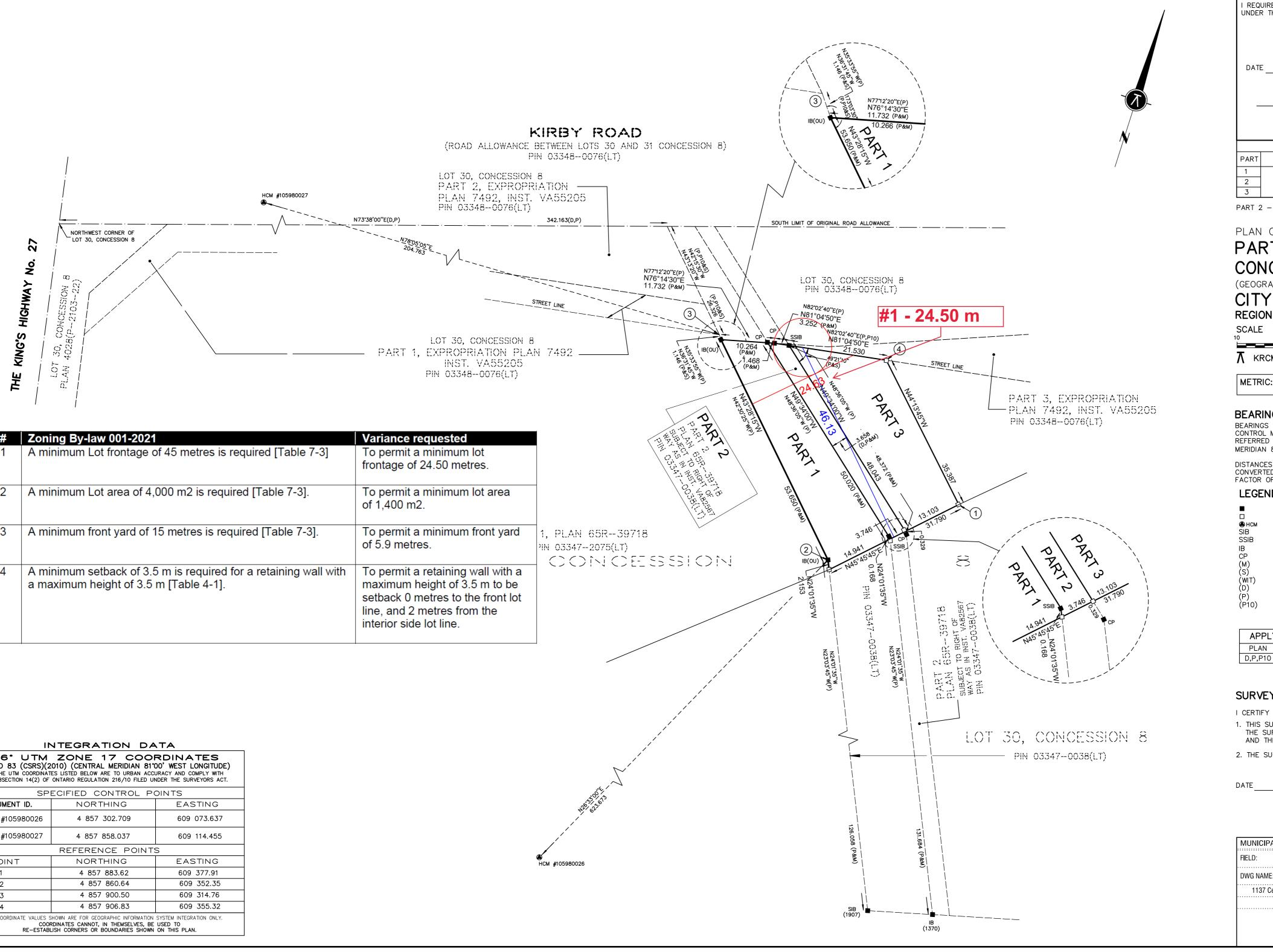
		SURVEY MONUMENT F
	DENOTES	SURVEY MONUMENT F
🕘 НСМ	DENOTES	HORIZONTAL CONTROL
SIB	DENOTES	STANDARD IRON BAR
SSIB	DENOTES	SHORT STANDARD IR
IB	DENOTES	IRON BAR
CP	DENOTES	CONCRETE PIN
(M)	DENOTES	MEASURED
(S)	DENOTES	SET
(ŴT)	DENOTES	WITNESS
(D)	DENOTES	INSTRUMENT VA48848
(P)	DENOTES	PLAN 65R-39718
(P10)	DENOTES	EXPROPRIATION PLAN
• /		

APPLY	BEARING ROTATION FOR
PLAN	ORIGINAL BEARING REFEREN
D,P,P10	ASTRONOMIC

S

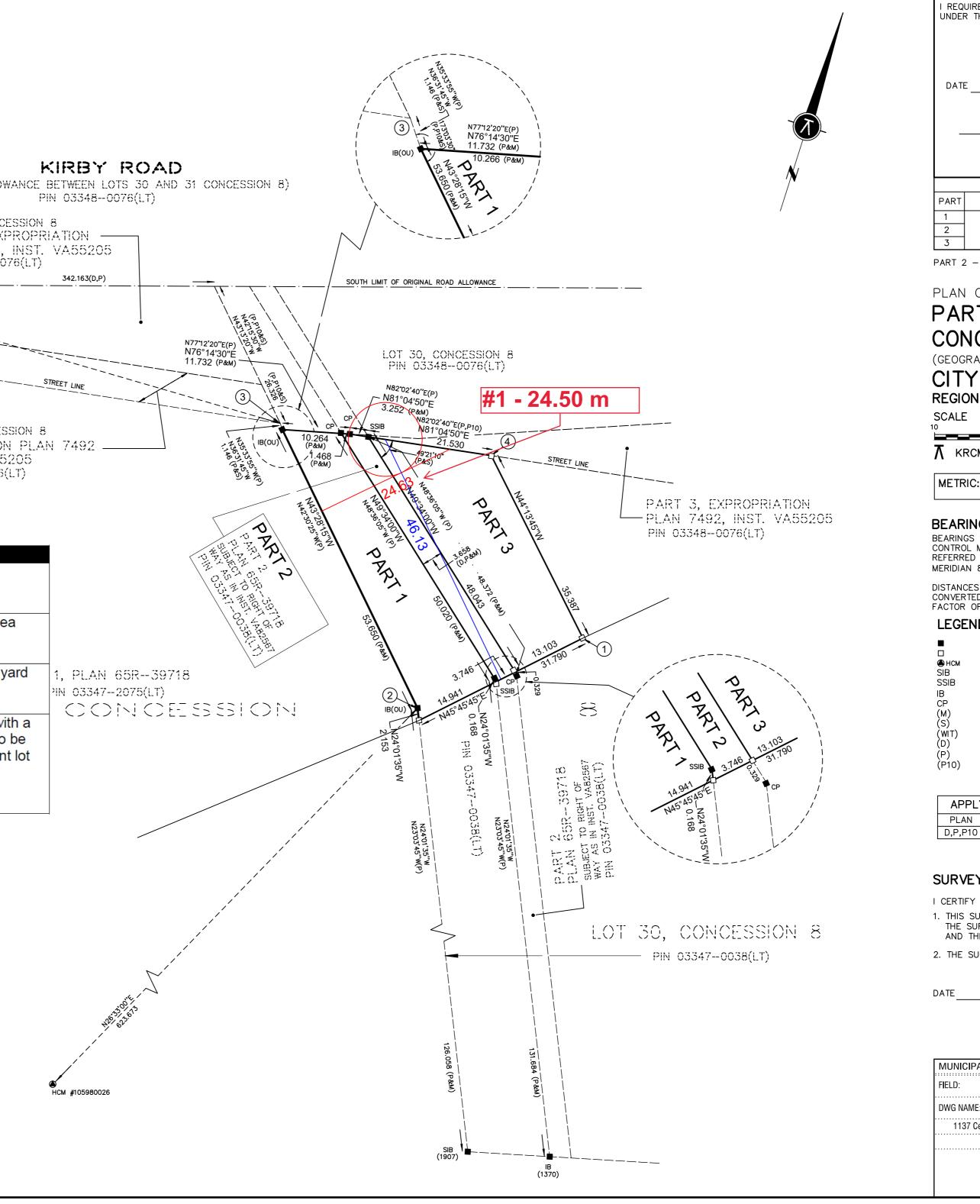
	50	Divinoon		1.714
MUNICIPAL A	DDRESS:	No.		
FIELD:		DRAWN:	D.F	:
DWG NAME:	01-192R	P04 PLO	t info:	(
1137 Centre	Street Tho	rnhill ON	L4J 3M6	
PL/	AN AVA	AILABLE	E AT v	vw





#	Zoning By-law 001-2021	Variance requested	10
1	A minimum Lot frontage of 45 metres is required [Table 7-3]	To permit a minimum lot frontage of 24.50 metres.	
2	A minimum Lot area of 4,000 m2 is required [Table 7-3].	To permit a minimum lot area of 1,400 m2.	
3	A minimum front yard of 15 metres is required [Table 7-3].	To permit a minimum front yard of 5.9 metres.	- 1, PLAN 65R39718 ² N 033472075(LT) CCCCNSCEESS
4	A minimum setback of 3.5 m is required for a retaining wall with a maximum height of 3.5 m [Table 4-1].	To permit a retaining wall with a maximum height of 3.5 m to be setback 0 metres to the front lot line, and 2 metres from the interior side lot line.	

INTEGRATION DATA				
6° UTM ZONE 17 COORDINATES NAD 83 (CSRS)(2010) (CENTRAL MERIDIAN 81°00' WEST LONGITUDE) THE UTM COORDINATES LISTED BELOW ARE TO URBAN ACCURACY AND COMPLY WITH SUBSECTION 14(2) OF ONTARIO REGULATION 216/10 FILED UNDER THE SURVEYORS ACT.				
SP	ECIFIED CONTROL PO	OINTS		
MONUMENT ID.	NORTHING	EASTING		
HCM #105980026	4 857 302.709 609 073.637			
HCM #105980027	4 857 858.037	609 114.455		
	REFERENCE POINTS			
POINT NORTHING EASTING				
1 4 857 883.62 6		609 377.91		
2	4 857 860.64	609 352.35		
3 4 857 900.50 609 314.76		609 314.76		
4 4 857 906.83 609 355.32				
COORDINATE VALUES SHOWN ARE FOR GEOGRAPHIC INFORMATION SYSTEM INTEGRATION ONLY. COORDINATES CANNOT, IN THEMSELVES, BE USED TO RE-ESTABLISH CORNERS OR BOUNDARIES SHOWN ON THIS PLAN.				



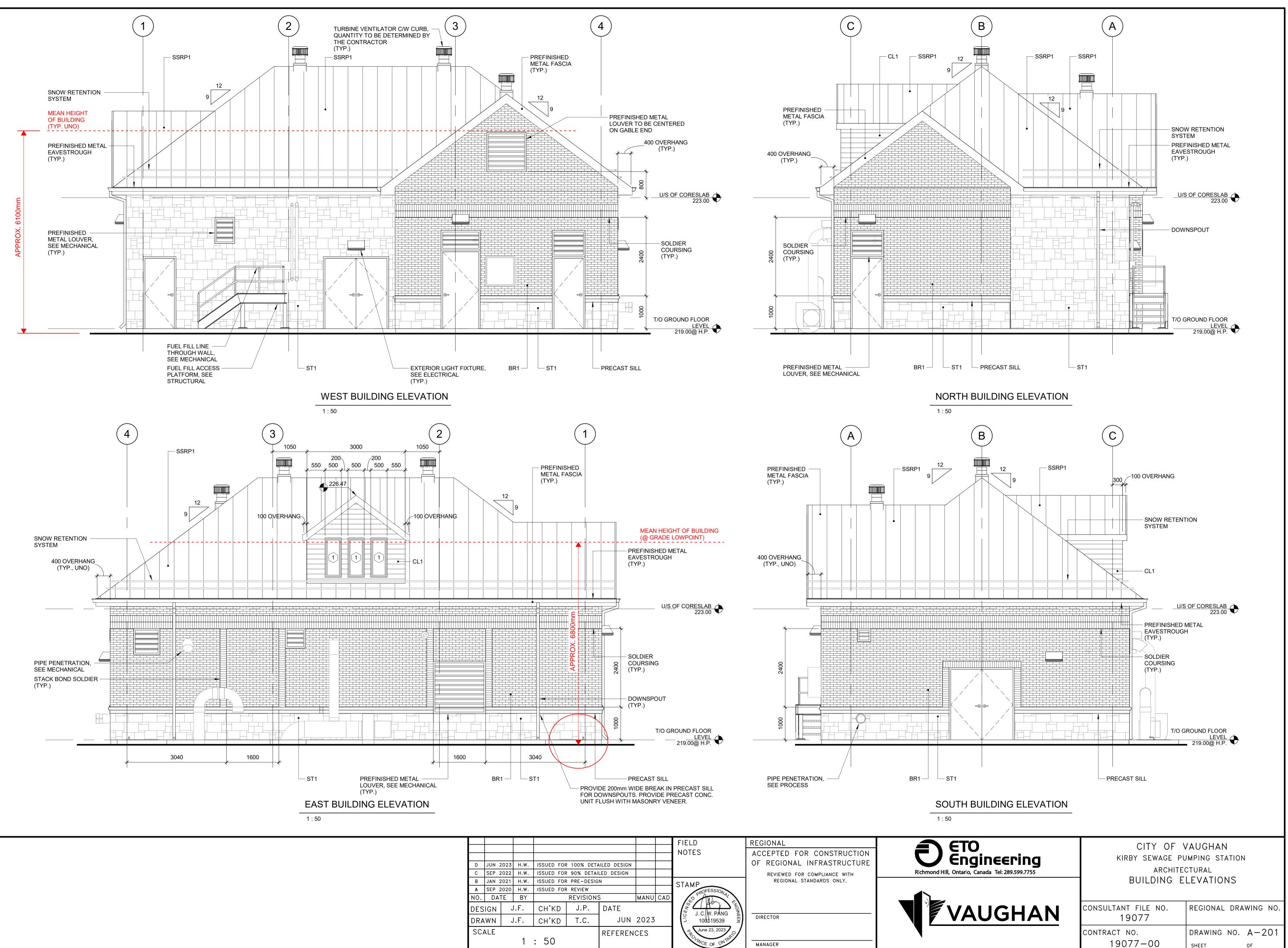
REQUIRE THIS PLAN TO BE JNDER THE LAND TITLES AC		F	LAN 65R-	-
		RE	CEIVED AND DEPOSI	TED
DATE	, 2024	DA	TE	, 2024
	, 2027			, 2024
STUART M. MOOR ONTARIO LAND SURVEY	_	TH	PRESENTATIVE FOR LAI E LAND TITLES DIVISIO D.65)	
	SCHE	DL	LE	
PART LOT	CONCESSI	NC	PIN	AREA (m²) 609.5
2 PART OF LOT 30	8		PART OF PIN 03347-0038(LT)	180.7 624.3
ART 2 - SUBJECT TO RIGH	T OF WAY AS	S IN	INST. VA82567	
LAN OF SURVEY O ART OF LC ONCESSION EOGRAPHIC TOWNSHIP CITY OF VAU EGIONAL MUNICIPA CALE 1:500 0 10	T 30 8 OF VAUG JGHA	Ν		ORK)
KRCMAR SURVEYOR	S LTD.	202	<u>2</u> 4	
IETRIC: DISTANCES AND C AND CAN BE CON			WN HEREON ARE IN BY DIVIDING BY 0.3	
EARING ARINGS SHOWN HEREON AR INTROL MONUMENTS No. 10 FERRED TO THE 6° UTM CC IRIDIAN 81°00' WEST LONGIT	5980026 ANI ORDINATE SY	D NO (STEN	. 105980027, AND / /, ZONE 17, CENTR/	ARE
STANCES SHOWN HEREON ARE GROUND DISTANCES AND CAN BE INVERTED TO GRID DISTANCES BY MULTIPLYING BY A COMBINED SCALE CTOR OF 0. 0.999723. EGEND				
DENOTES SURVEY MONUMENT FOUND DENOTES SURVEY MONUMENT PLANTED DENOTES SURVEY MONUMENT PLANTED DENOTES HORIZONTAL CONTROL MONUMENT B DENOTES STANDARD IRON BAR SIB DENOTES SHORT STANDARD IRON BAR DENOTES IRON BAR P DENOTES CONCRETE PIN (A) DENOTES MEASURED S) DENOTES SET WIT) DENOTES WITNESS D) DENOTES INSTRUMENT VA48848 P) DENOTES PLAN 65R-39718 P10) DENOTES EXPROPRIATION PLAN 7492				
APPLY BEARING ROT PLAN ORIGINAL BEARI D,P,P10 ASTRONOMIC			AD83 CSRS 201 ROTATION ANGLE -00*57'50"	
URVEYOR'S CERTIF CERTIFY THAT: THIS SURVEY AND PLAN A THE SURVEYS ACT, THE SU AND THE REGULATIONS MA THE SURVEY WAS COMPLE	RE CORRECT JRVEYORS AG DE UNDER T	CT AI HEM.	ND THE LAND TITLES	5 ACT
. TE , 202	24 _			
			STUART M. MOOR ONTARIO LAND SURVEY	_
SUBMISS			ATES TO AOLS MBER V-60239	
IUNICIPAL ADDRESS: No.	D.F.			3 NO: 01-192
WG NAME: 01-192RP04 PLOT INFO: 13:48 08/Jan/2024 WORK ORDER NO: 39092 1137 Centre Street Thornhill ON L4J 3M6 905.738.0053 F 905.738.9221 www.krcmar.ca PLAN AVAILABLE AT www.ProtectYourBoundaries.ca				
	Κ	F	RCM	ΤR

		SURVEY MONUMENT F
	DENOTES	SURVEY MONUMENT P
🕘 НСМ	DENOTES	HORIZONTAL CONTROL
SIB	DENOTES	STANDARD IRON BAR
SSIB	DENOTES	SHORT STANDARD IRC
IB	DENOTES	IRON BAR
CP	DENOTES	CONCRETE PIN
(M)	DENOTES	MEASURED
(S)	DENOTES	SET
ÌΨ́Τ)	DENOTES	WITNESS
(D)	DENOTES	INSTRUMENT VA48848
(P)	DENOTES	PLAN 65R-39718
(P10)	DENOTES	EXPROPRIATION PLAN

APPLY	BEARING ROTATION FOR
PLAN	ORIGINAL BEARING REFERENC
D,P,P10	ASTRONOMIC

MUNICIPAL ADD	RESS: No.			
FIELD:	DRAV		D.F.	
DWG NAME: 0	1-192RP04	PLOT INF	0:	1
1137 Centre Stre	et Thornhill	ON L4J	3M6	(
PLAN	AVAILA	BLE A	Τwv	٧N





APON S	
. C. W. PANG	DIRECTO
June 23, 2023	

MANAGER

SHEET

OF

SCHEDULE B: COMMENTS FROM AGENCIES, BUILDING STANDARDS & DEVELOPMENT PLANNING

Department / Agency *Comments Received	Conditions Required		Nature of Comments
Building Standards (Zoning) *See Schedule B	Yes 🗆	No 🖂	General Comments
Development Planning	Yes 🗆	No 🗆	Application Under Review
Alectra	Yes 🗆	No 🖂	General Comments
Region of York	Yes 🗆	No 🖂	General Comments
TRCA	Yes 🖂	No 🗆	General Comments w/Conditions



Date:January 9th 2024Attention:Christine VigneaultRE:Request for CommentsFile No.:A177-23Related Files:

Applicant Malone Given Parsons Ltd.

Location 5841 Kirby Road



COMMENTS:

х

We have reviewed the proposed Variance Application and have no comments or objections to its approval.

We have reviewed the proposed Variance Application and have no objections to its approval, subject to the following comments (attached below).

We have reviewed the proposed Variance Application and have the following concerns (attached below).

Alectra Utilities (formerly PowerStream) has received and reviewed the proposed Variance Application. This review, however, does not imply any approval of the project or plan.

All proposed billboards, signs, and other structures associated with the project or plan must maintain minimum clearances to the existing overhead or underground electrical distribution system as specified by the applicable standards, codes and acts referenced.

In the event that construction commences, and the clearance between any component of the work/structure and the adjacent existing overhead and underground electrical distribution system violates the Occupational Health and Safety Act, the customer will be responsible for 100% of the costs associated with Alectra making the work area safe. All construction work will be required to stop until the safe limits of approach can be established.

In the event construction is completed, and the clearance between the constructed structure and the adjacent existing overhead and underground electrical distribution system violates the any of applicable standards, acts or codes referenced, the customer will be responsible for 100% of Alectra's cost for any relocation work.

References:

- Ontario Electrical Safety Code, latest edition (Clearance of Conductors from Buildings)
- Ontario Health and Safety Act, latest edition (Construction Protection)
- Ontario Building Code, latest edition (Clearance to Buildings)
- PowerStream (Construction Standard 03-1, 03-4), attached
- Canadian Standards Association, latest edition (Basic Clearances)

If more information is required, please contact either of the following:

Mr. Stephen Cranley, C.E.T Supervisor, Distribution Design, ICI & Layouts (North) *Phone*: 1-877-963-6900 ext. 31297

E-mail: <u>stephen.cranley@alectrautilities.com</u>

Mitchell Penner

Supervisor, Distribution Design-Subdivisions *Phone*: 416-302-6215

Email: Mitchell.Penner@alectrautilities.com



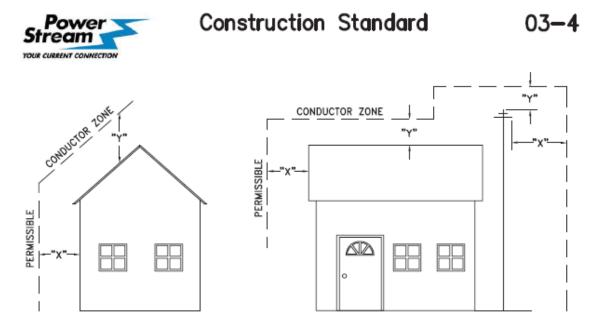
Stream Construction Standard 03-1

TOUR CORRENT CONNECTION				
		SYSTEM	VOLTAGE	
LOCATION OF WIRES, CABLES OR CONDUCTORS	SPAN GUYS AND COMMUNICATIONS WIRES		4.16/2.4kV TO 27.6/16kV (SEE NOTE 1)	44kV
	MINIMUM VERTICAL CLEARANCES (SEE NOTE 2)			
OVER OR ALONGSIDE ROADS, DRIVEWAYS OR LANDS ACCESSIBLE TO <u>VEHICLES</u>	442cm	442cm	480cm	520cm
OVER GROUND ACCESSIBLE TO <u>PEDESTRIANS</u> AND <u>BICYCLES</u> ONLY	250cm	310cm	340cm	370cm
ABOVE TOP OF RAIL AT RAILWAY CROSSINGS	730cm	730cm	760cm	810cm
± GRA + 0.3		ARANCE COM ARANCE COM ARANCE (FROM ABO	DVE TABLE)	DNVERSION TABLE ETRIC IMPERIAL (APPROX) 10cm 27'-0" 60cm 25'-4"
NOTES: 1. THE MULTIGROUNDED SYSTEM NEUTRAL HAS THE SAME CLEARANCE AS THE 600V SYSTEM. 520cm 17 480cm 16 442cm 15			20cm 17'-4" 180cm 16'-0" 142cm 15'-5"	
CONDITIONS. 310cm 10'-4"			540cm 11'-4" 510cm 10'-4"	
3. REFER TO CSA STANDARD C22.3 No.1, ANNEX D FOR LOCAL SNOW DEPTH VALUES.				
4. ALL CLEARANCES ARE IN ACCORDANCE TO CSA STANDARD C22.3. REFERENCES SAGS AND TENSIONS SECTION				
MINIMUM VERTICAL CLEARANCES OF WIRES, CABLES AND CONDUCTORS ABOVE GROUND OR RAILS			This construction S	te of Approval standard meets the safety tion 4 of Regulation 22/04 <u>2012-JAN-09</u> Date

ORIGINAL ISSUE DATE: 2010-DEC-24 REVISION NO: R1 REVISION DATE: 2012-JAN-09

P.Eng. Approval By:

Joe Crozier



VOLTAGE	MINIMUM HORIZONTAL CLEARNACE UNDER MAXIMUM SWING CONDITIONS DIMENSION "X" (SEE NOTES 1, 3 & 4)	MINIMUM VERTICAL CLEARANCE UNDER MAXIMUM DESIGN SAG CONDITIONS DIMENSION "Y" (SEE NOTES 1, 2, 4 & 5)
0-600V AND NEUTRAL	100cm	250cm
4.16/2.4 TO 44kV	300cm	480cm

- NOTES UNDER NO CIRCUMSTANCES SHALL A CONDUCTOR BE PERMITTED TO PENETRATE THE ENVELOPE SHOWN BY THE DOTTED LINE. 1.
- 2 THE VERTICAL CLEARANCES ARE UNDER CONDITIONS OF MAXIMUM DESIGN SAG.
- THE HORIZONTAL CLEARANCES ARE UNDER CONDITIONS OF MAXIMUM SWING. WHERE THE CONDUCTOR SWING IS NOT KNOWN A HORIZONTAL CLEARANCE OF 480CM SHALL BE USED. 3.
- BUILDINGS THAT EXCEED 3 STOREYS OR 15M IN HEIGHT, THE MINIMUM HORIZONTAL CLEARANCE OF THE SECONDARY CONDUCTORS SHOULD BE INCREASED TO 300cm WHERE IT IS NECESSARY TO ALLOW FOR THE RAISING OF LADDERS BY LOCAL FIRE DEPARTMENTS. 4.
- IN SITUATIONS SUCH AS MULTI-LEVEL GARAGES, WHERE ROOFS ARE NORMALLY USED BY PERSONS AND VEHICLES, THE VERTICAL CLEARANCES OF POWERSTREAM STANDARD 03-1 SHALL APPLY. 5.
- DISTRIBUTION LINES CONSTRUCTED NEAR BUILDINGS SHALL BE BUILT TO AVOID OVERHANG WHEREVER POSSIBLE. WHERE LINES MUST BE CONSTRUCTED OVER OR ADJACENT TO BUILDINGS THE APPLICABLE HORIZONTAL AND VERTICAL CLEARANCES SHALL BE AT CONDITIONS OF MAXIMUM CONDUCTOR SWING AND MAXIMUM SAG. THE ABOVE CLEARANCES ARE DESIGNED TO PREVENT PERSONS ON OR IN BUILDINGS AS WELL AS EXTERNAL MACHINERY USED IN CONJUCTION WITH A BUILDING TO COME IN CONTACT WITH CONDUCTORS. EFFORTS SHOULD BE MADE TO INCREASE THESE CLEARANCES WHERE POSSIBLE 6. POSSIBLE.
- 7. ALL CLEARANCES ARE IN ACCORDANCE TO CSA C22.3 NO.1-06 (TABLE-9).

MINIMUM VERTICAL & HORIZONTAL CLEARANCES OF CONDUCTORS FROM BUILDINGS OR OTHER PERMANENT STRUCTURES (CONDUCTORS NOT ATTACHED TO BUILDINGS)

ORIGINAL ISSUE DATE: 2010-MAY-05 REVISION NO: REVISION DATE: PErsystem Flanding and Standards/Standard Design/FowerStream Standards/PowerStream Standards working folder/Section 2/3-4/0/WG 03-4 R0 May 5, 2010 Adde POF

CONVERS	ON TABLE	
METRIC	IMPERIAL (APPROX)	
480cm	16'-0"	
300cm	10'-0"	
250cm	8'-4"	
100cm	3'-4"	

Certificate of Approval This construction Standard meets the safety requirements of Section 4 of Regulation 22/04 Debbie Dadwani, P.Eng. 2010-MAY-05 Nam Date P.Eng. Approval By: D. Dadwani

/5/2010 8:22502 AM.



То:	Committee of Adjustment	
From:	Lindsay Haviland, Building Standards Department	
Date:	January 11, 2024	
Applicant:	Malone Given Parsons Ltd.	
Location:	5841 Kirby Road CONC 8 Part of Lot 30	
File No.(s):	A177/23	

Zoning Classification:

The subject lands are zoned RE – Estate Residential Zone (Established Neighbourhood) under Zoning By-law 001-2021, as amended.

#	Zoning By-law 001-2021	Variance requested
1	A minimum Lot frontage of 45 metres is required [Table 7-3]	To permit a minimum lot frontage of 24.50 metres.
2	A minimum Lot area of 4,000 m2 is required [Table 7-3].	To permit a minimum lot area of 1,400 m2.
3	A minimum front yard of 15 metres is required [Table 7-3].	To permit a minimum front yard of 5.9 metres.
4	A minimum setback of 3.5 m is required for a retaining wall with a maximum height of 3.5 m [Table 4-1].	To permit a retaining wall with a maximum height of 3.5 m to be setback 0 metres to the front lot line, and 2 metres from the interior side lot line.

Staff Comments:

Stop Work Order(s) and Order(s) to Comply:

There are no outstanding Orders on file

Building Permit(s) Issued:

Building Permit No. 23-103443 for Single Use (Industrial) - New, Issue Date: (Not Yet Issued)

Other Comments:

Ger	General Comments				
1	The applicant shall be advised that additional variances may be required upon review of detailed drawing for building permit/site plan approval.				
2	The subject lands may be subject to Ontario Regulation 166/06 (TRCA - Toronto and Region Conservation Authority.				
3	The subject lands are located within the Greenbelt.				

Conditions of Approval:

If the committee finds merit in the application, the following conditions of approval are recommended.

- 1. The proposed new lot shall be created under the associated Draft Plan of Subdivision 19T-22V006, and the subdivision shall be approved.
- * Comments are based on the review of documentation supplied with this application.



February 1, 2024

CFN 70450.02 X-Ref: 67834, 61792

SENT BY E-MAIL: Christine.Vigneault@vaughan.ca

Christine Vigneault Secretary Treasurer Committee of Adjustment City of Vaughan 2141 Major Mackenzie Drive Vaughan, Ontario L6A 1T1

Dear Christine:

Re: Minor Variance Application A177/23 Concession 8, Part Lot 30 5841 Kirby Road City of Vaughan, Region of York Owner: Alessandro Vitaro c/o Copper Kirby Developments Limited & East Kleinburg Developments Inc./ 1045501 Ontario Limited Agent: Malone Givens Parsons Ltd.

This letter acknowledges receipt of the above-noted application circulated by the City of Vaughan. The materials were received by Toronto and Region Conservation Authority (TRCA) on January 4, 2024. TRCA staff have reviewed the application and offer the following comments for the consideration of the Committee of Adjustment.

Purpose of the Application

It is our understanding that the purpose of the above noted application is to request the following variances under By-Law 001-2021:

By-Law 001-2021:

- To permit a minimum lot frontage of 26.27 metres, whereas a minimum lot frontage of 45 metres is required.
- To permit a minimum lot area of 1,504 sq. m., whereas a minimum lot area of 4,000 sq. m. is required.
- To permit a minimum front yard of 5.9 metres, whereas a minimum front yard of 15 metres is required.
- To permit a retaining wall with a maximum height of 3.5 metres to be setback 0 metres from the front lot line and 2 metres from the interior side lot line, whereas a minimum setback of 3.5 metres is required for a retaining wall with a maximum height of 3.5 metres.

The noted variance is being requested to facilitate the construction of a sanitary pumping station.

Ontario Regulation 166/06

A portion of the subject lands are located within TRCA's Regulated Area due to a valley corridor associated with a tributary of the Humber River. In accordance with Ontario Regulation 166/06 (Regulation of Development, Interference with Wetlands and Alterations to Shorelines and Watercourses), development, interference or alteration may be permitted in the Regulated Area where it can be demonstrated to TRCA's satisfaction that the control of flooding, erosion, dynamic beaches, pollution, or the conservation of land will not be affected.

Background

The subject property is located within the Block 55 West planning area. TRCA staff were involved in the review of the Block 55 West Block Plan / Master Environmental Servicing Plan (MESP) and are currently reviewing associated Draft Plan of Subdivision and Zoning By-Law Amendment applications for properties within the Block.

TRCA staff are also currently reviewing an Ontario Regulation 166/06 permit application (CFN 67834) to facilitate the construction of the sanitary pumping station.

Application-Specific Comments

Based on a review of the materials submitted as a part of this minor variance application, TRCA staff have no objection to the requested variances. As noted above, staff are currently working with the proponent and their consultants to review technical aspects of the development through a permit application. TRCA's recommendation of no objection to the approval of this minor variance application does not include clearance and/or approval for the technical issues related to the TRCA permit application that is currently under review.

<u>Fees</u>

By copy of this letter, the applicant is advised that the TRCA has implemented a fee schedule for our planning application review services. This application is subject to a \$1250.00 (Minor Variance – Industrial/Commercial/Subdivision/Institutional - Minor) review fee. The applicant is responsible for fee payment and should forward the application fee to this office as soon as possible.

Recommendations

Based on the comments noted above, TRCA has **no objection** to the approval of Minor Variance Application A177.23 subject to the following conditions:

- 1. That the applicant provides the required fee amount of \$1250.00 payable to the Toronto and Region Conservation Authority.
- 2. That the applicant obtains a permit for the proposed works pursuant to Ontario Regulation 166/06.

We trust these comments are of assistance. Should you have any questions, please contact me at 437-880-2129 or at Kristen.regier@trca.ca

Sincerely,

Kristen Řegier Planner Development Planning and Permits

KR/sb

Prabhdeep Kaur

From:	Development Services < developmentservices@york.ca>
Sent:	Tuesday, February 13, 2024 1:06 PM
То:	Pravina Attwala
Cc:	Committee of Adjustment
Subject:	[External] RE: A177/23 (5841 KIRBY ROAD) - REQUEST FOR COMMENTS, CITY OF VAUGHAN

CAUTION! This is an external email. Verify the sender's email address and carefully examine any links or attachments before clicking. If you believe this may be a phishing email, please use the Phish Alert Button.

Hi Pravina,

The Regional Municipality of York has completed its review of the minor variance application – A177/23 (5841 KIRBY ROAD) and has no comment.

Please provide us with a digital copy of the notice of decision for our records.

Many thanks,

Our working hours may be different. Please do not feel obligated to reply outside of your scheduled working hours. Let's work together to help foster healthy work-life boundaries.

Niranjan Rajevan, M.Pl. | Associate Planner, Development Services, Planning and Economic Development, Corporate Services

The Regional Municipality of York | 17250 Yonge Street | Newmarket, ON L3Y 6Z1 1-877-464-9675 ext. 71521 | <u>niranjan.rajevan@york.ca</u> | <u>www.york.ca</u>

Our Values: Integrity, Commitment, Accountability, Respect, Excellence



Our Mission: Working together to serve our thriving communities - today and tomorrow

Please consider the environment before printing this email.

SCHEDULE C: PUBLIC & APPLICANT CORRESPONDENCE				
Correspondence Type	Name	Address	Date Received (mm/dd/yyyy)	Summary
Applicant	Steven McIntyre	5841 Kirkby Road	09/29/2023	Application Cover Letter
Applicant	Steven McIntyre	5841 Kirkby Road		Presentation to Committee



Steven McIntyre 905 513 0170 x122 smcintyre@mgp.ca

MGP File: 19-2816

January 9, 2024

City of Vaughan 2141 Major Mackenzie Drive Vaughan, ON L6A 1T1

via email: pravina.attwala@vaughan.ca

Attention: Ms. Pravina Attwala Assistant Secretary Treasurer, Committee of Adjustment

Dear Ms. Attwala:

RE: Copper Creek Pumping Station Minor Variance Application, 5841 Kirby Road City of Vaughan File # A177/23 Response to Zoning Review

On behalf of Alessandro Vitaro c/o Copper Kirby Developments Limited & East Kleinburg Developments Inc./1045501 Ontario Limited, Malone Given Parsons Ltd. is resubmitting materials in support of the Copper Creek Pumping Station Block Minor Variance Application for 5841 Kirby Road in the City of Vaughan.

Ms. Lindsay Haviland of the Building Standards Department provided additional comments on the Minor Variance Application on January 4, 2024. Since that time, there have been email correspondences between myself and City staff regarding changes made to the proposed pumping station block boundaries, which has resulted in changes being required to the requested variances.

In the latest Site Plan drawing submitted in December 2023, the eastern property limit was shifted approximately 3.3 m west and the southern property limit was shifted approximately 0.6 m south, from the property limits shown in the Site Plan drawing included within the initial submission.

As a result, we are proposing the following revisions to the variances included in the January 4th, 2024 comments. Changes are shown below in red.

#	Zoning By-law 001-2021	Variance requested
1	A minimum Lot frontage of 45 metres is required [Table 7-3]	To permit a minimum lot
		frontage of 26.27 24.50
		metres.
2	A minimum Lot area of 4,000 m2 is required [Table 7-3].	To permit a minimum lot area
		of 1,504 1,400 m2.
3	A minimum front yard of 15 metres is required [Table 7-3].	To permit a minimum front
		yard of 5.9 metres.

#	Zoning By-law 001-2021	Variance requested
4	A minimum setback of 3.5 m is required for a retaining wall with a maximum height of 3.5 m [Table 4-1].	To permit a retaining wall with a maximum height of 3.5 m to be setback 0 metres to the front lot line, and 2 metres from the interior side lot line.

As was discussed, the following materials are being resubmitted:

- A Plans Package which includes:
 - The December 2023 submitted Site Plan with variances identified;
 - A revised Survey Sketch with the lot depth and frontage calculations identified, along with the variances identified; and,
 - Elevations of the proposed Pumping Station with the mean building height identified. This document has not changed from what has been previously submitted.
- A revised Surveyor's Certificate.

We trust that you will find this submission sufficient and respectfully request to be scheduled on the next available Committee of Adjustment agenda. Please do not hesitate to contact the undersigned if you have any questions.

Yours very truly, Malone Given Parsons Ltd.

Steven Meintger

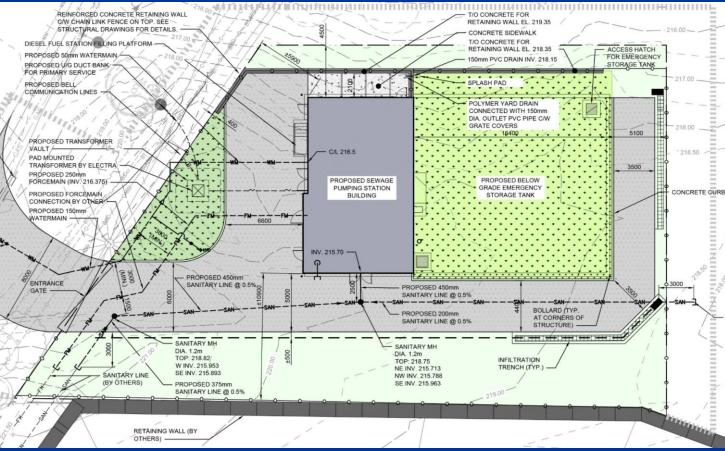
Steven McIntyre, MCIP, RPP

Cc. Christine Vigneault, City of Vaughan Lindsay Haviland, City of Vaughan Aaron Hershoff, TACC Alessandro Vitaro Rosemarie Humphries, Humphries Planning Joan MacIntyre, Malone Given Parsons

Minor Variance Application (A177/23)

Block 55NW Block Plan Area 5841 Kirby Road – Pumping Station

Agenda Item 6.5



March 14th 2024 Committee of Adjustment Hearing

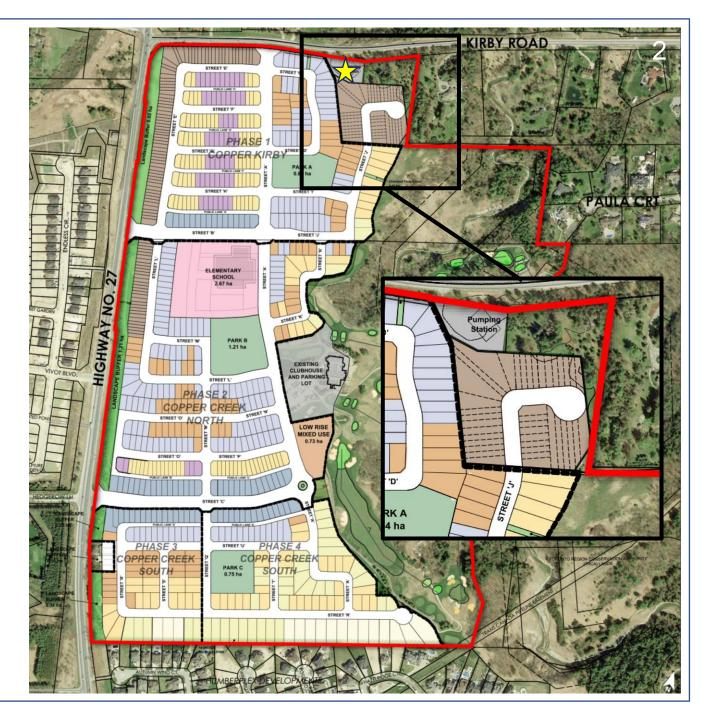


5841 Kirby Road

Site History

- Within Block 55 NW, approved by Council on September 26, 2023
- Shown as "Pumping Station" on approved Block Plan
- Remainder of property is planned for future development, no development applications currently submitted
- Adjacent Phase 1 Draft Plan of Subdivision and Zoning approved on December 12, 2023
- Phases 2-4 under review by the City

Malone Given Parsons.

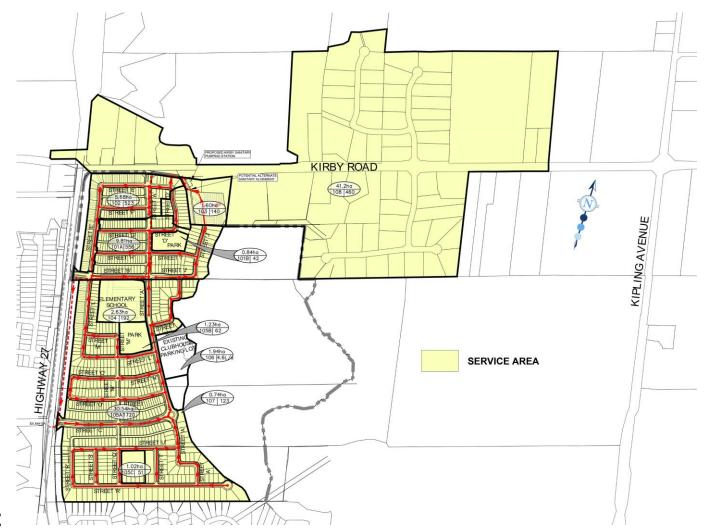


5841 Kirby Road Minor Variance

- Pumping Station planned in this area by the City since 2012
- Site shifted west outside of valley features
- Station will service new development, as well as ~41 ha of existing development to north and east
- Variances will permit the Subject Lands to be used as a pumping station
- Public Uses are permitted within all zones, including existing Estate Residential zone.

Malone Given Parsons

• Lands will be conveyed to City through Agreement



5841 Kirby Road

Malone Given Parsons.

Minor Variance

- Site is 0.14 ha at north-west corner of larger 2.7 ha Vitaro property
- Temporary easements for access on Phase 1 lands and Pumping Station
- Ultimate access to retained house will be through Phase 1 subdivision



4

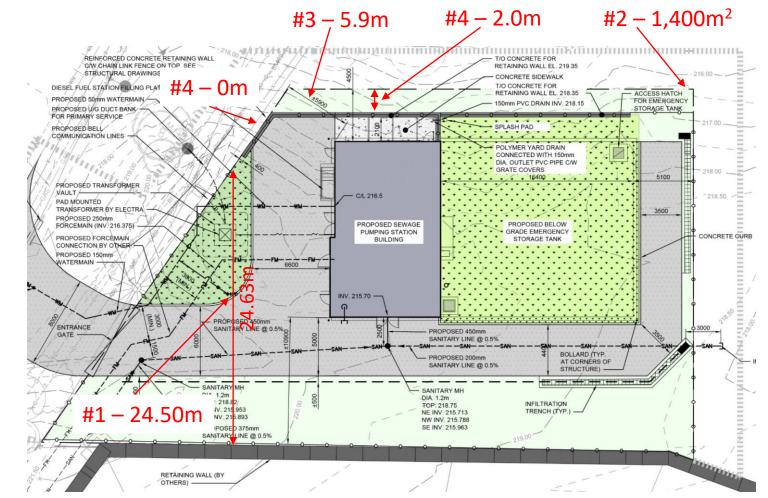
5841 Kirby Road

Minor Variance

Proposed variances:

- 1. <u>Minimum Frontage</u> From 45m to 24.5m
- 2. <u>Minimum Lot Area</u> From 4,000m2 to 1,400m2
- 3. <u>Minimum Front Yard</u> From 15m to 5.9m
- 4. Retaining Wall Setback

Malone Given Parsons. From 3.5m to 0m (front lot line) and 2m (interior lot line)

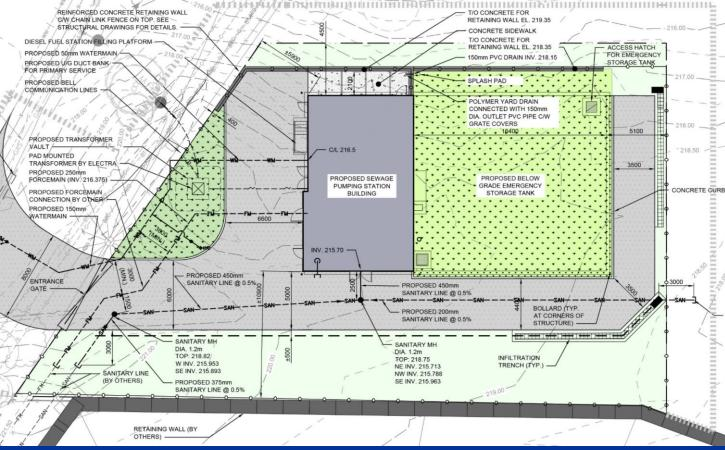


5

Minor Variance Application (A177/23)

Block 55NW Block Plan Area 5841 Kirby Road – Pumping Station

Agenda Item 6.5



March 14th 2024 Committee of Adjustment Hearing



SCHEDULE D: BACKGROUND

None