

Urban Forest Management Plan

March 2024

City of Vaughan



Land Acknowledgment

We respectfully acknowledge that the City of Vaughan is situated in the Territory and Treaty 13 lands of the Mississaugas of the Credit First Nation. We also recognize the traditional territory of the Huron-Wendat and the Haudenosaunee. The City of Vaughan is currently home to many First Nations, Métis and Inuit people today. As representatives of the people of the City of Vaughan, we are grateful to have the opportunity to work and live in this territory.

Project Team Acknowledgment

The development of this Urban Forest Management Plan was achieved through the joint collaboration of the City's project management team and external technical professionals.

Prepared by:



Date:

March 2024

Project Sponsor:

Shanon Kalra-Ramjoo, Director, Parks, Forestry and Horticulture Operations

Project Manager:

Miles Peart, Manager, Urban Forestry

Consultant Team:

Tyler Searls, Urban Forest Planner Amelia Needoba, Principal Camille Lefrançois, Environmental Planner Cindy Cheng, Urban Forest Planner Marco Sanelli, Urban Forest Planner Nauvet-Anh Nauven, GIS Analyst Gerlissa Chan, Junior Urban Forest Planner Vlad Romanescu, Senior GIS Analyst

Cover Art: "Through the Canopy" by Stephen Mulder (Watercolour on Cotton) Vaughan Urban Forest Management Plan Art Contest: First Place Entry (c. July 2021).

Recommended Citation: City of Vaughan. 2024. *Urban Forest Management Plan*. This document is property of the City of Vaughan, copyright 2024.

The UFMP at a Glance

As a vibrant urban community, the City of Vaughan's streets and assorted land uses are dotted with urban trees, and interwoven with lush natural ecosystems. The City's trees are a foundational element of our community identity. With a population of over 344,000 residents, our community has experienced substantial growth over past decades. Despite this growth, Vaughan is fortunate to have had success in preserving some of the natural areas and features we consider to be core to our community identity.

Our urban forest supports a broad range of community benefits. These include the production of oxygen, the provision of critical urban habitats, urban heat island reduction, stormwater regulation, removal of pollutants from air and water, carbon sequestration, and many more cultural, social, and economic benefits. Despite its importance to our City, our urban forest faces unprecedented trials ahead. Challenges associated with increasing urbanization and population density coupled with climate change and underinvestment leave our urban forest exposed and less resilient to the challenges ahead.

This Urban Forest Management Plan has been prepared to address these concerns; identifying a path forward to the sustainable management of Vaughan's urban forest over the coming two decades. The goals, strategies, and implementing actions identified in this document identify a clear path forward through which the resilience of Vaughan's urban forest can be built, both so that the benefits derived from it are optimized given public investment, and so that the resource may be enjoyed by generations to come.

The Big Issues:




Vaughan's urban forest vision statement was informed by two rounds of public engagement (2023) and is:

"Our vision is for a healthy, growing, and sustainable urban forest canopy that supports biodiversity, human health, recreation, and community climate resilience to provide a greener future for generations to come."

The Canopy Cover Target:

20% Canopy Cover and 12% Woodland Cover in 2019



Vaughan's Canopy Cover Target is 25% by 2051

This means planting 1400 new trees per year in City-owned boulevards and urban parks, growing 70 additional hectares of tree canopy in TRCA Woodlands by 2051, and increasing tree planting along Regional Roads as well as across private property of all types in the City.

To Achieve 14% Woodland Canopy by 2051...

The City would need to increase woodland area by 500 hectares within the next three decades. To do so would require significant conversion of private urban and rural land uses back to a forested state. There is not enough vacant land available in City and TRCA landholdings to achieve a 14% woodland cover target as recommended by York Region's 2021 State of the Urban Forest Report.

Ten Quick Facts About Vaughan's Urban Forest Today (2024):

- 1. City-wide canopy coverage is 20% (2019).
- 2. More than 60% of Vaughan's canopy is contained to the City's woodlands and natural areas.
- 3. Approximately 60% of tree canopy is found on lands not owned by the City or TRCA.
- 4. Vaughan has adopted a city-wide canopy cover target of 25%, to be achieved by 2051.
- 5. The tallest tree in Vaughan reaches a height of about 43 meters.
- 6. Vaughan's urban forest generates almost \$6.5 million worth of community benefits every year.
- 7. The City of Vaughan manages more than 130,000 street trees and 27 municipal woodlots.
- 8. The City's urban forest management program operated on a budget of ~\$2.2 million in 2023.
- 9. 15 full-time equivalent staff (FTEs) implement Vaughan's tree management program, supported by contract labour.
- 10. The City of Vaughan's Woodland Management Strategy provides specific directions for the management of woodlands within the City.

UFMP STRUCTURE

WHAT THIS IS WHAT WE HAVE WHAT WE HEARD

WHAT WE FACE WHERE WE'RE GOING

FUTURE DIRECTIONS







ACTIONS + STRATEGIES











MAINTAIN EXPAND

PROTE

PARTNE

IMPLEMENTION + MONITORING





The Strategic Framework

The Strategic Framework for the Urban Forest Management Plan is centered around five program goals which broadly support the community vision:

- Goal 1: Prioritize good program governance.
- Goal 2: Maintain a healthy and safe urban forest.
- Goal 3: Expand the urban forest canopy and associated benefits.
- Goal 4: Protect trees and woodlands for future generations.
- Goal 5: Partner in urban forest stewardship.

Each goal is supported through a set of more specific strategies and nuanced actions, which together map out the path to implementation of the community vision for the management of Vaughan's urban forest. Each goal also features a measurable indicator and relevant target to assist in monitoring the implementation of the UFMP.

Big Moves

Although Vaughan's action plan invokes more than 70 specific program actions to be implemented over the 20-year life of this plan, five high-level "Big Moves" shape much of the operational and resourcing impacts:

- 1. Shift to a seven-year grid pruning cycle for street trees.
- 2. Enhanced inventory and monitoring standards and processes.
- 3. Improved integration of urban trees and urban forest canopy in the City's varied development processes.
- 4. Improved integration of urban forest asset classes into the City's asset management framework.
- 5. Enhanced organizational partnerships, community outreach, and public education offerings.

Table of Contents

Part '	1. What This Is: Introduction	1		The Action Plan	
	Vaughan's UFMP Urban Forestry 101 Why Do We Manage The Urban Forest?	5.4 Moning Reference: Appendice			89 92
Part 2. What We Have: Program Context and Supporting Analyses		ng 10			32
2.2 2.3 2.4 2.5 2.6 2.7 2.8 2.9	Vaughan's Urban Forestry Management Program Program Report Card Tree Canopy Cover Tree Equity Street Trees Woodland Ecosystems				
Part :	3. What We Heard: Outcomes From Engagement	37			
	Phase 1 Engagement Phase 2 Engagement				
Part (4. What We Face: Strengths, Challenges, & Opportunities	41			
	Strengths Challenges Opportunities				
Part !	5. What We Want: The Vision, Goals, and Targets	47			
5.1 5.2	Setting a Canopy Cover Target Vaughan's Strategic Framework				

List of Figures

Figure 1-1.	While Vaughan's urban forest spans a range of land uses, this document is scoped around the City's forested parks and intensively managed street trees	
Figure 1-2.	Benefits of individual urban trees	3
Figure 1-3.	Vaughan surface temperature mapping. The City's hottest surface temperatures contrast its coolest; this is heavily moderated by the presence of tree canopy	4
Figure 1-4.	Magnitude of management costs and tree benefits over the tree life cycle	8
Figure 2-1.	Summary of legislation, policies, and programs that influence the urban forest management in Vaughan	16
Figure 2-2.	City of Vaughan natural areas (NHN) mapping	.2C
Figure 2-3.	Urban Forestry Group organizational structure (2022). City of Vaughan	.22
Figure 2-4.	Vaughan's Urban Forest Report Card (Dec., 2023)	.24
Figure 2-5.	Tree canopy illustrative graphic.	.25
Figure 2-6.	City of Vaughan canopy cover mapping	.26
Figure 2-7.	A comparison of Vaughan's program and target to that of its peers.	. 27
Figure 2-8.	City of Vaughan canopy cover mapping by neighbourhood	.28
Figure 2-9.	City of Vaughan tree equity score mapping	31
Figure 2-10.	City of Vaughan street tree equity score mapping	.32
Figure 2-11.	Vaughan's street tree inventory by species and diameter class	.33
Figure 3-1.	Cloud of survey responses related to Vaughan's urban forest vision statement.	. 37
Figure 3-2.	Satisfaction levels with current service levels for trees in parks and along streets (total respondents: 411)	.38
Figure 5-1.	Vaughan's canopy cover target	.47
Figure 5-2.	The 3-30-300 rule illustrated	.49

List of Tables

Table		City of Vaughan ecosystem services generated by all canopy cover within Vaughan	7
Гable		City of Vaughan canopy area and coverage by consolidated land use	.29
Table		Demographic, economic, and environmental factors used in determining priority canopy areas within Vaughan	30
Гablе	5-1.	City of Vaughan UFMP action plan	64
Гablе	5-2.	City of Vaughan UFMP monitoring plan	.87

Glossary of key terms

Biodiversity The number and types of plants and animals that exist in a particular area, and the relationships

that exist between them. Biodiversity includes diversity differences in genes, species and

ecosystems.

Canopy cover A measure of the extent of the urban forest based on the amount of ground covered by the foliage

of trees when viewed from above.

Ecosystem services The many and varied benefits to humans provided by the natural environment and from healthy

ecosystems. Recreation potential, shade, water filtration, and pollination are all examples of

ecosystem services associated with the urban forest.

Green infrastructure Natural and human-made community assets that support ecological and hydrological functions and

processes.

Greenspace A variety of outdoor recreational spaces that residents may use to get exercise, connect with

nature, relax or socialize with others.

Tree equity When all people experience the benefit of trees and the urban forest in proportion to their needs.

Urban forest Urban forests are trees, forests and related abiotic, biotic and cultural components in areas

extending from the urban core and encompassing both private and public ownership structures.

Urban forestry / Urban forest The sustained planning, planting, protection, maintenance, and care of trees, forests, and related management resources in and around cities and communities for economic, environmental, social, and public

health benefits for people.1

Woodland The City of Vaughan Official Plan defines a woodland as any area of at least 0.2 hectares having a minimum density of trees. The definition excludes cultivated forests like tree farms and orchards. This is a legal definition that extends from Ontario's Municipal Act and Forestry Act. In practice, 'woodland' refers to any natural or semi-natural forest found on public or private property.

Woodlot The City of Vaughan uses the term 'woodlot' to refer to specific woodlands that are owned and managed by the City. This is not a legal definition, but is used by the Department of Park, Forestry, and Horticulture Operations and the community. Vaughan is home to 27 City-owned woodlots,

supporting a range of values and more than 180 ha of woodland canopy.



Part 1. What This Is: Introduction

As a mosaic of vibrant urban spaces and lush natural areas, the City's of Vaughan's urban forest is an important natural asset and a valuable resource for the community. The urban forest provides critical environmental, social, and economic benefits and should be managed to provide optimal community benefit in considering the public costs of its maintenance and care.

Vaughan's UFMP

Over the past six decades, Vaughan has grown from a community of less than 20,000 to one of more than 300,000. This rapid growth has come with significant change both in the extent of the City's canopy cover, and in the degree of urban pressures exerted on our urban forest.

Cities across Canada have experienced similar changes and. as a result, an increasing number of urban communities are adopting urban forest management plans to better inform the management of their urban forests in the face of the contemporary challenges faced. In 2022, the York Region Official Plan included directions for local municipalities to develop urban forest management plans. Vaughan has prepared this plan in part as a result of that policy directive.

This is Vaughan's first Urban Forest Management Plan. It details a 20-year framework for sustainable management of trees throughout the City. The scope of the Plan includes every tree in the City, on both public and privately managed lands. The Plan sets a baseline for Vaughan's urban forest today, establishes the long-term vision for urban forest management, and defines a set of goals, strategies, and supporting actions toward achievement of that vision.

This Plan includes the following sections:

- What This Is: Plan Introduction introduces the purpose and structure of the Urban Forest Management Plan, the many benefits of the urban forest, and the entities that have a role in its management.
- Part 2. What We Have: Program Context and Supporting Analyses - provides a brief history of Vaughan's urban forest, pertinent regulatory contexts, identifies the scope of the City's current urban forest management program, and describes extent, structure. and qualities of Vaughan's urban forest today
- Part 3. What We Heard: Outcomes From Engagement - summarizes findings from public engagement undertaken as part of this Plan's development
- Part 4. What We Face: Strengths, Challenges, & Opportunities - describes the current strengths. pressing challenges and significant opportunities currently facing the City's urban forest management program.
- Part 5. Where We're Going: The Vision, Canopy Cover Target, and Strategic Framework - presents the community's canopy cover target, the Plan vision, the strategic framework for the plan, the action plan, and a monitoring framework.

1.2 Urban Forestry 101

What Is The Urban Forest?

Vaughan's urban forest includes all trees in the City (**Figure 1-1**). The City's urban forest includes the trees, forests, and related abiotic, biotic and cultural components in areas extending from the urban core and encompassing both private and public ownership structures.



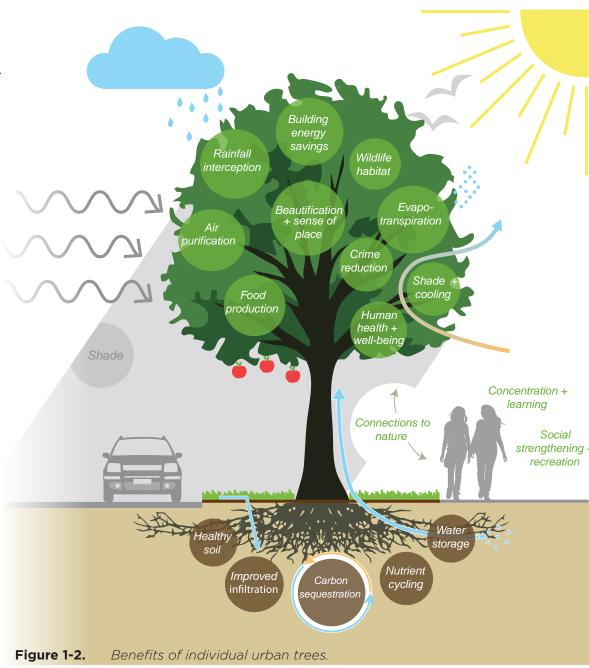


Figure 1-1. While Vaughan's urban forest spans a range of land uses, this document is scoped around the City's forested parks and intensively managed street trees.

Why Is The Urban Forest Important?

Urban forests play a vital role in fostering a healthy and livable environment for life in urban communities. Trees provide shade and cool the air temperature. improve air quality, and support biodiversity. These benefits are often referred to as ecosystem services and are often categorized into four main groups:

- Regulating services: These are benefits that help balance and regulate natural processes. They include climate regulation, carbon sequestration, water purification, pollution control, and flood management, becoming even more vital as climate change challenges intensify.
- Cultural Services: These are intangible benefits that enrich human experiences, such as aesthetic value, spiritual significance, shade, recreational opportunities, and educational resources. They contribute to community identity, well-being, and local tourism.
- Supporting Services: Fundamental to all ecosystems, these services, like nutrient cycling, soil formation, and habitat creation, underpin the availability of other ecosystem benefits.
- Provisioning Services: These are the tangible goods produced by trees, from food and water to timber and medicines. These services cater to the needs of humans and wildlife while bolstering the local economy.



City of Vaughan 3

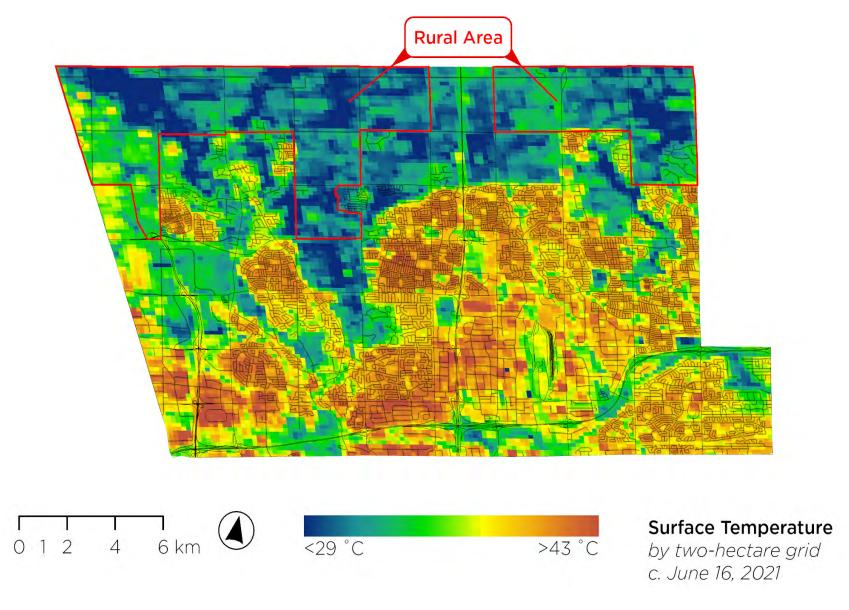


Figure 1-3. Vaughan surface temperature mapping. The City's hottest surface temperatures contrast its coolest; this is heavily moderated by the presence of tree canopy (**Figure 2-6**).

Urban forests provide benefits at multiple scales, from individual trees to entire woodland communities. Larger, healthier trees generally provide a greater share of benefits, supporting more shade, cooling larger areas, filtering more pollutants from air and water, and providing enhanced habitat for native fauna. A sampling of common urban forest benefits are described following.

Healthy people and communities

Trees promote physical and mental well-being, offering places to exercise and find quiet contemplation. Exposure to greenery has been found to lower stress levels, improve work performance, and even shorten hospital recovery times.^{2,3,4} Having a nearby park or natural area has been shown to increase the likelihood of people achieving recommended levels of physical activity.5

Financial value

Urban trees support the local economy. Trees in urban settings help local shops outperform less green commercial districts by encouraging people to stay longer and spend more. 6 A high cover of trees has raised neighbourhood property values in studies from Finland to Florida. 7,8,9

A sense of place

Forests and trees offer individuals and communities layers of meaning that contribute to cultural benefits like strong civic identity and pride.10

Clean air and water

Trees capture rain and filter pollutants from air and water. 11,12 Some of this water resurfaces in streams, lakes, wetlands. and ponds. The urban forest cleans the air by taking in

pollutants like carbon monoxide, road particulates, and nitrogen dioxide and releasing oxygen. 13,14

Climate resilience

The urban forest sequester carbon, helping to limit global climate change. 15,16 At the local level, shade and evapotranspiration, or the process of trees losing water through their leaves, cools the surrounding air and surfaces.¹⁷ Urban areas with minimal vegetation experience temperatures several degrees warmer than areas with over 40% canopy cover.18

The urban forest can also mitigate the impact of storms and flood events¹⁹ by intercepting and slowing rainfall with their canopy, stem and roots.

Habitat and biodiversity

The urban forest is a reserve of biodiversity.²⁰ Trees, in life and death, support habitat used by many more plants, animals, fungi, and microbes. Intact forests with complex habitats support an even greater variety of life. Animal residents of the urban forest also benefit from many of the same ecosystem services humans value, like clean water and forest foods.²¹

Resources

While the urban forest is primarily grown and managed in urban communities for its intangible benefits, many cities salvage removed trees for products such as wood chips and mulches. Fruit trees in community gardens or orchards can provide fresh, locally grown food. Some trees support medicinal resources, providing natural remedies and ingredients for traditional medicines.



Valuing Ecosystem Services

Assigning a financial value to the benefits supported by an urban forest helps to communicate their significance to the communities they exist within. **Table 1-1** quantifies the amounts and financial value of a small selection of ecosystem services supported by Vaughan's urban forest (in 2023). The identified values uses methods from the USDA's i-Tree Canopy tool and includes all trees in Vaughan, both public and private. Further information on the i-Tree approach and Vaughan's urban forest ecosystem services can be found in the 2023 State of the Urban Forest report.

Vaughan's urban forest is estimated to deliver approximately \$6.5 million worth of services per year from carbon sequestration, runoff/stormwater management, and air pollutant removals, alone. The urban forest also stores 542 thousand tonnes of carbon, with an estimated value of \$102 million based on Canada's 2023 carbon pricing.

The monetary figures capture only a subset of the forest's numerous benefits, many of which are intangible and difficult to measure (e.g., social, cultural, and recreational values). Therefore, the actual value of services from Vaughan's urban forest is likely much greater than reported here.

City of Vaughan ecosystem services generated by all **Table 1-1.** canopy cover within Vaughan.

Tree Canopy Ecosyste	em Service Estimates (City)	i.e., All Trees in the		
Ecosystem Service	Service Estimates	Dollar Value (\$)		
Carbon & Stormwater				
C Sequestered annually in trees (t)	14,200	\$2,682,000		
C stored in trees (t)	542,000	\$102,291,000		
Avoided runoff (L)	1,221,268,000	\$2,839,000		
	Air Quality			
CO removed annually (t)	5.4	\$8,000		
NO2 removed annually (t)	19.7	\$14,500		
O3 removed annually (t)	194.6	\$960,000		
PM10 (t)	Negligible	Negligible		
PM2.5 (t)	13	\$2,230,000		
SO2 removed annually (t)	2	Negligible		
Total air pollution removed (t/year)	234.7	\$3,215,000		
Total A	Annual Service Value	\$6,428,000		
Total	Stored Carbon Value	\$102,291,100		

1.3 Why Do We Manage The Urban Forest?

Urban forestry is the sustained planning, planting, protection, maintenance, and care of trees, forests, and related resources in and around cities and communities for economic, environmental, social, and public health benefits for people.²²

The management of the urban forest requires slightly different thinking than is applied to other forms of municipal asset. This is because, unlike traditional infrastructure like roads or sewers, trees gain value as they mature, while conventional assets begin to depreciate in value immediately following installation (**Figure 1-4**).

Most expenses in a tree's life cycle occur through relatively expensive planting and removal activities. To optimize public investment in urban trees, it is important to employ practices that work to extend tree lifespans. Urban forest managers ultimately look to maximize community benefits while minimizing the frequency of costly removal and replacement activities.

Just like a car or bicycle, trees require routine maintenance and eventual replacement. To plan for the future, the City plans for routine maintenance to extend the life-cycles of the assets under its care—this includes tree assets.

Urban trees are vulnerable to various challenges, including soil contamination, drought, pests, and extreme weather. Consistent preventive maintenance—such as watering, pruning, and inspection—is essential for maintaining a healthy urban forest. Regular maintenance also reduces community costs related to extreme weather events, and reduces the frequency at which premature (and relatively expensive) removal, and replacement activities occur.

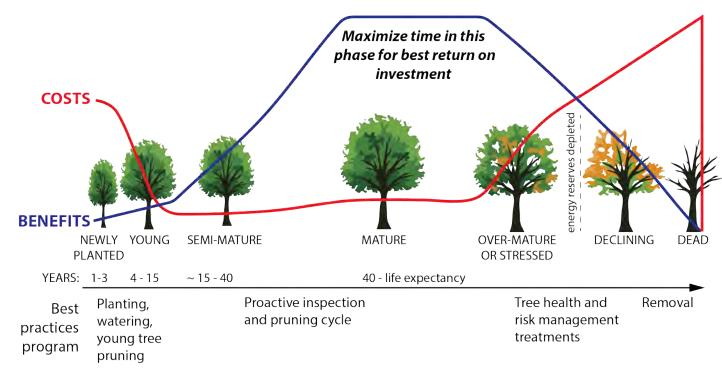


Figure 1-4. Magnitude of management costs and tree benefits over the tree life cycle.

Part 2. What We Have: Program Context and Supporting Analyses

Part 2. What We Have: Program Context and Supporting Analyses

2.1 Who Manages The Urban Forest?

The management of Vaughan's urban forest is the collective responsibility many actors. The City is directly responsible for just 16% of the urban forest canopy—the portion of the urban forest found on City-owned land. Of the remainder. 24% is owned or managed by the Toronto and Region Conservation Authority, while 60% is managed by others, mainly private property owners.

While the City is primarily responsible for urban forest management on City-owned property, guidelines and standards like the Tree Protection By-law provide the City with the ability to influence urban forest outcomes on private land in some cases.

The role of City departments

Within the City, several departments are involved in the planning and management of the urban forest.

• Parks, Forestry and Horticulture Operations

» Manages trees, horticulture, parks, trails, and sport fields. Advises other departments on tree-related matters.

Parks Infrastructure Planning and Development

» Focuses on developing strategic park policies. secures parkland through the development process. builds new and redevelops existing parks and trails.

Development Engineering

» Reviews and approves municipal services in line with the City's planning and specifications.



• Infrastructure Planning and Corporate Asset Management

» Updates Asset Management Plans based on available data.

Policy Planning and Special Programs


» Conducts small- to large-scale planning studies, develops policies and guidelines for sustainability, and facilitates citizen input.

• Transportation and Fleet Management Services

» Maintains roads and ensures traffic safety.

• Development Planning and Urban Design

» Reviews a variety of Development Applications which may impact trees on private property.



"Walkway thru the Forest by my House" by Ronak Gandhi (Digital Mixed Media), Vaughan Urban Forest Management Plan Art Contest: Third Place (c. April, 2023).

Local Enhancement and Appreciation of Forests (LEAF)

LEAF is an established regional NGO that operates in Vaughan. LEAF supports a range of stewardship activities including tree planting events and programs, education, and training, and as such represents a critical partner in supporting the implementation of this document.

"Our mission is to grow and sustain the urban forest by providing quality services and programs that engage communities."

In 2022 | FAF:

- Planted 1,884 native trees and shrubs through the Backyard Tree Planting Program with 665 property owners
- Held 3 educational campaigns that highlight native species
- Held 14 planting events in York Region
- Planted over 3,250 native trees and shrubs on public lands with volunteers dedicating 1,700 hours
- Hosted 16 presentations, 5 tours and 1 workshop with over 700 attendees.



The role of actors external to the City

A range of actors external to the City influence urban forest management on public and private lands:

Province of Ontario

- » Provides regulatory frameworks and plans like the Greenbelt Plan and Oak Ridges Moraine Conservation Plan.
- » Responsible for provincial highways and vegetative management within them (MTO).
- » O.Reg 588/17 requires municipalities to include natural assets in their asset management planning approach.

York Region

- » Sets regional policies, enacts by-laws protecting rural trees and natural heritage, and responsible for regional road tree maintenance.
- » Strong regional champion for the urban forest and urban forest management within all of its constituent communities.

• TRCA

» Manages conservation lands, provides policy guidance, review development proposals in regulated conservation lands, and engages in outreach.

Hydro and other utilities

- » Prunes trees near utility lines.
- » Liaises with the City on utility project that may impact City assets, including trees.

School Boards

» Manages the School Grounds Greening and Enhancement Program in partnership with York Region and Evergreen to increase canopy cover and demonstrate benefits of trees.

NGOs

» Several active NGOs in Vaughan such as the Local Enhancement & Appreciation of Forests (LEAF), Sustainable Vaughan, Forests Ontario, TD Forests Program, and Tree Canada help in education. outreach, securing funding and support greening on public and private land.

• Residents and Neighbourhood Associations

- » Residents maintain, plant, and remove of trees on their properties in accordance with the City's Tree Protection By-law.
- » Neighbourhood associations and ratepayer groups can raise awareness of trees and woodland preservation, and promote community involvement.

Development Industry

» Builds homes, businesses, and facilities in Vaughan meeting the City's development requirements for trees and related landscaping.

This 350-year-old sugar maple (A. saccharum), known endearingly as the "Grandpa Maple", has endured many changes to the lands surrounding it. The TRCA now uses it to support maple syrup programming at Kortright Centre, and the tree attracts an estimated one million visitors each year (Heritage Trees, Forests Ontario).

2.2 Urban Forest History

The land currently known as Vaughan lies within the territories and Treaty 13 lands of the Mississaugas of the Credit First Nation,* and the traditional territory of the Huron-Wendat Nation[†] and the Haudenosaunee.[‡] These Nations occupied, controlled and exercised stewardship over lands, waters, resources, and trees in Southern Ontario for thousands of years before the arrival of settler peoples. and they maintain ongoing connections to the landscapes of Southern Ontario and the St. Lawrence River Valley today.


The arrival of Europeans in the 16th century had a significant impact on the region. As more settlers arrived. Indigenous people were pushed from their traditional territories. Forests were cleared to supply timber for construction and to make space for roads, farms, homes and other buildings. Trees and forests were often seen as obstacles to settlement and frequently burned and converted into potash. By the 1860s, much of the forest cover in the southern Ontario had been cleared, which



^{*} Learn more about the Mississaugas of the Credit First Nation at mncfn.ca

[†] Learn more about the Huron-Wendat Nation at **wendake.ca**

[‡] Learn more about the Haudenosaunee at sixnations.ca



This 130-year-old red oak (*Q. rubra*) is located in front of the Church Street School, which opened in 1886. The Church School is thought to have been attended by Lester Pearson, Canada's 14th prime minister and winner of a Nobel Peace Prize for his work in resolving the Suez Canal Crisis of 1957 (Heritage Trees, Forests Ontario).

contributed to significant ecological and social issues such as soil loss, erosion, shortages of fuelwood for heating, and a drastic declines in native biodiversity.

Today's native landscapes in Vaughan are in large part "second-growth" forests, re-grown following the historic removal of woodland cover. Over the past two hundred years, hundreds of non-native species and cultivars, such as apple trees Norway maple, and linden, have also been introduced into the urban landscape. Some introduced species, such as buckthorn, certain honeysuckle species, and even Norway maple have become a significant invasive species over this period, disrupting local ecosystems, and threatening local biodiversity.

Vaughan's transformation from a predominantly rural area into an urban center in the late 20th century came with its own set of challenges, including the introduction of exotic pests and diseases like Dutch elm disease, chestnut blight, and emerald ash borer. These challenges put unprecedented pressure on local ecosystems, resulting in yet another pressure on the already strained ecosystems.

As we navigate the 21st century, Vaughan faces a new set of conditions, including climate change and continued urban expansion. Addressing these challenges requires a collaborative and informed approach to sustainably manage Vaughan's urban forest as a vital resource for generations to come.





Figure 2-1. Summary of legislation, policies, and programs that influence the urban forest management in Vaughan.

"Mystical Spruce" by Patrick Butler (Mixed Mediums), Vaughan Urban Forest Management Plan Art Contest:

Second Place (c. Feb. 2023).

2.3 Policy Context


Regulatory context and related initiatives

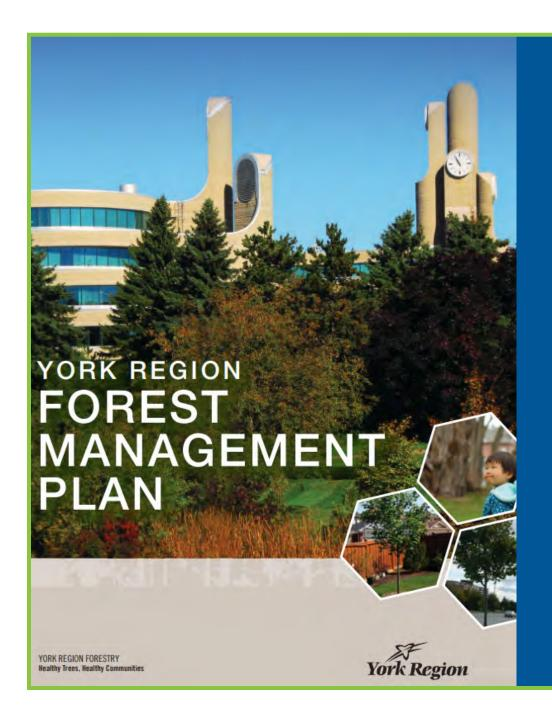
Vaughan's urban forest management is influenced through a variety of policies, legislation, regulations and standards (**Figure 2-1**). Vaughan's 2023 **State of the Urban Forest** report provides a detailed description of the current (2023) regulatory context to urban forest management in the City.

Vaughan's urban forest management operates within a multifaceted regulatory framework encompassing legislation, policies, and by-laws at the municipal, regional and provincial levels. Central legislation like the *Municipal Act* and the *Planning Act* enable the City to regulate trees and woodland areas. Recent amendments to these acts, especially to the *Planning Act*, have significant implications for development regulation, and therefore for the outlook of trees as part of the development process.

Provincial growth plans such as that for the Greater Golden Horseshoe inform regional development. Environmental acts like the *Greenbelt Act* and the *Oak Ridges Moraine Act* emphasize the protection of agricultural land and ecologically sensitive areas. The *Endangered Species Act* aims to preserve endangered or threatened species and their habitats.

The York Region Official Plan and the City of Vaughan Official Plan, conform to provincial policy and legislation,





YORK REGION FOREST **MANAGEMENT PLAN**

5 GOALS



CANOPY COVER AND WOODLAND COVER

Increasing tree canopy cover by working toward the existing target of 25% woodland canopy and 40% canopy cover within York Region by 2051.

- Continue to actively support local municipalities, conservation authorities and others in the development of Urban Forest Management Plans
- Undertake urban forestry studies in partnership with local municipalities on a 10-year cycle



CLIMATE CHANGE AND SUSTAINABILITY

Managing tree and woodland biodiversity to increase ecological resilience and minimize the impacts of climate change.



AWARENESS AND ENGAGEMENT

Increasing public awareness and appreciation of the value of trees and woodlands.



STEWARDSHIP AND TAKING ACTION

Increasing stewardship of trees and woodlands on public and private lands.

• Strengthen relationships among the Region, local municipalities, Ontario Woodlot Association, Forests Ontario, and others to encourage good forestry practices on private land.



GOVERNANCE, INNOVATION, RESEARCH AND DEVELOPMENT

Sustainably manage the forests of York Region through continuous improvement, adaptation and innovation.

and provide more specific policy direction in considering the local community context.

By-laws, like the Tree Protection By-law and Zoning By-law, offer more specific rules for tree removal and development regulation. Additional guidelines, like the Tree Protection Protocol and the Sustainability Metrics Program, provide refined procedures and evaluation metrics for sustainable development.

Other plans and policies, although not exclusively forestcentric, impact urban forest outcomes. For example, the Asset Management Plan categorizes urban forest assets and provides financial and technical guidance for their effective management. Green Directions Vaughan focuses on sustainable development and includes actions related to the urban forest. The York Region Climate Change Action Plan, although not explicitly mentioning the urban forest, offers insights into adaptive planning for natural systems.

While Vaughan's Urban Forest Management Plan provides detailed guidance for urban forest management, it does not operate in isolation. Municipal, regional and provincial legislation, by-laws, and policies both enable and constrain the actions within the management plan.

Ontario's Natural Heritage System (NHS) serves as a crucial framework for protecting the provinces environmentally significant features, including woodlands, on both public and private land. Woodlands are classified as "significant" or not based on NHS mapping criteria, which is prescribed through planning documents at different political levels and is explicitly mapped in a similarly intergovernmental way. The effect of all of the definitions and mapping is that while all "significant" woodlands are considered woodlands,

Natural Heritage System

The Natural Heritage System (NHS) is a provincial land use system made up of natural heritage features and areas, and linkages intended to provide connectivity and support natural processes which are necessary to maintain biological and geological diversity, natural functions. viable populations of indigenous species and ecosystems. The NHS owes its powers to Ontario's provincial policy statement, to which all land use planning decisions and documents within the province must remain consistent.

not all woodlands meet the criteria for being deemed "significant."

The NHS is a provincial planning policy implemented to varying degrees by the province, upper-tier municipalities (e.g. York Region), and by lower-tier municipalities. including the City of Vaughan. Although municipalities cannot remove NHS features identified by provincial or upper-tier planning authorities, they have some latitude in identifying additional areas that meet their own criteria through their own Official Plan schedules.

The City of Vaughan has included its own Natural Heritage Network (NHN) through its Official Plan (2010) (Figure 2-2). The NHN presently covers over 6,000 ha, accounting for about 20% of Vaughan's total land area, and 61% of Vaughan's total canopy area. Over half of the City's NHN is presently under the ownership of the City or TRCA.

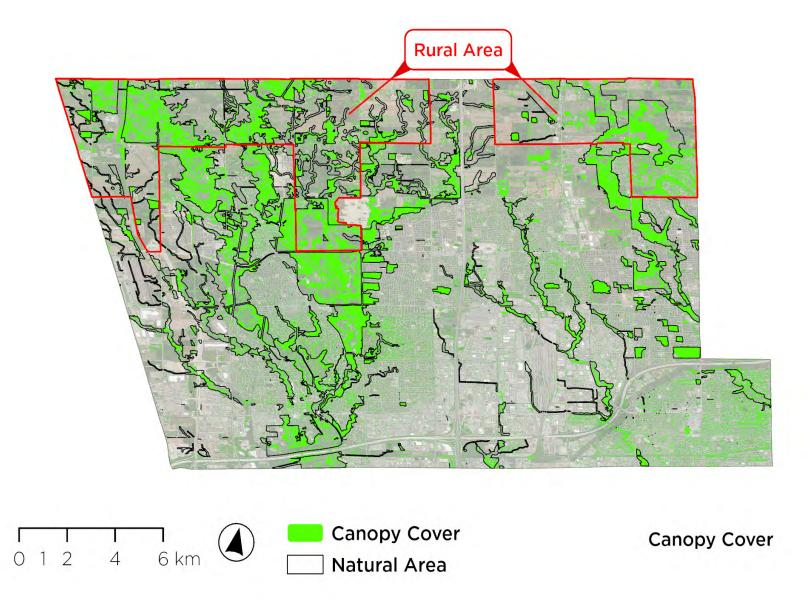


Figure 2-2. City of Vaughan natural areas (NHN) mapping.

2.4 Vaughan's Urban Forestry **Management Program**

The stewardship of Vaughan's urban forest falls mainly to the Urban Forestry Division, a specialized group within the Department of Parks, Forestry and Horticulture Operations. This team comprises 14 full-time staff members and two part-time contributors, totalling 15 full-time equivalent roles (Figure 2-3), which includes:

- One manager of Urban Forestry, who oversees the urban forestry program and supervises the urban forestry staff
- Two forestry inspectors, who conduct tree inspections, customer service, and development application review
- Three forestry coordinators, who coordinate staff and various aspects of the program
- Six arborists, who undertake scheduled and responsive tree maintenance activities
- Three forestry labourers, who provide additional labour capacity when needed.

In 2022, the City also supplemented in-house efforts with approximately 2,500 hours of contracted labour to meet the high volume of service requests, underscoring the program's reliance on external crews.

The urban forestry management program focuses on six key services areas:

• Public tree pruning for hazard abatement and sight line clearance

- Forestry permitting and plan review for minor variance, development application, permits, curb cut applications, internal infrastructure delivery projects, and tree inspections of new subdivisions prior to municipal assumption.
- Emergency and storm response which include cleaning up and abating hazards after significant weather events.
- Public tree removal for reasons such as end of life and infrastructure conflicts
- Tree planting and replacement of previously removed trees.
- Tree risk assessment to monitor, respond to, and mitigate tree-related risks to community safety.

In 2022, the department received over 5,100 service requests, primarily concerning tree pruning, inspections, removal, and storm-related clean-up. While the City aims to resolve these requests within roughly 24 weeks from the inspection date, extenuating circumstances like severe weather events can prolong this timeline.

Operational expenses for the Urban Forestry Group exceeded \$2.2 million in 2023, with the majority allocated to staff wages and labour costs. To adequately manage these demands, the department often employs contract crews to supplement its workforce.

Urban Forestry's efforts are primarily focused on urban trees in streets and landscaped parks. Due to resource limitations, the City currently lacks a comprehensive woodland inventory and a dedicated woodland management program.



Leading Department:

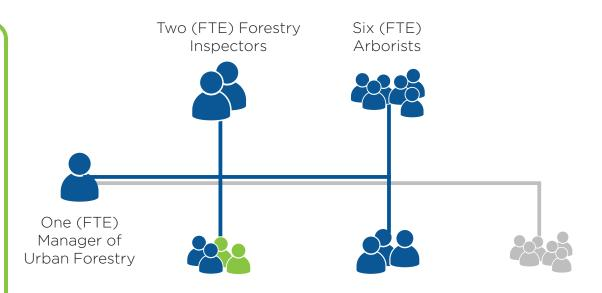
Urban Forestry Group

Staff:

15 FTE

Key Tasks

- Public tree pruning
- Forestry permitting and plan review
- Emergency and storm response
- Public tree removal
- Tree planting and replacement
- Tree risk assessment



Four (3 FTE) Forestry Three (FTE)
Coordinators Forestry Labourers

2,500 Supplemental (Contract) Crew Hours

Figure 2-3. Urban Forestry Group organizational structure (2022). City of Vaughan.



2.5 Program Report Card

Vaughan's urban forest management program and services have been evaluated against an urban forest sustainability model first proposed by Clark et al. (1997),²³ and most recently updated by Leff (2016).24 Additional criteria have been incorporated to reflect new standards from the Sustainable Forest Institute for community and urban forests. These criteria and performance indicators serve as benchmarks to assess the current state of an urban forest program compared to an optimal state. Each criterion falls under one of this Plans five goals for urban forest management, and has been evaluated based on a comprehensive review of policy, supporting analysis, and staff interviews.

Overall, Vaughan's urban forest management was assessed as "fair" in 2023. Areas identified for improvement include:

- Management: This includes tree inventory, maintenance frequency, risk management, and managing the tree population to ensure a sustainable tree canopy.
- Partnerships: This includes partnerships with other levels of government, community organizations and the TRCA.
- **Protection:** This includes policies that protect soils and space for trees in developments, along with the standards applied for tree protection when construction occurs around trees.
- **Growth:** This relates to increasing the urban forest canopy, including the equitable distribution of tree canopy and plans to guide planting and woodland restoration, along with the standards and quality of trees planted in streetscapes and on private property.

The report card in Figure 2-4 provides a summary of the assessment of each indicator. A complete description of the criteria and indicators can be found in the Appendix.

This section is intended to provide the baseline program conditions against which future program development can be evaluated. Subsequent state of the urban forest reporting and updates to this plan will re-evaluate the position of Vaughan's program as this plan is implemented over its life.



Figure 2-4. Vaughan's Urban Forest Report Card (Dec., 2023).

GOVERN	
Awareness of the urban forest as a community resource—	
Relative tree canopy cover—	
Clear and defensible urban forest canopy ————assessment and goals	
Interdepartmental and municipal agency cooperation——in urban forest strategy implementation	-0-0-0-
Municipality-wide urban forest management plan————	
Municipal natural asset management———————————————————————————————————	\longrightarrow
Municipal biodiversity or woodland management strategy-	
Municipal urban forestry program capacity————————————————————————————————————	
Urban forest funding to implement a strategy—————	
PARTNER	
Citizen involvement and neighbourhood action—————	
Involvement of large private land————————————————————————————————————	• O O O
Urban forest research—	
Regional collaboration—	
PROTECT	
Policy/regulations regulating the protection—and replacement of private and City trees	
Policy/regulations for sensitive ecosystems, soils, or—permeability through private development	
Internal protocols guide City tree or sensitive—ecosystem protection	
Standards of tree protection/care observed———————————————————————————————————	
Cooperation with utilities on protection (and pruning)————of City trees	-0-0-0-

GROW	
City tree planting and replacement program————————————————————————————————————	
Development requirements to plant trees on private land ——	
Streetscape and servicing specifications and standards for planting trees	
Equity in planting program delivery————————————————————————————————————	
Forest restoration and native species planting—	
Selection and procurement of stock—	
Ecosystem services targeted in tree planting—projects and landscaping	
MANAGE	
Tree inventory—	
Natural areas inventory————————————————————————————————————	
Maintenance of intensively managed trees —	
Publicly owned tree species condition assessment —	
Tree risk management	
Emergency response planning	
Pest and Disease management—	
Species diversity————————————————————————————————————	
Age diversity (size class distribution)————————————————————————————————————	
Species suitability———————————————————————————————————	
Waste biomass utilization—	
Knowledge of trees on private property————————————————————————————————————	

2.6 Tree Canopy Cover

Tree canopy cover is a commonly used metric for assessing and tracking the extent of a city's urban forest. Specifically, it reports the area covered by tree crowns, including leaves and branches, as seen from an aerial perspective (**Figure 2-5**).

Vaughan's 2019 Canopy Cover

In 2019, Vaughan's canopy cover was assessed using machine learning techniques that combined LiDAR data and satellite imagery. The analysis estimated that the City is home to 5,400 hectares of tree canopy, covering 20% of it's land area (**Figure 2-6**).

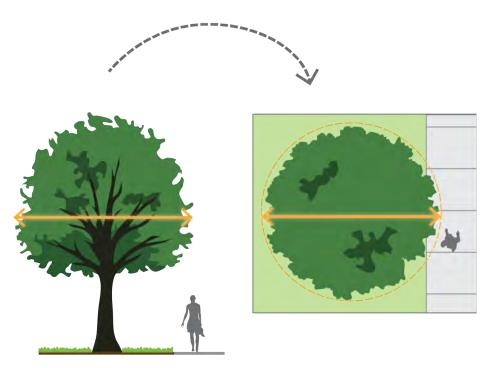


Figure 2-5. Tree canopy illustrative graphic.



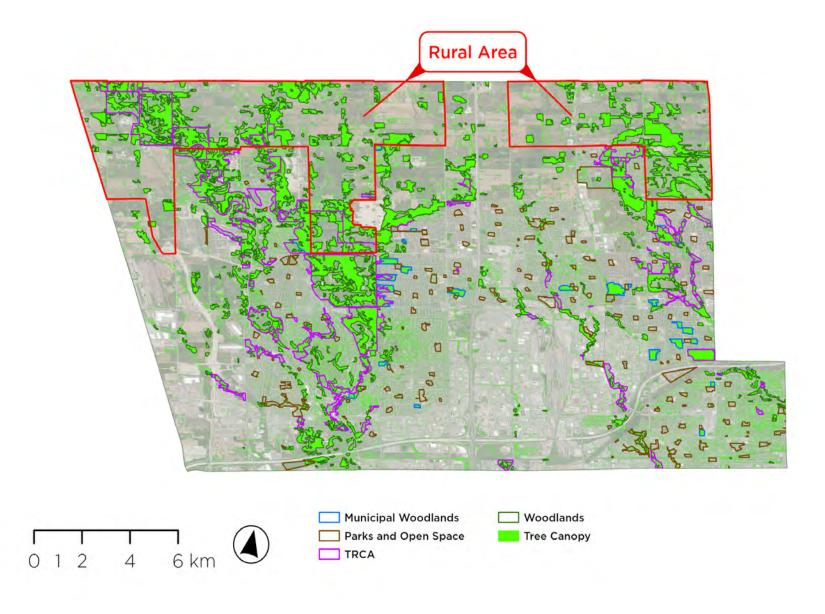


Figure 2-6. City of Vaughan canopy cover mapping.

Canopy Cover Comparisons

Canopy cover assessments have also been conducted in several other urban communities in south-central Ontario. This allows for a comparative evaluation of Vaughan's canopy cover against those of other cities. Vaughan's canopy cover aligns closely with larger communities like Hamilton and Mississauga, where cover ranges from 20% to 30% (**Figure 2-7**).

The variation in canopy cover among different communities can be attributed to multiple factors, such as land use patterns, the health of the urban forest, and the intensity of development. Not all municipalities define "urban forest canopy" in the same way; some include rural areas in their calculations (e.g., Burlington), while others do not (e.g., Hamilton). Therefore, comparisons of canopy cover should consider the specific conditions and definitions used in each community.

Canopy By Neighbourhood

Tree canopy cover varies by neighbourhood in Vaughan, ranging from below 10% to 35%. Neighbourhoods with more remnant woodlands tend to have highest overall canopy cover. Examples of this include Woodbridge Centre (35%) and Woodbridge South East (28%) (Figure 2-8).

Conversely, neighbourhoods with more industrial and commercial land uses tend to have the lowest canopy cover (less than 10%). Examples include Woodbridge East and South of Maple.

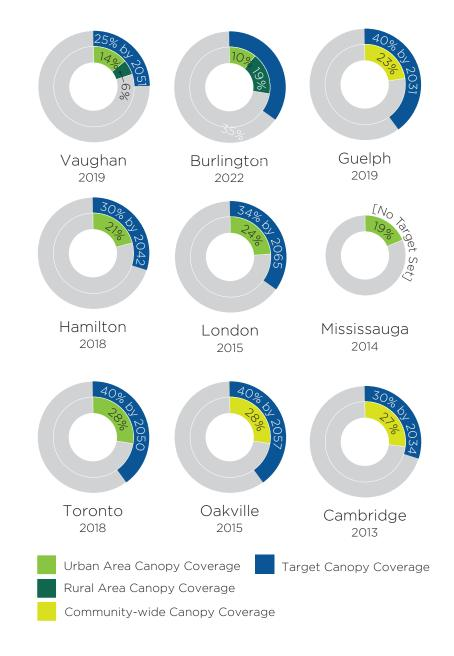


Figure 2-7. A comparison of Vaughan's program and target to that of its peers.

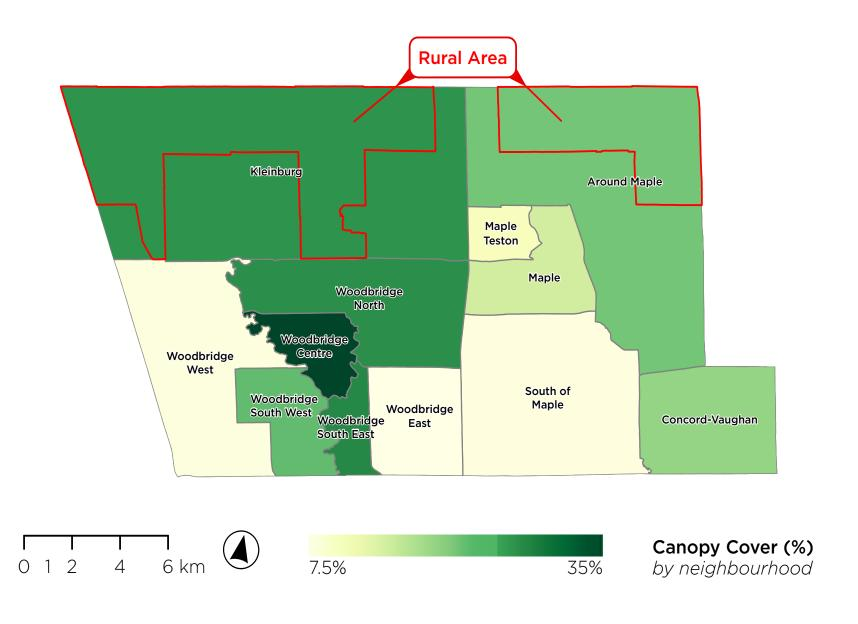


Figure 2-8. City of Vaughan canopy cover mapping by neighbourhood.

Canopy By Land Use

In Vaughan, the urban forest canopy is split between Cityowned (16%), TRCA-owned (24%), and privately-owned land (60%). Over 60% of the canopy resides in Natural Area zones, which have the highest urban land use canopy cover

at 55%. In contrast, institutional land has the lowest at 6%. Although low-rise residential areas occupy the largest land category in the city, they average just a 12% canopy cover (Table 2-1).

Table 2-1. City of Vaughan canopy area and coverage by consolidated land use.

Consolidated Land Use	Area (ha)	Overstory Count (est.)	Canony Area (ha)	Canopy Cover (%)	Crown Density
Urban Area	Area (IIa)	(est.)	Callopy Area (IIa)	Callopy Cover (%)	(tree/iia)
Low-Rise Residential	4,854	253,822	579	12%	52
Natural Area	3,989	394,787	2,208	55%	99
Public Roads	3,715	199,499	407	11%	54
Employment	3,055	45,774	96	3%	15
Secondary Plans	2,744	52,408	222	8%	52
Commercial Plaza (+ Theme Park)	886	21,744	53	6%	25
Infrastructure and Utilities	761	23,716	68	9%	31
Parks and City-Owned Open Space		31,095	109	20%	56
• • • • • • • • • • • • • • • • • • • •	463	15,273	61	13%	33
Private Open Spaces					
High-Rise	108	3,693	12	11%	34
Institutional	53	1,052	3	6%	20
Sub-total	21,349	1,047,693	3,834	18%	43
Rural Area					
Rural/Agricultural	3,570	90,374	390	11%	25
Natural Area	2,069	197,885	1,102	53%	96
Infrastructure and Utilities	199	9,021	42	21%	45
Public Roads	183	13,840	38	21%	75
Low-Rise Residential	32	1,723	6	19%	53
Secondary Plans	32	3,670	23	70%	114
Sub-total	6,086	316,513	1,601	26%	68
Total	27,435	1,364,206	5,435	20%	52

2.7 Tree Equity

Studies have found that canopy is often inequitably distributed within urban communities. 25,26 While specific patterns of inequity vary by local context, education levels and income correlate with canopy cover in many urban centres. Canopy inequities can often add to uneven climate change impacts across demographic and socioeconomic profiles. 27,28 Older adults, for example, are often more vulnerable to extreme heat, and lower-income households may not be able to afford cooling systems.

Figure 2-9 shows current canopy equity across census dissemination areas in Vaughan using methods adapted from American Forests.²⁹ The American Forests methodology supports the calculation of a Tree Equity Score (TES) using census and climatic datasets (Table 2-2).

TES is an evaluation of how well tree canopy and surface temperatures align with income, employment, race, age, and health factors in the community. Tree Equity Score values range from 0 to 100, with lower values corresponding to census dissemination areas that have combinations of high land surface temperatures and low canopy cover relative to under-serviced and vulnerable populations. TES in Vaughan ranges from 60 to 100, with a mean score of 90. The City's dissemination areas with the lowest tree equity, those with TES scores < 70, are predominately located in the Woodbridge North, Woodbridge South West, and Maple Teston neighbourhoods (Figure 2-9).

Table 2-2. Demographic, economic, and environmental factors used in determining priority canopy areas within Vaughan.

Factor	Description of Measurement				
Climate	Average surface temperature, as measured from				
	remote sensing data.				
Income	Percentage of people living on incomes below 200%				
	of the federally-designated poverty line (< CAD				
	\$40,000) recorded by the 2021 Census.				
Age	Seniors (age 65+) and children (0-14) as a proportion				
	of working age adults (15-64) recorded by the 2021				
	Census.				
Racialized People	Persons who do not identify as primarily white in				
	race, ethnicity, origin and/or colour. For the purposes				
	of the tree equity analysis, racialized people are				
	represented by the percentage of people who self-				
	reported "visible minority" status on the 2021 Census.				
Employment	Percentage of the labour force that is experiencing				
	unemployment, recorded by the 2021 Census.				

Street Tree Equity

Figure 2-10 provides a mapping of current canopy equity in the City of Vaughan using the city's streets layer as the summary unit. The calculation methods used in determining a Street Tree Equity Score are much the same as those used in calculating standard Tree Equity Score, however instead of offering an evaluation of the equity of canopy dispersion within the city, it offers an evaluation of the equity in street tree distribution within the city. Differing from the TES, which considers canopy distribution across both private

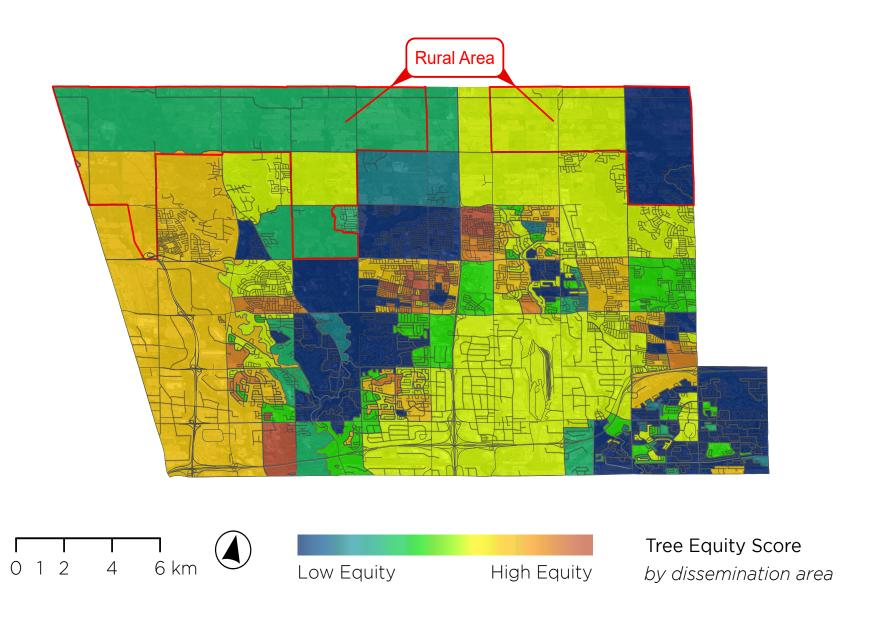


Figure 2-9. City of Vaughan tree equity score mapping.



Figure 2-10. City of Vaughan street tree equity score mapping.

and public land uses, the street TES score offers a measure of equity which the City can more directly influence.

Street TES in Vaughan ranges from 40 to 100, with a mean of 88. Streets with low TES are overwhelmingly located in the Woodbridge North neighbourhood, and in particular, in the Vellore subdivision. Many of the streetscapes with low tree equity scores are located in the dissemination areas with the lowest TES in the City.

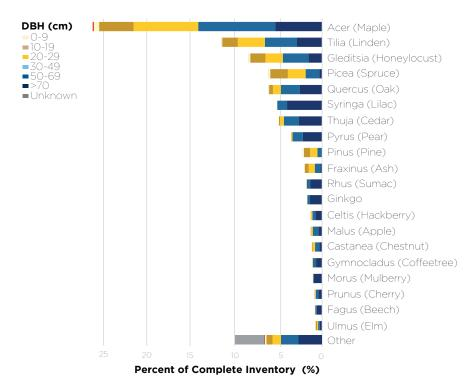
The combination of low street tree equity score and low tree equity score indicates a significant role for additional street tree planting in improving neighbourhood access to the urban forest. In contrast, areas with high street tree equity score but relatively low tree equity score, such as some of the newer subdivisions in Elder Mills, suggest there is low tree canopy on private property compared with street tree planting.

Operationalizing Equity

Together, the two measures of tree equity can be used as an input into a coordinated planting strategy identifying where the City will endeavour to plant new street trees over the short-term. Tree equity is only one consideration in a viable planting strategy, as scores need to be considered against actual opportunities for planting on the ground. Often a lack of street trees is caused by limited planting space in the right-of-way. Creating new planting spaces in the public realm can be a solution, however this tends to be costly and should be balanced against opportunities for growing canopy in the private realm as well as prioritizing planting out the public realm in low equity areas where space for trees already exists.

2.8 Street Trees

Vaughan's street tree inventory, last updated in 2016, consists of approximately 130,000 trees. A majority of these trees (~70%), belong to seven genera (Figure 2-11). Maples are especially dominant, making up more than a quarter of the inventory alone, followed by lindens (Tilia sp.) and honey locusts (Gleditsia sp.). Norway maple (Acer platanoides), as a single species, constitutes 10% of the inventory. Ivory silk lilac (Syringa reticulata) and little-leaf linden (Tilia cordata) each exceed 5%.



Vaughan's street tree inventory by species and diameter **Figure 2-11.** class

In terms of age distribution, a significant portion—over 80%—of trees have a diameter at breast height (DBH) of less than 30 cm. This skew towards smaller trees is likely indicative of a relatively young inventory and likely due to the City's rapid urban growth over recent decades. The City might expect to see a larger share of larger-caliper trees as some of its newer subdivisions mature. This aging will impact the cost of maintenance, as larger, more mature trees on an activity cost basis tend to be more expensive to care for and remove than smaller-diameter specimen.

2.9 Woodland Ecosystems

Vaughan lies in the Mixedwood Plains ecozone, and along the transition between the Carolinian ecoregion to the south, and the Lake Simcoe-Rideau ecoregion to the north. The City experiences four distinct seasons with average temperatures ranging from 20°C in summer to -5°C in winter, and receives about 800 mm of annual rainfall. Summers tend to experience greater precipitation than the winter months. Climate change has brought a greater frequency and severity of drought, storms and other extreme weather

The Carolinian ecoregion to the south is primarily characterized by deciduous forests. Common species include sugar and red maple, yellow birch, beech, red and white oak, hawthorn, and basswood. In this ecoregion, high population density and a long history of land clearing to support agriculture and urban use means that most forests are fragmented "second-growth". Less than 13% of the land in the ecoregion is covered by native deciduous woodlands today.

What is a Woodland?

Ontario's Forestry Act defines "woodlands" based on a density of trees per hectare. The definition includes lands that have a minimum of

- a. 1,000 trees of any size,
- b. 750 trees with a diameter over five centimetres.
- c. 500 trees with a diameter over 12 centimetres, or
- d. 250 trees with a diameter over 20 centimetres.

Some land uses such as Christmas tree plantations are excluded form this legal definition. The Municipal Act applies this definition to areas that are one hectare or larger in size.

The City of Vaughan and York Region have included woodlands of at least 0.2 hectares in size in their Official Plan definitions. When determining "significant woodlands" protected through the Natural Heritage System, the City follows York Region's criteria-based approach. Woodlands can occur on public or private property throughout the City.

The Lake Simcoe-Rideau ecoregion is characterized by deciduous, coniferous, and mixed forests marking the transition between the Carolinian ecoregion and harsher boreal environments to the north. The Lake Simcoe-Rideau ecoregion is home to distinctive coniferous species such as eastern white pine, red pine, white cedar, black spruce, tamarack, and eastern hemlock, as well as deciduous species like red and sugar maple. Deciduous, coniferous, and mixed forests account for 16%, 5%, and 9% of the ecoregion, respectively, while urban development and agriculture occupy the balance. Forests in the ecoregion

face challenges from invasive forest pests and diseases, leading to significant declines of once-abundant tree species such as ash, elm, chestnut, and butternut.

The area is home to a wide range of important fauna, including the green heron, eastern kingbird, white-tailed deer, Virginia opossum, Midland painted turtle, yellow perch, and banded killifish. Many species at risk can be found in Vaughan's woodland habitats.

Woodlands in Vaughan

Vaughan's 3,300 hectares of woodland canopy make up 60% of the city's total canopy area. The City's Official Plan protects more than 85% of this forest area through Natural Heritage Policy. The City refers to woodland properties it owns and manages as "woodlots" to distinguish them from other woodlands, a naming convention that has taken hold in the community. Vaughan oversees 27 unique woodlots which contain a collective 180 hectares of woodland area. Vaughan's woodlots presently serve a balance of recreation and conservation community functions. The Toronto and Region Conservation Authority (TRCA) manages around 1,000 hectares of woodland canopy and 2,100 hectares of land area within the City. The remaining woodland canopy (around 1,200 hectares) is found on lands under private or other management.

Vaughan's Woodland Management Strategy

While this UFMP provides some direction for managing Vaughan's woodland ecosystems, a separate Woodland Management Strategy (WMS) has been prepared and contains strategic directions for the City's woodlands, with a special focus on the 27 community woodlots owned and managed by the City.





Part 3. What We Heard: Outcomes From Engagement

Public engagement is crucial to developing a communitydriven Urban Forestry Management Plan. The public was engaged through two rounds of engagement in 2023 to collect feedback during the development of this strategy. The first round of engagement took place in March-April and focused on gathering community values and goals, while the second took place in June revolved around finetuning the draft UFMP directions, goals, and strategies.

This section summarizes key findings from the public engagement through both rounds. Complete engagement summaries for both rounds are available in the Appendix.

3.1 Phase 1 Engagement

Approximately 950 residents and 10 organizations participated through various channels (online survey, mapping tool, art contest, open house, and stakeholder workshop).

Values

Nearly 500 respondents engaged with the survey tool offering through the first round of engagement. A majority of respondents prioritized the climate, environmental, and ecological benefits generated by Vaughan's urban forest. Also identified is that while a majority of respondents preferred streetscapes featuring with large, mixed-species trees, most currently reside near streets with smaller stature specimens.

Vision

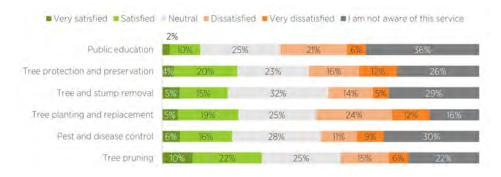
Respondents vision for the urban forest varied broadly, however key themes included more green spaces, expanded tree canopies, enhanced recreation opportunities, biodiversity, aesthetics, and environmental benefits like air and water quality (Figure 3-1).



Figure 3-1. Cloud of survey responses related to Vaughan's urban forest vision statement.

Satisfaction with Urban Forest Services

Survey respondents were also asked about their satisfaction with the different key service areas of Vaughan's current management program (Figure 3-2). Tree planting and replacement represented the service area with the lowest satisfaction, with a rate of dissatisfaction exceeding 35%. A significant number of respondents were either unaware or neutral about the City's services across most service areas, identifying opportunities for enhanced public education and outreach as an outcome from this Plan.



Satisfaction levels with current service levels for trees in Figure 3-2. parks and along streets (total respondents: 411).

Vaughan's urban forest vision statement was informed by the first phase of engagement and is:

"Our vision is for a healthy, growing, and sustainable urban forest canopy that supports biodiversity, human health, recreation, and community climate resilience to provide a greener future for generations to come."

"Cavalcade of Colours" by Amardeep Tandal (Acrylic), Vaughan Urban Forest Management Plan Art Contest: Honourable Mention (c. April 2023). Next page

3.2 Phase 2 Engagement

In the second phase of public engagement, nearly 200 individuals and 10 stakeholder organizations took part in various offerings such as online surveys, community open houses, stakeholder workshops, and community pop-up events. Feedback was solicited both on the draft vision and on the strategic framework now carried forward into Part Five of this Plan.

Support for Vision

Strong support existed for the draft vision, with more than 80% of respondents indicating strong or very strong support through the online survey.

When asked about support for developing a canopy cover target, 90% of survey participants support increasing the current 20% canopy cover, and 85% favour a canopy cover target. Development concerns were cited by those opposing an increase. York Region suggested a 25-35% canopy cover target for Vaughan in 2021.30

Support for the draft goals

Respondents were asked to prioritize goal areas through the online survey. More than 40% of respondents identified Goal 4 (protecting trees for future generations) as their priority, and Goal 3 (expanding the urban forest) was next, favoured by 28%.



Part 4. What We Face: Strengths, Challenges, & Opportunities

Part 4. What We Face: Strengths, Challenges, & Opportunities

There are several key issues influencing urban forest management in Vaughan. The Strengths, Challenges, and Opportunities put forward following have each been integrated into the program recommendations put forward through UFMP strategic framework and action plan.

4.1 Strengths

Corporate Data Standards

Vaughan has demonstrated a commitment to maintaining high standards for public data, as reflected by its achievement of three ISO certifications from the World Council on City Data (WCCD). This standard sets a precedent for data-driven decision-making that can be applied to urban forest management. Such certifications indicate that the city has existing processes and standards in place to support data collection and analyses; these approaches could be extended to improve the quality and completeness of urban forestry data.

Partner Organizations

There is interest from the community and stakeholders in the urban forest planning process, as evidenced by participation rates in UFMP engagement. Opportunities for partnership with community-facing organizations like the Local Enhancement & Appreciation of Forests (LEAF) and the Toronto Region Conservation Authority (TRCA) can support a significant resource in maintaining a healthy and resilient urban forest as well as promoting community stewardship of the urban forest. Collaborations with York Region, a long-time leader in urban forest management

and stewardship, also offers a significant resource in implementing this Plan.

4.2 Challenges

Climate Change

Climate change poses a significant threat to the health and sustainability of Vaughan's urban forest. Increasing temperatures, more frequent extreme weather events, and fluctuating precipitation patterns will continue to contribute to increased tree stress, health issues, and mortality. Extreme weather events can invoke weeks of cleanup; the derecho on May 21, 2022 resulted in more than 1,000 service calls and cleanup efforts across 800 locations in the city, and weeks of elevated work order volumes. The urban forest management currently lacks proactive measures to combat these effects, making it more vulnerable to the adverse impacts of climate change.

Resourcing

Vaughan's urban forest management program is at present primarily reactive in nature, dealing with issues as they arise rather than seeking to prevent or mitigate their occurrence. This approach is often both resource intensive and resource inefficient, as opportunities for earlier, less costly maintenance interventions are often missed. The current level of resourcing makes it challenging to transition to a more proactive management approach that could be more efficient and effective in the long term.

FUTURE CLIMATE WILL BE...



WARMER

- Warmer average temperatures
- More hot days (above 30 °C)
- Milder winters
- More frequent and longer heat waves
- Longer, warmer growing seasons



WETTER

- Increased annual precipitation, especially in the winter
- Increased frequency of heavy precipitation events



WILDER

- Potential changes in frequency and intensity of extreme weather events
- More freezing rain, hail
- More high wind gusts

YORK REGION CLIMATE PREDICTIONS BY 2050:24

- temperature increase by 3.3°C
- 3x the days with temperatures above 30°C
- **33%** increase in the frequency of heavy precipitation
- more frequent rain, hail, freezing rain, snowstorms

THIS IS LIKELY TO LEAD TO ...



LESS MOISTURE AVAILABILITY

Evapotranspiration rates will increase relative to precipitation, resulting in drier soils and vegetation



MORE PESTS AND INVASIVE SPECIES

Pests may reproduce more rapidly and more often. Trees and ecosystems may be more vulnerable to attack and invasion



MORE EXTREME WEATHER EVENTS

Heat, extreme precipitation, freezing rain, heavy wet snow, and other events may happen more often leading to more tree damage



EARLIER MELTWATER

Faster snowmelt will result in earlier peak spring flow and flooding and lead to drier conditions later in the summer



Pest, Diseases, and Invasive Species

Pests, diseases, and invasive species are an ongoing threat in urban forests. Emerald ash borer's arrival (EAB) resulted in the removal of thousands of municipal ash trees between 2010 and 2020. Though that threat has now largely subsided, there exists a range of contemporary forest health concerns including oak wilt, Asian longhorned beetle, hemlock woolly adelgid, beech bark disease, and several others. Invasive plants such as buckthorn, Norway maple, invasive honeysuckle and dog-strangling vine, can each threaten local biodiversity through their varied adaptations that give them a competitive edge over native vegetation. Many of these are present in Vaughan's woodland environments, but are not managed at present.

Development Pressure

Vaughan's population has grown from a community of only 15,000 in the 50 years ago to one of more than 320,000 today. Growth in Vaughan has been characterized by low-density suburban development over past decades. Growth moving forward is likely to feature elements of both intensification as well as continued greenfield-type development. Regardless of its specific nature, increasing competition for urban space in new development threatens the extent and vigour of Vaughan's urban forest. The City will continue to grow, but there needs to be thoughtful consideration for the inclusion of trees in increasingly tight urban environments, particularly where Vaughan is a community that would like to see its canopy grow over time.

OAK WILT

TYPE: fungal disease

TARGET: all oak species, red oak group (pin, red, black) most susceptible

SIGNS AND SYMPTOMS:

- leaves dull green, brown or vellow
- premature leaf fall
- · discoloration progression from edge to middle of leaf
- fungal mats (white, grey, or black) under bark with fruity smell
- vertical bark cracks along the trunk

NOTES: Oak wilt was first confirmed in Niagara Falls in 2023. If you suspect oak wilt please contact service@vaughan.ca, or 905-832-2281.





Encroachment

Unauthorized encroachments into city-owned property pose a unique set of challenges for urban forest management. Encroachment in Vaughan most often involves the development of unauthorized trails, rearvard expansions into public woodlands, landscaping of boulevards in such a way so as to negatively impact tree health, or the dumping of trash into woodland areas. Issues of encroachment are often challenging to stay on top of and manage, generally requiring elements of both education and enforcement in most optimal solutions.

4.3 Opportunities

Climate Change Adaptation and Urban Forest Resilience

A transition from a reactive to a proactive maintenance model would build urban forest resilience. In a proactive model, regular assessment and preventative maintenance help to identify and mitigate tree-related health risks before they escalate into larger problems. This shift not only extends the life expectancy of our urban trees but also tends to mitigate the costs associated with storm and extreme weather cleanup.

Coupled with a plan for enhancing the resilience of urban growing conditions, a proactive management program offers a pathway to not just adapt to the challenges of urban development and climate change, but for the urban forest to thrive in spite of them.

Pest and Disease Management

Maintaining a genetically diverse urban forest could act as a natural defense mechanism against the spread of specific pests and diseases. Since pests and diseases usually target a specific range of host species, a diverse urban forest could limit the spread and impact of such threats.



Resourcing Optimization

By investing more heavily into proactive tree maintenance and management, the City would be extending the useful life of the City's urban trees, thereby minimizing the public resources spent funding costly removal, replacement and replanting activities. Supporting tree maturity enhances the public services (e.g., cooling, aesthetics) generated by them, and supports improved contributions toward the City's canopy cover target.

Development Standards and Regulatory Tools

There is an opportunity to refine the range of regulatory tools, and development-related processes, to enhance the integration of urban trees with the City's intensifying urban form. Policy tools, by-laws, standards, and guidelines can help balance the competing needs for development and green infrastructure, without sacrificing housing availability or affordability in increasingly tight urban environments.

Data-Driven Decision Making

Vaughan can improve its data collection and monitoring standards within the urban forestry space. A current and up-to-date street tree inventory is critical toward supporting a data-driven shift toward a proactive maintenance regimen. Organizational partnerships with York Region and the Toronto and Region Conservation Authority (TRCA) could be leveraged to enhance the City's inventory standards and monitoring processes within woodland environments.

CASE STUDY

The City of London's Neighbourhood Tree Matching Fund (treeME) helps to build and strengthen London neighbourhoods through encouraging neighbourhoodlevel and resident-led tree planting. With the support of treeME, neighbourhood groups can initiate, manage and implement tree planting projects on private land that can help ensure a sustainable urban forest. Through treeME, residents and nonprofit organizations can apply for funding toward planting trees on private property. Through treeME, applicants must match 25 percent of the total requested amount per project through a combination of volunteer labour, donated services, donated materials, supplies, and other funds raised. In 2023, \$200,000 is available in treeME funding to be allocated to successful applicants, with a maximum allocation of \$50,000 per project.

Education

Enhanced educational, outreach, and stewardship offerings can improve tree maintenance and management outcomes on private land, can build critical community support for urban forest management, and importantly, develops one of the City's largest urban forest management resources—its people. Since roughly 60% of Vaughan's canopy is privately owned, a developed approach to engagement will be critical to meeting any future-facing canopy cover target.

Part 5. Where We're Going: The Vision, Canopy Cover Target, and Strategic Framework

Vaughan's Urban Forest Vision

Our vision is for a healthy, growing, and sustainable urban forest canopy that supports biodiversity, human health, recreation, and community climate resilience to provide a greener future for generations to come.


Part 5. What We Want: The Vision, Goals, and Targets

5.1 Setting a Canopy Cover Target

Tree canopy cover is an accessible metric that supports a broad evaluation of the effectiveness of a community's urban forest management practices. Monitoring canopy cover against a target can support decision-making in design, policy, master planning, regulation, and other areas.

Vaughan's Canopy Cover Target:

20% Canopy Cover and 12% Woodland Cover in 2019



Vaughan's Canopy Cover Target is 25% by 2051

This means planting 1400 new trees per year in City-owned boulevards and urban parks, growing 70 additional hectares of tree canopy in TRCA Woodlands by 2051, and increasing tree planting along Regional Roads as well as across private property of all types in the City.

To Achieve 14% Woodland Canopy by 2051...

The City would need to increase woodland area by 500 hectares within the next three decades. To do so would require significant conversion of private urban and rural land uses back to a forested state. There is not enough vacant land available in City and TRCA landholdings to achieve a 14% woodland cover target, recommended by York Region's 2021 State of the Urban Forest Report.

Still, it is important to understand that while progress toward a canopy cover target can be an effective measure of a community's urban forest management successes. canopy cover relative to a target is not a comprehensive indicator of the health of the urban forest, nor the effectiveness of a community's asset management practices. The monitoring plan complements the canopy cover targets with other performance measures.

Methods for setting canopy cover targets have evolved over the years. In 1997, the non-profit organization American Forests advocated for a universal benchmark of 40% canopy cover for municipalities located in forested ecoregions. This recommendation was withdrawn in 2017. acknowledging that a one-size-fits-all target is no longer supported by current research.

Recent developments, like the introduction of the 3-30-300 Rule by the Nature Based Solutions Institute, offer enhanced frameworks that can guide urban forest planning at a neighborhood scale. The when setting canopy cover targets, municipalities are now advised to consider a spectrum of factors including existing canopy cover, local climatic conditions, population density, present and future land use, and regulatory policies regarding trees.³²

York Region's 2021 State of the Forest report proposed Vaughan adopt a city-wide canopy cover target between 25% to 35%, and a woodland cover target from 14% to 17%. These recommendations served as a valuable frame





The 3-30-300 rule illustrated. Figure 5-2.

of reference while considering a canopy cover target in Vaughan.

Modelling of canopy change was undertaken to understand Vaughan's urban forest canopy change over time given different rates of tree removal, replacement, and planting. Modelling was sensitive to land uses and ownership structures that exist within Vaughan, as well as estimates of the supply of suitable planting space currently found within those land uses. Modelling suggests that planting at a rate of 1400 net new trees per year over 30 years would be needed across City-owned boulevards and parks to achieve 25% city-wide canopy cover. This number is believed to be well within the available supply of planting spaces over the time period. A planting plan can confirm the suitability of specific sites free from conflict with park programming or other land uses and infrastructure.

Net new planting refers to the new trees planted in addition to replacement trees that also must be planted to fully offset any canopy losses taking place. Modelling assumed a rate of canopy removal and replacement of 0.3% per

year. Efforts by the City will need to be accompanied by increased tree canopy on all other land uses in the City. Some of this increase can be secured through retaining existing trees and allowing them to grow; however, it will also require new voluntary tree planting in partnership with the community as well as through development requirements.

5.2 Vaughan's UFMP Strategic Framework

The following sections contains the strategic framework for Vaughan's urban forest management plan. The strategic framework consists of five high-level goals, 14 supporting strategies, and 75 implementing actions (as well as subactions in some cases). Collectively this framework and the specific program actions contained within it are designed to achieve the community's unique vision for its urban forest, as was identified through two phases of public engagement. Each strategy is paired both with a quantitative measure for monitoring progress toward its implementation, as well as a relevant target that can be achieved by full implementation of the strategy. See the following page for a summary of the Strategic Framework.

Strategic Framework



Goal 1: Prioritize good program governance

Strategy 1: Continue to strengthen and develop program governance, build urban forest collaboration, and develop the City's urban forestry reputation amongst peer programs.

Strategy 2: Ensure program resourcing is sufficient to broadly implement the UFMP. **Strategy 3:** Integrate all urban forest asset classes into the City's broader asset management approach.

Strategy 4: Prioritize equity in program delivery and operational planning.



Goal 2: Maintain a healthy and safe urban forest

Strategy 5: Formalize monitoring, reporting, and review standards and processes.

Strategy 6: Transition from a reactive to a proactive urban forest management paradigm. **Strategy 7:** Formalize the City's approach to managing risk across all urban forest asset

Strategy 8: Develop a fulsome approach to managing tree health issues, including pests, invasive species, and disease.



Goal 3: Expand the urban forest canopy and associated benefits

Strategy 9: Ensure design, development, and planning processes are supporting the desired urban forest outcomes.

Strategy 10: Increase the rate of new tree planting to support achievement of the canopy cover target.

Strategy 11: Prioritize forest restoration and biodiversity conservation.



Goal 4: Protect trees and woodlands for future generations

Strategy 12: Ensure the City's regulatory tools. standard processes, and compliance measures are consistently lending to desired outcomes in terms of tree protection.



Goal 5: Partner in urban forest stewardship

Strategy 13: Utilize community capacities to build urban forest management capacities. **Strategy 14:** Improve educational programming to build public awareness and understanding of the benefits of the urban forest and its management.



Goal 1: Prioritize good program governance

Encourage and support procedures, relationships, systems and capacities that support Sustainable Urban Forest Management both within Vaughan and as a profession.

Strategy 1: Continue to strengthen and develop

program governance, build urban forest collaboration, and develop the City's urban forestry reputation amongst peer

programs.

Indicator: Third-party certification(s).

Target: City's urban forest management program

(or component) is third-party certified.

Action 1-1. Consider pursuing SFI certification for Vaughan's urban forest management

program.

Action 1-2. Continue to seek out and participate in

research partnerships and collaborations, including with institutions such as Vineland,

Universities, and Colleges.

Action 1-3. Continue to prioritize staff professional

development and participation in industry organizations, programs, and events (e.g., professional boards, conference attendance

and presentations).

Action 1-4. Cultivate collaborative partnerships with utility providers to enhance standards and practices regarding tree pruning, planting, and protection, and mitigate potential conflicts between trees and existing/new utilities.

Action 1-5. Establish an interdepartmental working group on urban forestry to meet minimally twice a year to share updates of the UFMP implementation and identify and address barriers and challenges in implementation.

Action 1-6. Partner with York Region Public Health Unit to develop local trails for forest therapy and designation through the Global Institute of Forest Therapy (GIFT).

"Hills of Clover" by Atara Hiller (Pen on Paper), Vaughan Urban Forest Management Plan Art Contest: Honourable Mention (c. 2022-23).

Strategy 2: Ensure program resourcing is sufficient to

broadly implement the UFMP.

Indicator: Funding \$ per street tree, per year.

Target: \$23.30, per inventory tree, per year.

Action 2-1. Examine current staffing levels, and consider hiring new role(s) within PFHO to address the capacity gaps and provide additional supports for the implementation of the UFMP.

- Action 2-2. Examine current funding levels to ensure that resourcing is sufficient to maintain existing urban forest assets, is scaled as new assets are added, and that funding is adjusted where needed to implement the UFMP.
- Action 2-3. Explore external funding opportunities, such as grants and donations, to support the urban forest programs and implementation of UFMP.
- Action 2-4. Establish a Canopy Reserve Fund through by-law, direct operating budget surpluses and cash-in-lieu fees collected through the Tree Protection By-law or through development processes to that fund, and establish guidelines for the fund's use.



Strategy 3: Integrate all urban forest asset classes

into the City's broader asset management

approach.

Indicator: Trees in "poor" or "very poor/dead"

condition

Target: < 2.5% of the inventory population.

Action 3-1. Establish minimum levels of service targets across different urban forestry asset classes.

Action 3-2. Establish a life-cycle costing approach for street tree assets, aligned with level of service commitments, to inform financial planning for maintenance and renewal.

Action 3-3. Continue to integrate all classes of urban forestry asset (incl. woodlands) into the City's asset management framework.

Action 3-4. Develop urban tree asset condition assessment protocols consistent with the industry tree care standards such as the ANSI A300 standards.

Action 3-5. Ensure current urban forest inventory information is available to support asset management integration and sustainable urban forest management operations.

Strategy 4: Prioritize equity in program delivery and

operational planning.

Indicator: Tree Equity Score.

Target: No score < 90.

Action 4-1. Prepare a formalized planting strategy which prioritizes planting efforts to areas of the city

with relatively low tree equity.

Action 4-2. Ensure the design of forestry-related engagement and educational programming is accessible to all members of the community.

Action 4-3. Work together with Indigenous peoples to identify and support culturally sensitive urban forest and woodland management practices.

Action 4-4. Pilot the concept of food forests in partnership with the TRCA and community partners, supporting both equity outcomes and broader community engagement, education, and outreach



Goal 2: Maintain a healthy and safe urban forest

Leverage urban forest monitoring and maintenance practices supported by industry best practices and third-party certification standards.

Strategy 5: Formalize monitoring, reporting, and

review standards and processes.

Indicator: Street tree inventory cycle.

Target: Seven-year iterative.

Action 5-1. Record tree mortality and failure rates in the City's inventory. Where there are repeated issues, conduct site assessments to inform species changes, soil profile rebuilding, or other management interventions.

Action 5-2. Track tree removals and replacements permitted under the City's Tree Protection By-law or through Planning Act approvals.

Action 5-3. Explore opportunities to support and partner in regional and TRCA-led urban forest monitoring programs and procurement (e.g, LiDAR an orthoimagery acquisition).

Action 5-4. Prepare reporting on the State of Vaughan's Urban Forest every five years to provide the latest information about the conditions of City's urban forest, its management, and UFMP implementation.

Action 5-5. Review the UFMP and WMS after ten years and update the actions informed by the recurring State of the Urban Forest reports. Develop a new UFMP and WMS coinciding with the horizon of this plan (2043).

Action 5-6. Update the City's woodlot management plan(s) on a five-year iterative cycle to ensure content and short-term prescriptions remain current and relevant.

Action 5-7. Monitor tree mortality and failure rates and where there are repeat issues, conduct site assessments to inform species changes, soil profile rebuilding, or other management interventions.

Action 5-8. Prepare an annual staff report for information identifying which UFMP and WMS actions were implemented over the past 12 months, as well as an updated program report card.

Strategy 6: Transition from a reactive to a proactive

urban forest management paradigm.

Indicator: Grid pruning cycle.

Target: Seven-year iterative.

Action 6-1. Shift to proactive a seven-year pruning cycle for urban street trees.

Action 6-2. Establish a young tree training program that enables structural pruning in the third, fifth, and seventh year following planting.

Action 6-3. Extend the watering of public trees from the first two years (as is warrantied) to five years after planting.

Strategy 7: Formalize the City's approach to managing risk across all urban forest asset classes.

Indicator: CRM Calls for Tree Inspection/Obstruction/

Risk

Target: < 2,000 annually.

Action 7-1. Formalize a tree risk management policy that applies to all urban forestry asset classes.

Action 7-2. Document operational procedures for risk inspection, frequency, resolution timeframes, qualifications, and documentation to reflect the industry best practices such as the Best Management Practices (BMPs) by the International Society of Arboriculture and Tree Care Industry Association's A300 standards.

Strategy 8: Develop a fulsome approach to managing tree health issues, including pests, invasive

species, and disease.

Indicator: Street tree diversity.

Target: Population consisting of < 10% of any

single genus and < 5% of any single

species.

Action 8-1. Formalize the City's approach to pest

management through an integrated pest

manage (IPM) policy.

Action 8-2. Increase diversity within the City's street tree population by limiting the planting of

overrepresented species and genera.



Goal 3: Expand the urban forest canopy and associated benefits

Grow Vaughan's urban forest toward achievement of 25% tree canopy cover by 2051 and an aspirational target of 14% woodland cover over that same period.

Strategy 9: Ensure design, development, and planning

processes are supporting the desired

urban forest outcomes.

Indicator: Canopy cover target

Target: 25% by 2051.

Action 9-1. Include the City's 25% city-wide canopy cover target and 2051 horizon as a policy in the Official Plan, Urban Design Guidelines, and other important strategic initiatives (e.g., the Greenspace Strategic Plan, Asset Management Plans), and look to integrate canopy cover targets into the development process.

Action 9-2. Support urban forest management within the City through policy language in the Official Plan that supports urban forest management at a high level.

- Action 9-3. Prioritize parkland dedication as land dedication that is unencumbered (free of underground structures) over encumbered lands (e.g., strata parks). In areas of higherorder intensification-type development where strata parks will be accepted as part of the development process, consider opportunities to formalize a minimum proportion of parkland dedicated that is free of encumbrances.
- Action 9-4. Update the City's zoning by-law to include provisions that are tree-supportive.
- Action 9-5. Explore updates to the City's engineering design criteria & standard drawings to yield better outcomes in tight urban and suburban streetscapes.
- Action 9-6. Review the City's Sustainability Metrics Program, and consider opportunities for strengthening the relative position of urban trees and green infrastructure within that framework.

- Action 9-7. Review the City's current planting list and ensure that included species are 1. non-invasive, and 2. are not significantly overrepresented.
- **Strategy 10:** Increase the rate of new tree planting to support achievement of the canopy cover target.
- **Indicator:** Rate of tree planting in City parks and boulevards.
 - **Target:** 1400 **net new** trees, per year.
- Action 10-1(A). Encourage private landowners with significant woodland holdings to participate in sustainable woodland management through subsidy programs such as the MFTIP.
- Action 10-2. Explore opportunities for partnership with the TRCA and LEAF to pilot the planting. monitoring and maintenance of a Miyawaki forest.
- Action 10-3. Launch a free tree giveaway program to encourage tree planting on private land. Consider opportunities for partnership with York Region, the TRCA, and LEAF and program delivery.
- Action 10-4. Continue to support and develop partnerships with LEAF and York Region toward growing canopy cover on private land.

- Action 10-5. Support rates of tree planting on key classes of land uses toward achievement of a 25% canopy cover and 14% woodland area by 2051.
- Action 10-6. Explore strategic partnerships with LEAF toward enhancing canopy cover on private land.
- Action 10-7. Explore strategic partnerships with York Region and LEAF toward enhancing canopy cover and tree planting on industrial, commercial and institutional (ICI) campuses.
- **Strategy 11:** Prioritize forest restoration and biodiversity conservation.
 - **Indicator:** Biodiversity Conservation Woodlot Management Plan Scores.
 - **Target:** >75% of woodlot assets score 3 ("fair") or greater.
- Action 11-1. Prepare woodlot management plan(s) for the remaining 26 woodlots the City does not yet have a woodlot management plan for.
- Action 11-2. Undertake ecosystem restoration consistent with the findings and prescriptions of the City's Woodland Management Strategy and accompanying Woodlot Management Plans.
- Action 11-3. Develop a Biodiversity Strategy to help inform restoration sequencing and priority areas for future acquisition and/or afforestation.

Action 11-4. Develop operational standards for woodland trail design, development and maintenance.





Goal 4: Protect trees and woodlands for future generations

Ensure tree protection requirements and processes within the City are lending to the right balance between regulation and supporting continued community growth.

Strategy 12: Ensure the City's regulatory tools, standard processes, and compliance measures are

consistently lending to desired outcomes

in terms of tree protection.

Indicator: City-wide canopy cover.

Target: 25% by 2051.

- Action 12-1. Consider updates to the City's tree protection protocol to formalize the handling of circumstances where the protocol can't be satisfied as part of a capital project.
- Action 12-2. Track tree removals and replacements permitted through the development approval process.
- Action 12-3. Explore potential partnerships with LEAF toward realizing better outcomes through tree replacement requirements on private land.
- Action 12-4. Develop a municipal licensing program for arborists and tree care companies.

- Action 12-5. Review and update the City's Tree Protection By-law (052-2018).
- Action 12-6. Require applications for development identify the mature canopy area that would be lost and replaced through development proposal.
- Action 12-7. Require specific tree protection hold-backs for contractors working around public trees as part of City projects.
- Action 12-8. Develop the City's approach to managing issues of encroachment where they impact urban trees
- Action 12-9. Review and update tree-related language used in the City's subdivision and/or site plan agreements.
- Action 12-10. PFHO to undertake annual reviews of critical regulatory materials and be involved in any regulatory or policy updates that intersect with urban trees.



Goal 5: Partner in urban forest stewardship

Spread awareness, support urban forestry education, and leverage community capacities and partnerships in implementing this Urban Forest Management Plan and the City's Woodland Management Strategy.

Strategy 13: Utilize community capacities to build urban forest management capacities.

Indicator: Volunteer hours per year.

Target: 1,000 per year.

Action 13-1. Establish Community Boards/Committees to involve community groups and members in Vaughan's urban forest stewardship and management.

Action 13-2. Implement an "adopt-a-tree" program.

Action 13-3. Establish an "honour roll" of trees, maintain the honour roll in a public forum, such as the City's website.

Action 13-4. Continue to develop and resource the City's Green Guardians program.

Action 13-5. Develop and implement programs that leverage community capacity to support urban forest monitoring, invasives removal, and planting. Work with the TRCA and other levels of government where possible.

Strategy 14: Improve educational programming to build public awareness and understanding of the benefits of the urban forest and its management.

Indicator: City-sponsored or led urban forest education events, per year.

Target: Four events.

Action 14-1. Prioritize the ongoing development and upkeep of PFHOs web page as a hub for information, education, and news.

Action 14-2. Offer urban forest walks to improve people's access to and understanding of Vaughan's urban woodlands.

Action 14-3. Share the urban forest inventory online (e.g., through a web map).

Action 14-4. Expand publicly available educational resources on pests, diseases and invasive species.




- Action 14-5. Partner with York Region to engage with School Boards toward delivering a treerelated programs and outreach, and identify champion teachers and classrooms to support urban forestry events.
- Action 14-6. Partner with the Vaughan Public Libraries to provide community education through initiatives such as the Story Walk Program.
- Action 14-7. Develop partnerships with community organizations and non-profits such as LEAF to build capacity toward the delivery of community outreach and educational activities.

5.3 The Action Plan

The following pages contain the full action plan for the City of Vaughan's Urban Forest Management Plan. Specific actions are itemized and the departments with a vested interest in each action are identified. In addition, a timeframe to implementation has been identified, as well as an estimated financial commitment, a type, and a priority level. The following is a full summary of values contained to each of those fields:

Vested Interest		Financial Commitment		
PFHO	Parks, Forestry, and Horticulture Operations	\$	Staff time or otherwise < \$10,000	
PIPD	Parks Infrastructure Planning and	\$\$	\$10,000 - \$50,000	
	Development	\$\$\$	\$50,000 - \$150,000	
DENG	Development Engineering	\$\$\$\$	Needs an estimate or otherwise > \$150,000	
REST	Real Estate Services			
DPLN	Development Planning	Type		
PPLN	Policy Planning and Special Programs	BLPL	Actions which involve the adoption of new	
LEGL	Legal Services		or revised by-laws or policy.	
IPAM	Infrastructure Planning and Corporate	MNTR	Actions which support ongoing monitoring	
	Asset Management		or reporting on the City's urban forest or	
FINS	Financial Services		the implementation of this Plan.	
CMSR	Community Services	PCDR	Actions which involve both formal and	
OCIO	Office of the Chief Information Officer		informal procedural outcomes.	
CSCO	Corporate and Strategic Communications	PRGM	Actions which broadly relate to the City's	
ECDV	Economic Development		urban forest management program.	
TRCA	Toronto and Region Conservation Authority	RSRC	Actions which relate to the development of	
	(External)	CDEC	new or use of existing program resources.	
YORK	York Region (External)	SPEC	Actions which invoke technical	
ALL	All internal (City of Vaughan) interests		requirements for different program elements.	
Timeframe		STWD	Actions which propose the development of different stewardship or community	
SHORT	1 - 5 years		outreach outlets.	
MID	6 - 10 years		odificacii odilota.	
LONG	11 - 20 years			



STDY Actions which invoke the development of

supplemental studies, plans or strategies in

support of the City's urban forest.

PTNR External partnerships supporting urban

forest management and the implementation

of the UFMP.

Priority

HIGH

No priority ranking indicates that the action is not a priority over the first ten years of implementation and may be prioritized at a future date or otherwise implemented as capacities permit.

YES

Indicates that an action is a priority over the first ten years of the UFMP's

implementation.

Indicates an action is critical to UFMP implementation over the first ten years, and should be a forefront priority in financial and resource planning.

Table 5-1 City of Vaughan UEMP action plan

Action			Туре	Vested Interest	Timeframe	Priority	Ant. Cost	
Goal 1: Prioritiz	e goo	d program governance						
		to strengthen and develop progra reputation amongst peer programs		build urban forest collab	ooration, and dev	elop the City	's urban	
Action 1-1.		sider pursuing SFI certification for ghan's urban forest management	PRGM	PPLN, PFHO	MID		\$	
	-	iram.	Why: The Sustainable Forest Institute's urban and community forestry certification will identify a certification scheme based on some of the best practices in urban forest management. Achieving SFI certification will therefore provide evidence of the City's leadership in managing its urban forest. SFI certification is expected to be expedited for communities currently holding Tree Cities of the World or other third-party certifications, meaning Vaughan could potentially achieve certification through incremental improvements.					
Action 1-2.	Continue to seek out and participate		PTNR	PFHO	SHORT		\$	
	colla instit	search partnerships and borations, including with cutions such as Vineland, ersities, and Colleges.	-	ch and development bene /aughan stays at the cutti dvances.				
Action 1-	-2(A).	Participate in climate-adapted	STDY	PFHO	MID		\$\$	
	seed transfer, provenance, and species trials for both urban and woodland plants.		Why: Some native species and provenances may face challenges given future climate conditions. More research on plant adaptability will support the City in building the climate resilience of its urban forest (including in woodland areas).					
Action 1-3.		inue to prioritize staff professional	PRGM	PFHO	SHORT		\$	
	development and participation in industry organizations, programs, and events (e.g., professional boards, conference attendance and presentations).		Why: Prioritizing professional development and staffs' broad investment in the urban forest management industry supports the reputation of the City's program, supports the City's program being informed by current best practices, and develops a professional network that the staff can draw on for a variety of purposes.					

tion			Type	Vested Interest	Timeframe	Priority	Ant. Cos	
Action 1-4.		vate collaborative partnerships	PRGM	PFHO, ENGN	MID		\$	
	stand prun mitig	utility providers to enhance dards and practices regarding tree ing, planting, and protection, and gate potential conflicts between and existing/new utilities.	significantly i	o working relationships wi mprove life cycle outcome for space in urban growing	s for urban trees			
Action 1-5.		olish an interdepartmental	PCDR	ALL	SHORT	HIGH	\$	
Asking 1.6	meet upda and i	ting group on urban forestry to to minimally twice a year to share ates of the UFMP implementation dentify and address barriers and enges in implementation.	sharing, as we forest manag	rking group will provide a ell as discussion of challen ement. Regular meetings d across departments.	ges and opportui	nities related t	o urban	
Action 1-6.	Partner with York Region Public Health Unit to develop local trails for forest		PTNR	PPLN, PFHO, PIPD	LONG		\$	
		apy and designation through the al Institute of Forest Therapy T).	bathing," proi environments facilitating sti mood. Partne	therapy, inspired by the Ja motes healing and wellnes s. Led by trained guides, it ress reduction, improved a erships with York Region P prest therapy as a means o	s by immersing ir emphasizes a mi ttention, enhance ublic Health Unit	ndividuals in n ndful sensory ed immunity, a may identify o	atural experience, nd elevated opportunitie	
rategy 2: En	sure pi	rogram resourcing is sufficient to b	roadly implem	ent the UFMP.				
Action 2-1.		nine current staffing levels, and constional supports for the implementati			Idress the capaci	ty gaps and p	rovide	
Action 2	-1(A).	Utilize students and internships	RSRC	PFHO, FINS	SHORT	HIGH	\$\$\$\$	
		to build project-driven and temporary capacities within PFHO.	Why: Internships can be used to build temporary, often project-driven capacities within a forest management program. In addition to labour benefits, these roles are important training opportunities, and develop relationships with the next generation of urban forestry professionals.					
			are important	t training opportunities, an	d develop relatio			
Action 2	-1(B).		are important	t training opportunities, an	d develop relatio			

Action			Туре	Vested Interest	Timeframe	Priority	Ant. Cost		
Action 2	-1(C).	Establish formal woodland management capacity within	RSRC	PFHO, FINS	SHORT	YES	\$\$\$\$		
	the within PFHO.		management Formalized ca	n currently has no capacit program, or implement th pacity to manage Vaugha implementation and to ta nd areas.	ie City's Woodlan an's woodlands w	d Managemer ould position	nt Strategy. the City to		
Action 2-2.		nine current funding levels to	RSRC	PFHO, FINS	SHORT	YES	\$		
	main is sca that	re that resourcing is sufficient to tain existing urban forest assets, aled as new assets are added, and funding is adjusted where needed aplement the UFMP.	Why: Vaughan's urban forestry program is currently constrained by resources. Ensuring PFHO resourcing scales with program scope and demands is core to good program governance.						
Action 2-3.	Explore external funding opportunities,		RSRC	PFHO, ECDV	SHORT	YES	\$		
	supp	as grants and donations, to ort the urban forest programs and ementation of UFMP.	Leveraging gr	n's urban forestry program ants and external funding program capacity, and cal	opportunities to	develop the p	orogram can		
			-	cure funding sources for to ent funds such as the Gred			-		
Action 2-4.		olish a Canopy Reserve Fund	RSRC	PFHO, LEGL, FINS	SHORT		\$		
	through by-law, direct operating budget surpluses and cash-in-lieu fees collected through the Tree Protection By-law or through development processes to that fund, and establish guidelines for the fund's use.		better suppor improvements	zing a fund for the collecti t such activities as tree plants, restoration, and other prough the collection of cash	anting, site prepa rocesses that enh	ration, right-c	-		

Action			Туре	Vested Interest	Timeframe	Priority	Ant. Cos
Strategy 3: Int	egrate	all urban forest asset classes into	the City's broa	der asset management ap	proach.		
Action 3-1.		olish minimum levels of service	PRGM	PFHO, FINS, IPAM	SHORT	YES	\$
	_	ets across different urban forestry classes.		izing levels of service helps ommitment and ensure the			
Action 3-2.		plish a life-cycle costing approach	PRGM	PFHO, FINS, IPAM	SHORT	HIGH	\$\$
	of se	reet tree assets, aligned with level rvice commitments, to inform cial planning for maintenance and wal.	integration ar	cle costing for street tree as nd supports the City in esta ce commitments.			
Action 3-3.		inue to integrate all classes of	PRGM	PFHO, FINS, IPAM	SHORT	YES	\$
	urban forestry asset (incl. woodlands) into the City's asset management framework.		-	management planning is a poward the maintenance of p		establishing	levels of
Action 3-4.	Develop urban tree asset condition		PCDR	PFHO, FINS, IPAM	SHORT		\$
	the ir	ssment protocols consistent with ndustry tree care standards such e ANSI A300 standards.	Why: Conditi	on can be used to prioritize	e maintenance a	ctivities and ir	nvestment.
Action 3-5.		re current urban forest inventory inf n forest management operations.	formation is ava	ailable to support asset mar	nagement integr	ation and sus	tainable
Action 3	-5(A).	Update the City's street tree	RSRC	PFHO, IPAM	SHORT	YES	\$\$\$\$
		inventory on an iterative seven- year cycle (15% of inventory, per year), aligned with the grid pruning program.	•	ent and complete tree inven intenance regimen and a ke	•		
Action 3	-5(B).	Expand the City's inventory of	RSRC	PFHO, PIPD, IPAM	LONG		\$\$
		trees to include most urban park trees.	case with stre	park trees are managed in a eet tree assets, current info would support monitoring a	rmation support	s data-driven	

Action			Туре	Vested Interest	Timeframe	Priority	Ant. Cost		
Action 3	-5(C).		RSRC	PFHO, TRCA, IPAM	MID	YES	\$\$\$		
		inventory within City woodlots.	Why: Maintaining an inventory program within the City's woodlots helps to inform their sustainable management and supports asset management integration.						
Action 3	-5(D).	Require geospatial inventory	RSRC	PFHO, OCIO	MID		\$		
		information be provided to the City for any public trees that will be assumed following the end of a development process.		y can ensure the inventory umed trees be identified thi			rough		
Strategy 4: Pri	oritize	equity in program delivery and op	erational planı	ning.					
Action 4-1.		are a formalized planting strategy	PCDR	PFHO, PPLN	SHORT	YES	\$\$\$		
		h prioritizes planting efforts to s of the city with relatively low tree cy.	and health dis	pan forest can be used to susparities while enhancing of we equity area presents a so oports environmental justice	verall community cially responsible	y well-being. F e approach to	Prioritizing urban		
Action 4-2.		re the design of forestry-	PRGM	PPLN, PFHO	SHORT		\$		
	related engagement and educational programming is accessible to all members of the community.		Why: Ensuring forestry-related education and outreach programs are designed to facilitate the participation of all members of Vaughan's community is important in ensuring program delivery and offerings are serving the community in an equitable fashion.						
Action 4-3.		k together with Indigenous	PTNR	PFHO	MID		\$\$\$\$		
	cultu	oles to identify and support Irally sensitive urban forest and Idland management practices.	the natural ed of Vaughan. A few centuries exchange bet including the	usands of years, Indigenous cosystems that have existed Although the landscape has there may be significant of tween the City and Indigenous identification of culturally-seconciliation through urban	I within the lands changed drama pportunities for ous Peoples on usensitive manage	s now known atically over th meaningful kn urban forest mement practic	as the City ne past nowledge nanagement, es or		

Action		Туре	Vested Interest	Timeframe	Priority	Ant. Cost		
Action 4-4.	Pilot the concept of food forests	PTNR	PPLN	MID		\$		
	in partnership with the TRCA and community partners, supporting both equity outcomes and broader community engagement, education, and outreach	Why: Food forests are a diverse arrangement of primarily edible plants that attempt to mimic the ecosystems and patterns found in the natural world. Food forests tend to be low-maintenance once established, and can produce a reasonable crop toward food security outcomes.						
Goal 2: Maintair	a healthy and safe urban forest							
Strategy 5: Foi	malize monitoring, reporting, and review	v standards and p	rocesses.					
Action 5-1.	Record tree mortality and failure	MNTR	PFHO	SHORT		\$		
	rates in the City's inventory. Where there are repeated issues, conduct site assessments to inform species changes, soil profile rebuilding, or other management interventions.		hat provide insight into e management process					
Action 5-2.	Track tree removals and replacements permitted under the City's Tree Protection By-law or through Planning Act approvals.	MNTR	PFHO	SHORT		\$		
		Why: Insights into rates of private tree removal and replanting can support monitoring of the City's progress toward achieving its canopy cover target, and can inform reviews of applicable by-laws and development requirements as required.						
Action 5-3.		MNTR, PTNR	PFHO	MID		\$\$		
	partner in regional and TRCA-led urban forest monitoring programs and procurement (e.g, LiDAR an orthoimagery acquisition).	Why: Leveraging existing urban forest monitoring processes and intervals minimizes duplication of work and lends to an efficient use of resources.						
Action 5-4.		MNTR	PFHO	SHORT	YES	\$\$\$		
	Vaughan's Urban Forest every five years to provide the latest information about the conditions of City's urban forest, its management, and UFMP implementation.	cover, as well as	porting on urban forest other important KPIs s ee permit issued, service s.	uch as rates of tre	ee planting an	d removal,		

Action		Туре	Vested Interest	Timeframe	Priority	Ant. Cost	
Action 5-5.	Review the UFMP and WMS after ten	MNTR, PTNR	PFHO	SHORT	YES	\$\$\$	
	years and update the actions informed by the recurring State of the Urban Forest reports. Develop a new UFMP and WMS coinciding with the horizon of this plan (2043).	changing comm	est management is an a unity needs and contex ent, especially the recor exts.	kt. Revisiting this l	JFMP after te	n years will	
Action 5-6.	Update the City's woodlot	PGRM	PFHO	MID	YES	\$\$	
	management plan(s) on a five-year iterative cycle to ensure content and short-term prescriptions remain current and relevant.	conditions and previsited on a re	e woodlot managemen pressures. The City's wo gular basis to ensure m de current pressures fac	odlot manageme anagement strate	nt plans shou gies are effec	ld be	
Action 5-7.	Monitor tree mortality and failure rates and where there are repeat issues, conduct site assessments to inform species changes, soil profile rebuilding, or other management interventions.	MNTR	PFHO, IPAM	LONG		\$\$	
		-	hat provide insight into e management process	•		-	
Action 5-8.	Prepare an annual staff report for	MNTR	PFHO	SHORT		\$	
	information identifying which UFMP and WMS actions were implemented over the past 12 months, as well as an updated program report card.	Why: Concise annual (public) reporting on overall implementation of the UFMP helps to ensure the UFMP remains a public priority, and provides a recurring touch point through which implementation can be monitored.					
Strategy 6: Tra	nsition from a reactive to a proactive urk	oan forest manage	ement paradigm.				
Action 6-1.	Shift to proactive a seven-year pruning	PCDR	PFHO	SHORT	HIGH	\$\$\$\$	
	cycle for urban street trees.	by several of Va regimen is know benefit for publi	ear grid pruning cycle is ughan's peer community to extend the life cycle investment, and is known g storm events.	ties. A meaningful le of street trees,	proactive ma optimizing th	intenance e community	

ction		Type	Vested Interest	Timeframe	Priority	Ant. Cost	
Action 6-2.	y c	PCDR	PFHO	SHORT	YES	\$\$\$\$	
	program that enables structural pruning in the third, fifth, and seventh year following planting.	can lead to p	aged structural issues are remature declines and failu e means of addressing stru pensive and generally less	ures. A young tree actural deficiencie	e "training" pro es while interve	ogram is a ention is still	
Action 6-3.	Extend the watering of public	PCDR	PFHO	SHORT	YES	\$\$\$\$	
	trees from the first two years (as is warrantied) to five years after planting.	watering sig period under	rees are most vulnerable in hificantly reduces young to which young trees are typ need to be extended in lig	ree mortality. The pically watered (th	standard (two nrough standa	o-year) ard warranty	
Strategy 7: Fo	rmalize the City's approach to managing	risk across all	urban forest asset classes	S.			
Action 7-1.	Formalize a tree risk management policy that applies to all urban forestry asset classes.	BLPL	PFHO	SHORT	YES	\$\$	
		Why: A formal risk management policy guides timely and appropriate actions to assess, prevent and address potential risks associated with trees in public spaces.					
Action 7-2.	Document operational procedures for	PCDR	PFHO	SHORT		\$	
	risk inspection, frequency, resolution timeframes, qualifications, and documentation to reflect the industry best practices such as the Best Management Practices (BMPs) by the International Society of Arboriculture and Tree Care Industry Association's A300 standards.	e					
Strategy 8: De	velop a fulsome approach to managing t	ree health issu	es, including pests, invasi	ve species, and d	lisease.		
Action 8-1.	Formalize the City's approach to pest	BLPL	PFHO	SHORT	YES	\$\$	
	management through an integrated pest manage (IPM) policy.	A well-design	provides long-term solutioned IPM approach can esta	ablish the metrics,	, monitoring p	rocedures,	

thresholds, that support consistent and clear pest management within the City.

Action		Туре	Vested Interest	Timeframe	Priority	Ant. Cost
Action 8-2.	Increase diversity within the City's street tree population by limiting the	PCDR	PFHO, PIPD, DPLN, DENG, YORK	SHORT		\$\$
	planting of overrepresented species and genera.	disease. Curr	ty is important in building the ent best practice suggests a re than 5% of the city's tree (single species	of street tree s	should not

Goal 3: Expand the urban forest canopy and associated benefits

Strategy 9: Ensure design, development, and planning processes are supporting the desired urban forest outcomes.

Action 9-1. Include the City's 25% city-wide canopy cover target and 2051 horizon as a policy in the Official Plan, Urban Design Guidelines, and other important strategic initiatives (e.g., the Greenspace Strategic Plan, Asset Management Plans), and look to integrate canopy cover targets into the development process.

BI PI PPLN. PIPD. DPLN MID \$

Why: Canopy cover targets are aspirational figures. Setting a canopy cover target provides a clear direction for urban forest endeavours, and offers a measurable goal to guide resource allocation and decision making. To increase canopy cover, the City will need a combination of good management practices, effective tree protection measures, proactive maintenance programs, supportive tree regulations, well-resourced urban forestry team, and strong public support and stewardship. Therefore the canopy cover target provides a good overview of how well a city's urban forest program performs.

Action 9-2. Support urban forest management within the City through policy language in the Official Plan that supports urban forest management at a high level.

\$ BI PI PPLN. PFHO MID YES

Why: The Official Plan is a guiding City document, moderating where, when, and how growth occurs. Including policy support for the urban forest broadly (and not just the Natural Heritage System) could help support urban forest outcomes across the community. These could include, for example:

- adopting the City's canopy cover target in policy,
- supporting equity in the planning of the urban forest,
- including policy supports for the 3-30-300 rule,
- preserving space for mature, healthy trees on private and public property, including adequate soil volume and appropriate growing medium.
- support imposing requirements for soil volume in alignment with municipal standards where an application is subject to site plan control or to a Community Planning Permit process, and
- provide the City's CoA shall have consideration for Vaughan's urban forest at multiple geographic scales, prioritizing the retention of large, mature trees over replacement or cash-in-lieu.

ction		Туре	Vested Interest	Timeframe	Priority	Ant. Cost	
Action 9-3.	Prioritize parkland dedication as land dedication that is unencumbered (free of underground structures) over	PCDR	PPLN, DPLN, PIPD, LEGL, REST	SHORT		\$	
	encumbered lands (e.g., strata parks). In areas of higher-order intensification- type development where strata parks will be accepted as part of	mature trees in waterproofing	generally one of the City good soil volumes. In stra membrane below the parl area over any time horizo	ata parks, period k will eliminate th	ic maintenan	ce to the	
	the development process, consider opportunities to formalize a minimum proportion of parkland dedicated that is free of encumbrances.	not preclude tr stature species	romise that is made in high ees altogether; there are a that make good candida ligns with that of the und	a range of fast-g tes for use in stra	rowing, often ata parks as t	smaller- neir useful life	
Action 9-4.	Update the City's zoning by-law	BLPL	PPLN	MID		\$\$	
	to include provisions that are tree- supportive.	Why: The Zoning by-law can include tree friendly provisions, including:					
		parking sta • setbacks to • consolidat • reconsider hardscape	ands or planting areas of alls or parking area, o allow ample pervious pl ed outdoor amenity areas ed requirements for lands or requiring a larger softs arking requirements.	anting space for s or landscaped (scaped areas (e.g	trees, open space, g., not enablin	g parking or	
Action 9-5.	Explore updates to the City's	SPEC	DPLN, PFHO	MID	YES	\$\$	
	engineering design criteria & standard drawings to yield better outcomes in tight urban and suburban streetscapes.	Why: The Engineering Design Criteria & Standard Drawings can be revised to include tree-friendly provisions, including:					
		use of struminimum s	soil volume(s), oulevards in highly urbani				

Action			Туре	Vested Interest	Timeframe	Priority	Ant. Cost
Action 9-6.	Prog	ew the City's Sustainability Metrics ram, and consider opportunities	BLPL	DPLN, PPLN, PFHO	MID		\$\$
	of ur	rengthening the relative position ban trees and green infrastructure n that framework.	planting and elements suc	an's Sustainability Metrics protection measures on d ch as specifying minimum b ortunities by land use or lev	eveloping lots by poulevard require	including tree	friendly
Action 9-7.		ew the City's current planting	PRGM	PFHO	SHORT		\$
are		nd ensure that included species non-invasive, and 2. are not ficantly overrepresented.		ments to the approved pla treet tree stock selection a		nple high-imp	act way of
Strategy 10: Inc	rease	the rate of new tree planting to sup	port achiever	ment of the canopy cover	target.		
Action 10-1.		ore opportunities for partnerships w agement and afforestation on privat		RCA, York Region, the OV	VA, and EOMF, to	ward supporti	ng woodland
Action 10)-1(A).	(A). Encourage private landowners with significant woodland	PRGM	PFHO, YORK, TRCA	MID		\$
		holdings to participate in sustainable woodland management through subsidy programs such as the MFTIP.		station in rural areas will de Promoting pre-existing sub wardship.			
Action 10)-1(B).	Explore opportunities for subsidy programs	PTNR	PFHO, YORK, TRCA	SHORT		\$
		and partnerships toward afforestation on private land.	Why: Afforestation is the only means through which the City will achieve a woodland target, and could be a significant contributor toward a canopy cover target as well.				
Action 10-2.		pre opportunities for partnership	PTNR	PFHO	MID		\$\$
	with the TRCA and LEAF to pilot the planting, monitoring and maintenance of a Miyawaki forest.		Why: Miyawaki forests achieve mature canopy in about 20 years, rather than 100 or more, because trees grow up, rather than out. There have been a few successful pilots of these programs in Ontario and Quebec, and they could be used to build community and capacity in the urban forest.				

Action			Туре	Vested Interest	Timeframe	Priority	Ant. Cost	
Action 10-3.		ch a free tree giveaway program	PTNR	PFHO, YORK	SHORT		\$\$\$	
	land. partr	courage tree planting on private Consider opportunities for Pership with York Region, the A, and LEAF and program delivery.	land, and in p	eve the City's canopy cove articular, single-detached nt way of directly influenc	residential areas,	is essential. Tr	ee giveaway:	
Action 10-4.		inue to support and develop	PTNR	PFHO, YORK	SHORT		\$\$	
	Regio	nerships with LEAF and York on toward growing canopy cover vivate land.	its canopy co	change on private land v ver target. Strategic partr City's influence over canop	erships with orga	nizations like		
Action 10-5.	Supp by 20	ort rates of tree planting on key cla. 051.	sses of land use	es toward achievement of	a 25% canopy co	ver and 14% w	oodland area	
Action 10	-5(A).	Increase planting rates to 1400 net new trees (i.e., in addition to any and all replacements), per	PCDR	PFHO, PIPD, DENG, PPLN, DPLN	Ongoing	HIGH	\$\$\$\$	
		year on City property, mainly urban boulevards and parks.	Why: Canopy modelling has assumed the City will maintain a minimum rate of 1400 net new trees per year toward supporting a 25% city-wide canopy cover target by 2051.					
Action 10	-5(B).	Advocate with York Region,	PTNR	PFHO, YORK	Ongoing	Yes	\$\$	
		MTO and Railway Corporations to add new canopied area along major transportation corridors.	Why: Canopy modelling assumes canopy growth will occur in these areas, supporting a 25% city-wide canopy cover target by 2051.					
Action 1C	-5(C).	Work with the TRCA to secure	PTNR	PFHO, TRCA	Ongoing	Yes	\$\$	
		70 hectares of new canopied area in TRCA landholdings in Vaughan, over the coming 30 years.	by 70 hectare target by 205	modelling has assumed as over the next 30 years, and occur thro new tree planting initiatives.	supporting a 25% ugh enhanced for	city-wide car	nopy cover	

Action		Туре	Vested Interest	Timeframe	Priority	Ant. Cost
Action 10-6.	Explore strategic partnerships with	PTNR	PFHO	SHORT		\$\$
	LEAF toward enhancing canopy cover on private land.	its canopy co	change on private land w ver target. Strategic partn City's influence over canop	erships with orga	nizations like	
Action 10-7.	Explore strategic partnerships with	PTNR	PFHO	SHORT		\$\$
	York Region and LEAF toward enhancing canopy cover and tree planting on industrial, commercial and institutional (ICI) campuses.	programs to i	y's ICI uses in general have ncrease canopy cover on t ity's canopy cover target.			
Strategy 11: Pric	oritize forest restoration and biodiversity	conservation.				
Action 11-1.		STDY	PFHO	SHORT	HIGH	\$\$\$\$
	for the remaining 26 woodlots the City does not yet have a woodlot management plan for.	the developm to 27 total wo	an has prepared its first wo nent of the UFMP (for Suga podlots—each should have nced forest management a	ar Baker Bush Wo their own Forest	odlot). The C Management	ity is home
Action 11-2.	Undertake ecosystem restoration	PCDR	PFHO	MID	Yes	\$\$\$\$
	consistent with the findings and prescriptions of the City's Woodland Management Strategy and accompanying Woodlot Management Plans.	impacted the woodland ma provide a struachieved with levels required	e case in many urban com health and extent of Vaug anagement strategy and w acture through which susta hin the City of Vaughan. Th d to support implementati e activities prescribed.	phan's woodland o oodlot managem ainable woodland ne City needs to s	ecosystems. T ent planning management upport the re	he City's framework t can be sourcing
Action 11-3.	Develop a Biodiversity Strategy to	PGRM	PPLN, PIPD, PFHO	LONG		\$\$\$\$
	help inform restoration sequencing and priority areas for future acquisition and/or afforestation.	location of ha as a network, and corridor	versity Strategy typically obitats for local flora and far and could support the ideareas for conservation, as and acquisitions.	auna. Such strate entification of exis	gies typically sting or poten	view the City tial habitat

Action		Туре	Vested Interest	Timeframe	Priority	Ant. Cost
Action 11-4.	Develop operational standards for	SPEC	PFHO, CMSR, PIPD	MID		\$
	woodland trail design, development and maintenance.	-	dland settings, trail infrastru ruction, and maintenance p	_	- '	cosystems if
Goal 4: Protect	trees and woodlands for future generation	ons				
	ure the City's regulatory tools, standard comes in terms of tree protection.	processes, and	d compliance measures are	consistently le	nding to desi	red
Action 12-1.	Consider updates to the City's tree protection protocol to formalize the handling of circumstances where the	BLPL	PFHO, DPLN, DENG	MID		\$\$
	protocol can't be satisfied as part of a capital project.	outlined in th in the approa	orking areas through some e current protocol can som ch laid out through the pro here the specifications of th	etimes not be sa tocol could supp	atisfied. Provic	ling flexibility tree
Action 12-2.	Track tree removals and replacements permitted through the development	MNTR	PFHO, OCIO, DPLN	SHORT		\$
	approval process.	review of the inform review Monitoring of	s into rates of private tree re City's progress toward ach as of applicable by-laws and removals and replacement relopment under which rem approval).	ieving its canopy d development re s should include	y cover target equirements a e documentati	, and can s required. on of the
Action 12-3.	Explore potential partnerships	PGRM	PFHO	MID		\$\$
	with LEAF toward realizing better outcomes through tree replacement requirements on private land.		cipal licensing program cound training of tree contracto			o influence
Action 12-4.	Develop a municipal licensing program	BLPL	PFHO, LEGL	MID		\$\$
	for arborists and tree care companies.		cipal licensing program cound training of tree contracto			o influence

ction		Туре	Vested Interest	Timeframe	Priority	Ant. Cost
Action 12-5.	Review and update the City's Tree Protection By-law (052-2018).	BLPL	PFHO, LEGL, CMSR	SHORT	HIGH	\$\$
			nents to the City's Tree Pro utcomes on public and priv			tree
		to profes strength enabling informat requiring injured ir increasin revisiting metres of providing is health directing including trees, enabling ensure th replacem anyway, ensuring	iment of a definition for pressionals holding third-party ening the by-laws presumpted in received, a fulsome appraisal method contravention of the by-lay maximum penalties for gethe requirements for neight a property line (i.e., recoign the City discretion to refly and options other than reflected as cash-inguage for cost recover administrative penalties, ne Tree Protection By-law ment trees up to the point and alignment between the Trans of permit requirements.	y professional creption clause, improper removal and (e.g., CTLA) for awas the basis of infractions on private the approach to a reserve for the provents of the prevents the removal are available of the prevents the removal are of the prevents the p	dentials in arb al and then ver or public trees f penalty setti vate land, or any removal arch to bounda of a permit whole, found, tement work of oval of trees per a size to be per	rify the removed or ng, Is within six ry trees), here the tree on private
Action 12-6.	Require applications for development	SPEC	DPLN, PPLN	SHORT		\$
	identify the mature canopy area that would be lost and replaced through development proposal.	canopy area and smaller, in area that will	lity is that development of where mature trees are rea mmature trees go in to rea be realized as the newly p and whether site design is	moved from a site place those lost. Ir planted trees on si	e to facilitate s nsights into th ite mature car	ite works, e canopy nhelp the

Action		Туре	Vested Interest	Timeframe	Priority	Ant. Cost
Action 12-6(A).	Ensure a current city-wide	RSRC	IPAM, OCIO	SHORT		\$
	canopy dataset is publicly available if the canopy impacts of tree removal are to be identified as part of a Tree Protection Plan.	common softw	g applicants with a currer vare formats will enable d roposed development.			
Action 12-6(B).	Provide guidance to applicants (TOR) on the maximum canopy	SPEC	DPLN, PPLN, PFHO	SHORT		\$
	area(s) that will be supported as a function of tree soil volume and species.	common softw	g applicants with a currer vare formats will enable d roposed development.			
Action 12-6(C).	Track the canopy lost and mature canopy expected on a	MNTR	DPLN, PPLN, PFHO, OCIO	SHORT		\$
	site-by-site basis in a central dataset.	of canopy char	ing site-level processes to nge, can help the City eva are achieving desired can	aluate whether cu		
backs	ire specific tree protection hold- s for contractors working around	PRCD	DENG, IPAM, PIPD, LEGL, FISC	SHORT		\$
public	c trees as part of City projects.	_	cks at fair value and speci n effective compliance me	_	orized damag	e to public
Action 12-8. Deve	op the City's approach to managin	g issues of encro	achment where they imp	act urban trees.		
Action 12-8(A).	Record issues of boulevard	MNTR	PFHO	SHORT		\$
	encroachment under the relevant tree record in the City's tree inventory on an ongoing basis. Include time-stamped photos of boulevard trees within the inventory.		f boulevard spaces is an i s the City to administer a			e situation

Action		Туре	Vested Interest	Timeframe	Priority	Ant. Cost
Action 12-8(B).	Record instances of woodland	MNTR	PFHO	SHORT		\$
	encroachment as part of broader woodland management inventory efforts.	of woodland enci	he City's woodland area roachment issues varies tuation better positions	widely from one	e woodland to	the next.
Action 12-8(C).	Consider establishing enforcement capacity within PFHO.	RSRC	PFHO, FINS, LEGL, CMSR	MID	Yes	\$\$
		the City's Tree (O disconnect betwee City's By-Law and capacity in PFHC	urrently challenges with 52-2018) and Encroach een the technical natured Compliance office and b, as the City's subject ment outcomes relative to	ment (034-2017) e of infractions ard staff. Establishi natter experts on	By-Laws ow nd the genera ng dedicated n trees, could i	ing to a I role of the enforcement mprove tree-
Action 12-8(D).	Establish standards and	PRGM	PFHO, LEGL	LONG		\$
	procedures to manage legacy issues of encroachment.	of the current pro	g that some of the encr operty owner, the City s g inherited issues of en	hould consider e	establishing ar	n internal
Action 12-8(E).	Notify the owners of property	PRGM	PFHO	LONG		\$
	adjacent to unauthorized boulevard encroachments of the issue. Focus on education rather than compliance. Make public education materials available online and in the municipal offices (e.g., brochure).	owners see unaut street and assum wilful non-compli	nent is an issue that tend thorized modifications of e the modifications are iance. Launching a smal sue could have positive	elsewhere in the authorized. It is Il education prog	community o often not an i	r on their ssue of

Action		Туре	Vested Interest	Timeframe	Priority	Ant. Cost
Action 12-8(F).	Inventory, decommission,	PRGM	PFHO, PIPD	MID	Yes	\$\$\$\$
	and restore areas where unauthorized trails and other encroachments have degraded ecosystem quality.	owners see unau street and assum wilful non-compl	nent is an issue that tend thorized modifications ne the modifications are liance. Launching a sma sue could have positive	elsewhere in the authorized. It is Il education prog	community o often not an i	r on their ssue of
langu	w and update tree-related lage used in the City's subdivision	SPEC	PFHO, PPLN, PIPD, TRCA, LEGL	SHORT		\$
and/c	or site plan agreements.	standards, specification that prescribes to processes involved a clarifying desertion of the control of the con	ements play a key role in fications, guidelines and the standards of the assumed in its construction. Reficiencies in the public rent) will be corrected be a developer to provide (incroachment with every a execution of tree protes a selection of stock to be a selection generally meet	procedures, thro ociated developm evisions could income road allowance (efore being assuncity-sponsored) purchase agreed ection agreemence from the City's	ough binding nent, as well a clude: e.g., unauthor ned by the Cit educational n ment/offer, t(s), preferred tre	language is the ized Ey, naterials e list, and
Action 12-9(A).	Subdivision and site plan agreements require new	SPEC	PFHO, PPLN, PIPD, TRCA, LEGL	SHORT		\$
	development install fencing where private yards abut woodlands owned by the City or TRCA.		arriers along property lir Irage encroachment.	nes have the effe	ct of clarifying	g property
) to undertake annual reviews of	MNTR	PFHO, ALL	SHORT		\$
involv	al regulatory materials and be yed in any regulatory or policy tes that intersect with urban	By-law, encroach protocol are revi- updates process	ritical regulatory materianment by-law subdivision ewed by PFHO staff on es involve PFHO as a creating the City's needs or	n/site plan langu an annual basis, itical stakeholder	age, and tree and ensuring r, both help to	protection any

Action		Туре	Vested Interest	Timeframe	Priority	Ant. Cost
Goal 5: Partner in urb	an forest stewardship					
Strategy 13: Utilize co	mmunity capacities to build urban	forest manage	ment capacities.			
	olish Community Boards/Committee management.	es to involve cor	mmunity groups and men	nbers in Vaughan'	s urban forest	t stewardship
Action 13-1(A).	Establish a community tree board comprised of community	STWD	PFHO, PPLN	MID	Yes	\$
	members and representatives from local environmental groups to serve in an advisory role to staff on urban forest management and UFMP implementation.	ongoing urba community. T	nmunity tree board could n forestry communicatior he board could help align vith each other so that ef	and engagement community group	t for member ps and memb	s of the ers both with
Action 13-1(B).		STWD	PFHO, PPLN	MID	Yes	\$
	program, where interested members of the public can act as the community representative of each of Vaughan's 27 woodlands.	'eyes on the g of inquiries as	odland steward program in the program is specific wo sociated with woodland at the televant comm	odland areas, and and woodland hea	could reduce	e the volume
Action 13-2. Imple	ement an "adopt-a-tree" program.	STWD	PPLN, PFHO	LONG		\$\$\$
		individuals, bu	opt-a-tree" program can businesses, or organization ot" and care for public tre	s in urban tree ma		
	olish an "honour roll" of trees,	STWD	PPLN, PFHO	LONG		\$
	tain the honour roll in a public n, such as the City's website.	cultural, histor feature individ	roll of trees is a program rical, and ecological value duals or groups who take e of pride in the owners o	s in Vaughan. The care of the recog	program cou nized trees; th	ıld offer to

Action		Туре	Vested Interest	Timeframe	Priority	Ant. Cost
Action 13-4.	Continue to develop and resource the	STWD	PPLN, PFHO	SHORT	Yes	\$\$
	City's Green Guardians program.	stewardship p	Guardians is the City of Va program. Continuing to dir road implementation of th	ect resources and		
Action 13-5.	Develop and implement programs	PTNR	PPLN, PFHO	SHORT	Yes	\$\$
	that leverage community capacity to support urban forest monitoring, invasives removal, and planting. Work with the TRCA and other levels of government where possible.	when engage community re	nmunity represents a sign d. Leveraging local partne source could support imp chieving the canopy cover	rships toward be portant initiatives	tter capitalizir	ng on the
	prove educational programming to build nagement.	public awarene	ess and understanding of	the benefits of t	he urban fore	st and its
Action 14-1.	Prioritize the ongoing development and upkeep of PFHOs web page as a	STWD	PFHO, OCIO, CSCO	SHORT		\$
	hub for information, education, and news.		HO web page could be lev n departmental processes			
Action 14-2.	Offer urban forest walks to improve	STWD	CMSR, PFHO, PIPD	MID		\$
	people's access to and understanding of Vaughan's urban woodlands.	and other like	orest walks offer participa -minded community mem nd share their concerns ar	bers, learn about		
Action 14-3.	Share the urban forest inventory online	STWD	PPLN, PFHO	SHORT		\$
	(e.g., through a web map).	explore urban	ccess to inventory inform trees in the city toward a lso be an opportunity to in stem.	deeper understa	nding of the u	ırban forest.

Action		Туре	Vested Interest	Timeframe	Priority	Ant. Cost
Action 14-4.	Expand publicly available educational	RSRC	PPLN, PFHO	SHORT		\$
	resources on pests, diseases and invasive species.	common pest often passivel	e of educational offering s, disease and invasive sp y support management b participating in control eff	ecies. Informed co y reporting issues	ommunity me	mbers
Action 14-5.	Partner with York Region to engage with School Boards toward delivering	PTNR	PFHO, YORK	SHORT		\$
	a tree-related programs and outreach, and identify champion teachers and classrooms to support urban forestry events.	behaviours to the City can p students' und toward preser	on plays a pivotal role in swards nature and sustainal provide students with handerstanding of ecological prints and nurturing the errortunities on school sites to teachers.	ability. By partner ds-on learning op orinciples and inst ovironment. The C	ing with school portunities the ill a sense of r ity can also ex	ol boards, at enhance esponsibility xplore
Action 14-6.	Partner with the Vaughan Public	PTNR	PFHO	SHORT		\$
	Libraries to provide community education through initiatives such as the Story Walk Program.	deliver enhand	ing existing engagement ced urban forest educatio ient means of supporting	n offerings can b	e both an effe	
Action 14-7.		PTNR	PFHO	SHORT		\$
	organizations and non-profits such as LEAF to build capacity toward the delivery of community outreach and educational activities.	that of LEAF,	ing the capacity of non-p not only builds PFHO's ca relationships with import	apacity to deliver	educational o	utreach, but

This page was intentionally left blank.

5.4 Monitoring Plan

This following pages summarizes a monitoring plan to track the implementation of both the UFMP and WMS. Monitoring describes the processes and tools the City of Vaughan has at its disposal to track its own progress in implementing different facets of this plan, as well as the accompanying woodland management strategy. Indicators and targets identified through the monitoring plan can be readily integrated into an asset management approach for urban forest asset classes.

A method for re-assessment of each indicator is identified. as is the associated current measurement and a forwardfacing target aligned with the actions contained in this document.




Table 5-2. City of Vaughan UFMP monitoring plan.

Indicator	Method	Re-assessment (iterative)	Current (Last Measure)	Target (Asp. Year)
City-wide canopy cover target	Canopy analyses (i.e., LiDAR + aerial imagery)	Five years	20% (2018)	25% (2051)
Canopy cover in the municipal RoW and in (nonforest) Parks	Canopy analyses (i.e., LiDAR + aerial imagery)		13% and 19%, respectively (2018)	17% and 26%, respectively (2051)
Resident satisfaction with urban forestry educational and steward-ship offerings and program outreach	Survey	Five years	12% (2022)	60% (2034)
Resident literacy across urban forestry program areas (i.e., % of the population with awareness of pruning cycle, pest management, protection processes, educational offerings, etc.)	Survey	Five years	60-90%, all pro- gram areas (2022)	90%, all program areas (2034)
Grid pruning cycle	Inventory data	Ongoing	>30-year (2022)	Seven-year (2027)
Frequency of street tree inventory updates	Inventory data	Ongoing	NA (2023)	Seven-Year (2034)
Trees in "poor" or worse condition	Inventory data	Ongoing	Unknown (2023)	< 2.5% (2034)
Average time to service completion (i.e., call to closure- non-emergency)	CRM data	Ongoing	~6 months (2023)	2 months (2034)
Number of CRM Calls for Tree Inspection/Obstruction/ Risk	CRM data	Ongoing	~5,100 annually (2022)	2,000 annually (2034)
Resident Satisfaction: Removal, Stumping & Replacement Timelines	Survey	Five years	34% (2022)	80% (2034)
Annual Tree Care Budget Per Unit	Financial data	Ongoing	\$16.00 (2023)	\$23.30 (2034)
Frequency of woodland inventory re-measurements	Inventory data	Ongoing	NA (2023)	Five-year (2027)
% of woodlots with a "Safe and Enjoyable Human Use" score of "poor" or "very poor"	WMP updates	Five-year	Unknown (2023)	< 10% (2034)
% of woodlots with a "Biodiversity Conservation" score of "poor" or "very poor"	WMP updates	Five-year	Unknown (2023)	< 30% (2044)
Annual Woodland Budget Per Hectare	Financial data	Ongoing	\$0.00 (2023)	\$1,340 (2034)



References

- Deneke F. Urban forestry in North America: towards a global ecosystem perspective. G. Blouin. 30:4-8 (1993).
- Kathleen L Wolf and Katrina Flora, "Mental Health & Function," Green Cities: Good Health, 2010.
- Rachel Kaplan, "The Role of Nature in the Context of the Workplace," Landscape and Urban Planning 26, no. 1-4 (1993): 193-201.
- Juyoung Lee et al., "Restorative Effects of Viewing Real Forest Landscapes, Based on a Comparison with Urban Landscapes." Scandinavian Journal of Forest Research 24. no. 3 (2009): 227-34.
- Howard Frumkin, "Healthy Places: Exploring the Evidence," American Journal of Public Health 93, no. 9 (2003): 1451-56.
- Kathleen L Wolf, "Business District Streetscapes, Trees, and Consumer Response," Journal of Forestry 103, no. 8 (2005): 396-400.
- Seth Payton et al., "Valuing the Benefits of the Urban Forest: A Spatial Hedonic Approach," Journal of Environmental Planning and Management 51, no. 6 (2008): 717-36.
- Liisa Tyrväinen, "The Amenity Value of the Urban Forest: An Application of the Hedonic Pricing Method," Landscape and Urban Planning 37, no. 3-4 (1997): 211-22.
- Francisco J Escobedo, Damian C Adams, and Nilesh Timilsina, "Urban Forest Structure Effects on Property Value," Ecosystem Services 12 (2015): 209-17.

- 10 Lorien Nesbitt et al.. "The Social and Economic Value of Cultural Ecosystem Services Provided by Urban Forests in North America: A Review and Suggestions for Future Research," Urban Forestry & Urban Greening 25 (July 2017): 103-11, https://doi.org/10.1016/j.ufug.2017.05.005.
- Jennifer Seitz and Francisco Escobedo. "Urban Forests in Florida: Trees Control Stormwater Runoff and Improve Water Quality: FOR184/FR239, 5/2008," EDIS 2008, no. 5 (2008).
- 12 Adam Berland et al., "The Role of Trees in Urban Stormwater Management," Landscape and Urban Planning 162 (2017): 167-77.
- 13 Cris L Brack, "Pollution Mitigation and Carbon Sequestration by an Urban Forest," Environmental Pollution 116 (2002): S195-200.
- 14 Tara Zupancic, Claire Westmacott, and Mike Bulthuis, "The Impact of Green Space on Heat and Air Pollution in Urban Communities: A Meta-Narrative Systematic Review," 2017, 68.
- Brack, "Pollution Mitigation and Carbon Sequestration by an Urban Forest."
- 16 David J. Nowak et al., "Carbon Storage and Sequestration by Trees in Urban and Community Areas of the United States," Environmental Pollution 178 (July 2013): 229-36, https://doi. org/10.1016/j.envpol.2013.03.019.
- 17 S. J. Livesley, E. G. McPherson, and C. Calfapietra, "The Urban Forest and Ecosystem Services: Impacts on Urban Water. Heat, and Pollution Cycles at the Tree, Street, and city Scale," Journal of Environmental Quality 45, no. 1 (January 2016): 119-24, https://doi.org/10.2134/jeg2015.11.0567.

- 18 Carly D Ziter et al., "Scale-Dependent Interactions between Tree Canopy Cover and Impervious Surfaces Reduce Daytime Urban Heat during Summer," Proceedings of the National Academy of Sciences 116, no. 15 (2019): 7575-80.
- 19 Nowak, David J., Daniel E. Crane, and Jack C. Stevens, "Air Pollution Removal by Urban Trees and Shrubs in the United States." Urban Forestry & Urban Greening 4, no. 3-4: 115-23 (2006). https://doi.org/10.1016/j.ufug.2006.01.007.
- 20 Ian MacGregor-Fors et al., "city 'Green' Contributions: The Role of Urban Greenspaces as Reservoirs for Biodiversity," Forests 7, no. 7 (2016): 146.
- 21 Stephen J Livesley, Francisco J Escobedo, and Justin Morgenroth, "The Biodiversity of Urban and Peri-Urban Forests and the Diverse Ecosystem Services They Provide as Socio-Ecological Systems," Forests 7, no. 12 (2016): 291.
- 22 Deneke F. Urban forestry in North America: towards a global ecosystem perspective. G. Blouin. 30:4-8 (1993).
- 23 Clark, J.R., Matheny, N.P., Cross, G. and V. Wake: A model of Urban Forest Sustainability (1997) Available online at: fufc. org/soap/clark sustainability model.pdf
- 24 Leff, M. The Sustainable Urban Forest: A Step-by-step Approach. USDA Forest Service & Davey Institute (2016)
- 25 Nesbitt, L., Meitner, M. J., Girling, C., Sheppard, S. R. J. & Lu, Y. Who has access to urban vegetation? A spatial analysis of distributional green equity in 10 US cities. Landscape and Urban Planning 181, 51-79 (2019).
- 26 Nyelele, C. & Kroll, C. N. The equity of urban forest ecosystem services and benefits in the Bronx, NY. Urban Forestry & Urban Greening 53, 126723 (2020).

- 27 Shonkoff, S. B., Morello-Frosch, R., Pastor, M. & Sadd, J. The climate gap: environmental health and equity implications of climate change and mitigation policies in California—a review of the literature. Climatic Change 109, 485-503 (2011).
- 28 Dulal, H., Shah, K. & Ahmad, N. Social Equity Considerations in the Implementation of Caribbean Climate Change Adaptation Policies. Sustainability 1, 363-383 (2009).
- 29 American Forests. Tree Equity Score Methodology. American Forests (2021).
- 30 The Region Municipality of York. Climate Change Action Plan. 2022. Available online at: https://www.york.ca/media/108131/ download
- 25 Konijnendijk, C.C. Evidence-Based Guidelines for Greener, Healthier, More Resilient Neighbourhoods: Introducing the 3-30-300 Rule. Journal of Forestry Research (2022). https:// doi.org/10.1007/s11676-022-01523-z.
- 26 American Forests. Why We No Longer Recommend a 40 Percent Urban Tree Canopy Goal. 2017. [Online]. Available online at: https://www.americanforests.org/article/why-wenolonger- recommend-a-40-percent-urban-tree-canopygoal/



			Indicators for Urban F	Indicators for Urban Forestry Performance	
Assessment Criteria	Objective	Poor	Fair	Good	Optimal
		Plan	ū		
Awareness of the urban forest as a community resource	The urban forest is recognized as vital to the community's environmental, social, and economic well-being.	General ambivalence or negative attitudes about trees, which are perceived as neutral at best or as the source of problems. Actions harmful to trees may be taken deliberately.	Trees are widely acknowledged as providing environmental, social, and economic services but are not widely integrated in corporate strategies and policies.	Trees are widely acknowledged as providing environmental, social, and economic services and urban forest objectives are integrated into other corporate strategies and policies.	Urban forest recognized as vital to the community's environmental, social, and economic well-being. Widespread public and political support and advocacy for trees, resulting in strong policies and plans that advance the viability and sustainability of the entire urban forest.
Relative tree canopy cover	Achieve desired degree of tree cover, based on potential or according to goals set for entire municipality and for each neighbourhood or land use.	The existing canopy cover for entire municipality is <50 percent of the desired canopy.	The existing canopy is 50 percent-75 percent of desired.	The existing canopy is >75 percent-100 percent of desired.	The existing canopy is >75 percent-100 percent of desired - at the individual neighborhood level as well as overall municipality.

Clear and defensible urban forest canopy assessment and goals	Objective Urban forest policy and practice is driven by comprehensive goals municipality- wide and at the neighbourhood or land use scale informed by accurate.	No assessment or goals.	Low-resolution and spatially explicit, sampling of canopy photographs or satellite imagery – data (such as goal setting.	Good Complete, detailed, and spatially explicit, high-resolution Urban Tree Canopy (UTC) assessment based on enhanced data (such as LIDAR) - and limited or no goal setting.	Optimal The City has a complete, detailed, and spatially explicit high-resolution Urban Tree Canopy (UTC) assessment accompanied by a comprehensive set of goals, all utilized effectively
Interdepartmental and municipal agency cooperation on urban forest strategy implementation	high-resolution assessments of existing and potential canopy cover. Ensure all relevant municipal departments and agencies cooperate to advance goals related to urban forest issues and	Little cooperation and conflicting among departments and/or agencies often leading to poor outcomes for trees.	Common goals but limited cooperation among departments and/or agencies and mixed outcomes for trees.	Municipal departments, affected agencies and urban forest managers recognize potential conflicts and reach out to	to drive urban forest policy and practice municipality-wide and at neighbourhood or smaller management level. Formal interdepartmental working agreements or protocols for all projects that could impact municipal trees.
Municipality- wide urban forest management plan	opportunities. Develop and implement a comprehensive urban forest management plan for public and private property.	No plan.	Existing plan limited in scope and implementation.	each other on an informal but regular basis. Recent comprehensive plan developed and implemented for publicly owned forest resources, including trees managed intensively (or individually) and those managed extensively, as a population (e.g., trees in natural areas).	Strategic, multitiered plan with built-in adaptive management mechanisms developed and implemented for public and private resources.

:			Indicators for Urban Forestry Performance	orestry Performance	
Assessment Criteria	Objective	Poor	Fair	Good	Optimal
Municipal infrastructure asset management	Integrate green infrastructure assets into the municipal asset management system to support valuing and accounting for natural assets in the City's financial planning to build climate resilient infrastructure.	No recognition of value of natural or human-made elements that provide ecological and hydrological functions (green infrastructure).	Local government recognizes the value of green infrastructure but does not yet have information to include them in an asset management system.	Green infrastructure assets have been partially or fully inventoried and some assets are included in an asset management system, with the intent to ultimately capture all assets in the consolidated financial statements of the municipality.	Green infrastructure assets are inventoried and included in an asset management system and on the consolidated financial statement of the municipality.
Municipal-wide biodiversity or woodland management strategy	Acquire and restore publicly-owned natural areas in pursuit of meeting municipalwide biodiversity and woodland management goals.	No or very limited planning and stewardship of natural areas.	Area specific management plans focused on management, restoration, and protection of natural areas.	Municipal-wide urban forest, parks or natural areas strategy guiding management, restoration, and protection of the existing natural areas network.	Biodiversity strategy or equivalent in effect to manage, restore and existing and acquire future natural areas network throughout the municipality.
Municipal urban forestry program capacity	Maintain sufficient well-trained personnel and equipment - whether in-house or through contracted or volunteer services - to implement municipality- wide urban forest management plan.	Team severely limited by lack of personnel and/or access to adequate equipment. Unable to perform adequate maintenance, let alone implement new goals.	Team limited by lack of staff and/or access to adequate equipment to implement new goals.	Team able to implement many of the goals and objectives of the urban forest management plan.	Team able to implement all of the goals and objectives of the urban forest management plan.
Urban forest funding to implement a strategy	Maintain adequate funding to implement the urban forest strategy.	Little or no dedicated funding.	Dedicated funding but insufficient to implement the urban forest strategy or maintain new assets as they are added to the inventory.	Dedicated funding sufficient to partially implement the urban forest strategy and maintain new assets as they are added to the inventory.	Sustained funding to fully implement the urban forest strategy and maintain new assets as they are added to the inventory.

:	:		Indicators for Urban Forestry Performance	orestry Performance	
Assessment Criteria	Objective	Poor	Fair	Good	Optimal
		Partner	ner		
Citizen involvement and neighbourhood action	Citizens and groups participate and collaborate at the neighbourhood level with the municipality and/or its partnering NGOs in urban forest management activities to advance municipality-wide plans.	Little or no citizen involvement or neighborhood action.	Community groups are active and willing to partner in urban forest management, but involvement and opportunities are ad hoc.	Several active neighborhood groups engaged across the community, with actions coordinated or led by municipality and/or its partnering NGOs.	Proactive outreach and coordination efforts by the City and NGO partners result in widespread citizen involvement and collaboration among active neighbourhood groups engaged in urban forest management.
Involvement of large private land and institutional land holders (e.g., schools)	Large private landholders to embrace and advance city-wide urban forest goals and objectives by implementing specific resource management plans.	Large private landholders are generally uninformed about urban forest issues and opportunities.	Landholders manage their tree resource but are not engaged in meeting municipality-wide urban forest goals.	Landholders develop comprehensive tree management plans (including funding strategies) that advance municipality-wide urban forest goals.	As described in "Good" rating, plus active community engagement and access to the property's forest resource.
Urban forest research	Research is active and ongoing towards improving our understanding of the urban forest resource, the benefits it produces, and the impacts of planning, policy, design and management initiatives.	No urban forest research.	Isolated academic research occurs in the municipality's urban forest.	The municipality supports and has input on academic research occurring in its urban forest and knowledge transfer occurs.	The urban forest is a living laboratory - in collaboration with public, private, NGO and academic institutions - integrating research and innovation into managing urban forest health, distribution, and abundance.

			Indicators for Urban Forestry Performance	orestry Performance	
Assessment Criteria	Objective	Poor	Fair	Good	Optimal
Regional collaboration	There is cooperation and interaction on urban forest plans among neighbouring municipalities within the region, and/or within regional agencies.	Municipalities have no interaction with each other or the broader region for planning or coordination on urban forestry.	Some neighboring municipalities and regional agencies share similar policies and plans related to trees and urban forest.	Some urban forest planning and cooperation across municipalities and regional agencies.	Widespread regional cooperation resulting in development and implementation of regional urban forest strategy.
		Protect	ect		
Policy or regulations regulating the protection and replacement of private and City trees	Secure the benefits derived from trees on public and private land by enforcement of municipality-wide policies and practices including tree protection.	No or very limited tree protection policy.	Policies in place to protect public trees and employ industry best management practice.	Policies in place to protect public and private trees with enforcement but lack integration with other municipal policy to enable effective tree retention.	Urban forest strategy and integrated municipal-wide policies that guide the protection of trees on public and private land, and ensure they are consistently applied and enforced.
Policy or regulations for conservation of sensitive ecosystems, soils, or permeability on private property through development	Secure the benefits derived from environmentally sensitive areas by enforcement of municipality-wide policies in pursuit of meeting biodiversity and connectivity goals.	No or very limited protection of natural features.	Policies in place to protect natural features and areas, whether privately or publicly owned, but no or otherwise very limited enforcement success.	Policies in place to protect natural features and areas, whether privately or publicly owned, and which have effective enforcement processes, but which lack integration with other municipal policies to enable effective tree	Biodiversity strategy or equivalent integrated with the broad municipal policy direction(s) to guide natural features and areas protection and to ensure regulations are consistently applied.

			Indicators for Urban Forestry Performance	orestry Performance	
Assessment Criteria	Objective	Poor	Fair	Good	Optimal
Internal protocols guide City tree or sensitive ecosystem protection	Ensure all relevant municipal departments follow consistent tree or ecosystem protection protocols for capital design and construction activities.	No protocols guiding City tree or ecosystem protection for capital design and construction activities.	Informal and inconsistent processes followed for City tree or ecosystem protection for capital design and construction activities.	Established protocols for City tree or ecosystem protection for capital design and construction activities but outcomes are inconsistent or sometimes unachievable.	Established protocols for City tree or ecosystem protection for capital design and construction activities are consistently followed and outcomes are successful.
Standards of tree protection and tree care observed during development or by local arborists and tree care companies	Consulting arborists and tree care companies understand citywide urban forest goals and objectives and adhere to high professional standards.	Limited understanding or support for tree protection requirements.	General understanding or support for tree protection requirements but large variation in the quality of information and services provided.	General understanding or support for tree protection requirements and generally consistent quality of information and services provided.	Advocacy for tree protection requirements, engagement with City staff on improving processes and standards, and generally consistent quality of information and services provided to high professional standards.
Cooperation with utilities on protection (and pruning) of City trees	All 3rd party utilities employ best management practices and cooperate with the City to advance goals and objectives related to urban forest issues and opportunities.	Utilities take actions impacting urban forest with no municipal coordination or consideration of the urban forest resource.	Utilities inconsistently employ best management practices, rarely recognizing potential municipal conflicts or reaching out to urban forest managers and vice versa.	Utilities employ best management practices, recognize potential municipal conflicts, and reach out to urban forest managers on an ad hoc basis – and vice versa.	Utilities employ best management practices, recognize potential municipal conflicts, and consistently reach out to urban forest managers and vice versa.

			Indicators for Urban Forestry Performance	orestry Performance	
Assessment Criteria	Objective	Poor	Fair	Good	Optimal
		Grow	W		
City tree planting and replacement program design, planning and implementation	Comprehensive and effective tree selection, planting and establishment program that is driven by canopy cover goals and other considerations according to the UFMP.	Tree replacement and establishment is ad hoc.	Some tree planting and replacement occurs, but with limited overall municipality-wide planning and insufficient to meet replacement requirements.	Tree replacement and establishment is directed by needs derived from an opportunities assessment and species selection is guided by site conditions, tree health and climate adaptation considerations.	Tree planting and replacement is guided by strategic priorities and is planned out to make progress towards targets set for canopy cover, diversity, tree health and climate adaptation within the timeframe of the strategy.
Development requirements to plant trees on private land	Ensure that new trees are required in landscaping for new development or, where space is lacking, there is an equivalent contribution to tree planting in the public realm.	Landscaping requirements do not address trees on private land.	Developments are generally required to provide replacement but the outcomes are often in conflict with public trees and other infrastructure due to space limitations and not connected to meeting canopy cover targets.	Developments are required to provide replacement trees or, where space is not adequate according to soil volume available, provide cash-inlieu for equivalent tree planting on public land. The requirement is not connected to meeting canopy cover targets.	Developments are required to provide a minimum density of trees per unit measure or, where space is not adequate according to soil volume available, provide adequate cash-inlieu for equivalent tree planting on public land. Planting density is determined based on meeting a municipal-wide canopy cover target.

			Indicators for Urban F	Indicators for Urban Forestry Performance	
Assessment Criteria	Objective	Poor	Fair	Poop	Optimal
Streetscape and servicing specifications and standards for planting trees	Ensure all publicly owned trees are planted into conditions that meet requirements for survival and maximize current and future tree benefits.	No or very few specifications and standards for growing sites.	Specifications and standards for growing sites exist but are inadequate to meet urban forest goals.	Specifications and standards exist and are adequate to meet urban forest goals but are not always achieved.	All trees planted are in sites with adequate soil quality and quantity, and with sufficient growing space to achieve their genetic potential and life expectancy, and thus provide maximum ecosystem services.
Equity in planting program delivery	Ensure that the benefits of urban forests are made available to all, especially to those in greatest need of tree benefits.	Tree planting and outreach are not determined equitably by canopy cover or need for benefits.	Planting and outreach includes attention to low canopy neighborhoods or areas.	Planting and outreach targets neighborhoods with low canopy and a high need for tree benefits.	Equitable planting and outreach at the neighbourhood level are guided by strong citizen engagement in identified low-canopy/high-need areas.
Forest restoration and native species planting	Encourage the appreciation of climate suitable native vegetation by the community and ensure native species are widely planted to enhance native biodiversity and connectivity.	Voluntary use of climate suitable native species on publicly and privately-owned lands.	The use of climate suitable native species is encouraged on a site-appropriate basis in public and private land development projects.	Policies require the use of climate suitable native species and management of invasive species on a site-appropriate basis in public and private land development projects but are not integrated across all policy or guided by a connectivity analysis.	Policies require the use of climate suitable native species and management of invasive species on a site-appropriate basis in public and private land development projects and through tree by-law.

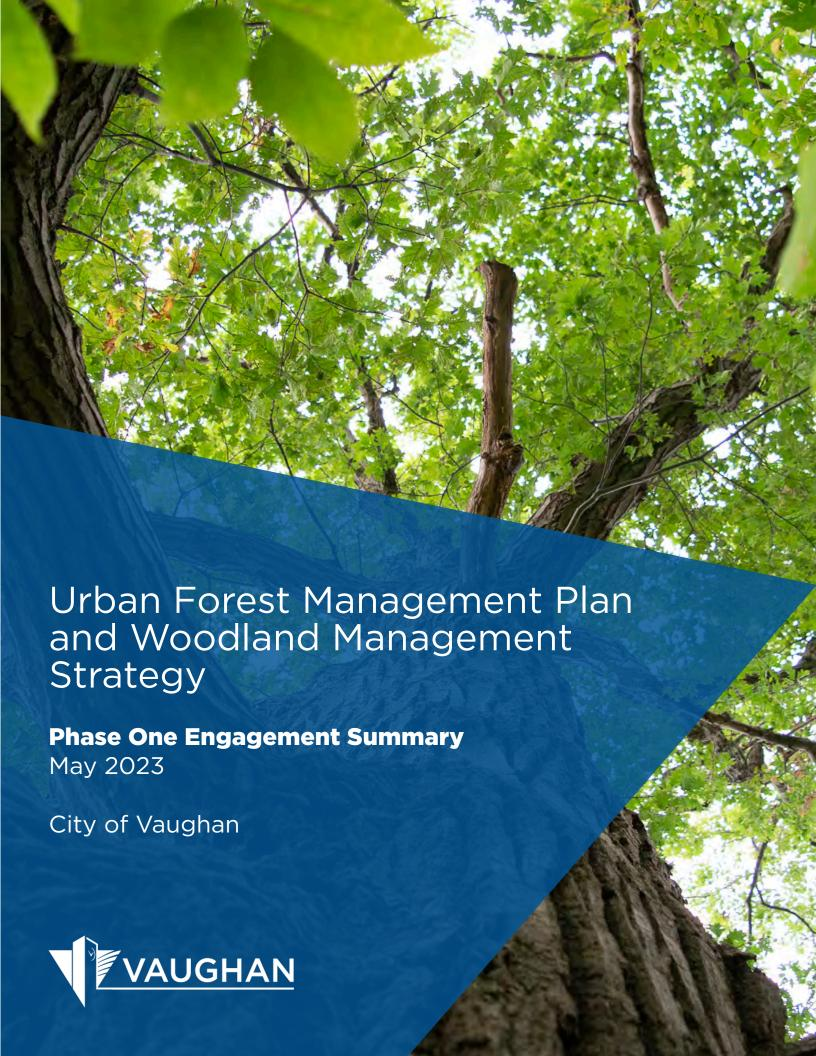
			Indicators for Urban Forestry Performance	orestry Performance	
Assessment Criteria	Objective	Poor	Fair	Good	Optimal
Selection and procurement of stock in cooperation with nursery industry	Diversity targets and climate adaptation/mitigation objectives guide tree species selection and nurseries proactively grow stock based on municipal requirements.	Species selection is not guided by diversity targets or climate adaptation/mitigation objectives.	Species selection is guided by diversity and climate adaptation/ mitigation but required stock is rarely available from nurseries and acceptable substitutes reduce diversity.	Species selection is guided by targets for diversity and climate adaptation/ mitigation and required stock or acceptable substitutes are usually available from nurseries.	Species selection is guided by targets for diversity and climate adaptation/mitigation and required stock is secured ahead of the planned planting year from contract or in-house nurseries.
Ecosystem services targeted in tree planting projects and landscaping	Incorporate ecosystem services objectives into public and private tree planting projects to improve urban tree health and resilience, carbon sequestration, stormwater management and cooling.	Ecosystem services not considered in planting projects or intentionally designed into vegetated landscapes.	Ecosystem services, such as stormwater interception, occasionally incorporated into City or private land planting projects and landscape designs.	Guidelines in place for planting projects and landscape designs on public and private land to deliver specific ecosystem services.	Ecosystem services targets are defined for the urban forest and policy requires planting project and landscape designs on public and private land to contribute to meeting targets.
			Manage		
Tree inventory	A current and comprehensive inventory of intensively managed trees to guide management, including data such as age distribution, species mix, tree condition and risk assessment.	No inventory or spatially indiscreet inventory.	Partial inventory of publicly-owned trees in GIS.	Complete inventory of street trees and intensively managed park trees in GIS but inconsistently updated.	The municipal tree inventory is complete, is GIS-based, supported by mapping, and is continuously updated to record growth, work history and tree condition.

			Indicators for Urban Forestry Performance	orestry Performance	
Assessment Criteria	Objective	Poor	Fair	Good	Optimal
Natural areas inventory	A current and comprehensive inventory of sensitive and modified natural ecosystems and their quality mapped to Provincial standards to provide standardized ecological information to support decisionmaking.	No municipal inventory of natural areas.	Natural areas inventoried in GIS but not recently updated and attribute information not to a standard that can support decision-making.	Natural areas inventoried in GIS and with standard and complete attribute information to support decisionmaking but not updated in the last 5 years.	Natural areas inventoried in GIS and with standard and complete attribute information to support decision- making and updated in the last 5 years.
Maintenance of intensively managed trees	Maintain all publicly owned intensively managed trees for optimal health and condition in order to extend longevity and maximize current and future benefits.	Intensively managed trees are maintained on a request/ reactive basis.	Intensively managed trees are maintained on a request/reactive basis. Limited systematic (block) pruning and/or immature trees are structurally pruned.	All intensively managed trees are systematically maintained on a cycle determined by workload and resource limitations. All immature trees are structurally pruned.	All mature intensively managed trees are maintained on an optimal pruning cycle. All immature trees are structurally pruned.
Publicly owned tree species condition assessment	Current and detailed understanding of condition and risk potential of all publicly owned trees that are managed intensively (or individually).	Condition of urban forest is unknown.	Sample-based tree inventory indicating tree condition and risk level.	Complete tree inventory that includes detailed tree condition ratings.	Complete tree inventory that is GIS-based and includes detailed tree condition as well as risk ratings.

			Indicators for Urban F	Indicators for Urban Forestry Performance	
Assessment Criteria	Objective	Poor	Fair	Poop	Optimal
Tree risk management	Comprehensive tree risk management program fully implemented, according to ANSI A300 (Part 9) "Tree Risk Assessment" standards, and supporting industry best management practices.	No coordinated tree risk assessment or risk management program. Response is on a reactive basis only.	Some areas within the city are prioritized for risk assessment and management. Little annual budget is available to develop a more proactive inspection program.	Priority areas of the City are inspected on a regular schedule and operational standards and budgets are in place for responding to and managing tree risks within an appropriate timeframe.	A comprehensive risk management program is in place, with all public lands inspected on defined schedules and operational standards and budgets in place for responding to and managing tree risks within an appropriate timeframe.
Emergency response planning	A response plan guides call-out procedures, resources available and the clean- up response for extreme weather and earthquake.	Response plan not documented or not current.	Response plan is documented and includes call-out procedures, roles and responsibilities but lacks details to prioritize hazards and clean-up.	Response plan includes call-out procedure, roles and responsibilities, and criteria for prioritizing tree hazards and removing debris is in place.	A comprehensive response plan is in place and a response drill occurs annually.
Pest and Disease Management	An Integrated Pest Management (IPM) plan guides treatment responses to existing and potential pest, disease and invasive species threats to the urban forest.	No integrated pest management plan and no pest management.	No or otherwise outdated integrated pest management plan and reactive pest management.	An integrated pest management plan is in place and implemented.	A comprehensive pest management program is in place, with detection, communication, rapid response and IPM practiced.

			Indicators for Urban Forestry Performance	orestry Performance	
Assessment Criteria	Objective	Poor	Fair	Good	Optimal
Species diversity	Establish a genetically diverse population across the municipality as well as at the neighbourhood scale.	Five or fewer species dominate the entire tree population across municipality, or species proportions are unclear due to inventory gaps.	No single species represents more than 10 percent of the total tree population; no genus more than 20 percent, and no family more than 30 percent.	No single species represents more than 5 percent of total tree population; no genus more than 10 percent; and no family more than 15 percent.	At least as diverse as "Good" rating (5/10/15) municipality-wide - and at least as diverse as "fair" (10/20/30) at the neighborhood level.
Age diversity (size class distribution)	Provide for ideal age distribution for all "intensively" managed trees - municipality-wide as well as at neighbourhood level.	Even-age distribution, or highly skewed toward a single age class (maturity stage) across entire population, or tree age distribution is unclear due to inventory gaps.	Some uneven distribution, but most of the tree population falls into a single age class.	Total tree population across municipality approaches an ideal age distribution of 40 percent immature, 30 percent semimature, 20 percent mature, 20 percent percent old.	Total population approaches that ideal distribution municipality-wide as well as at the neighborhood level.
Species suitability	Establish a planted tree population suited to the urban environment and adapted to the overall region.	Fewer than 50 percent of planted trees are from species considered suitable for the area, or species suitability is unclear due to inventory gaps.	>50 percent-75 percent of planted trees are from species suitable for the area.	More than 75 percent of planted trees are suitable for the area.	Virtually all planted trees are suitable for the area.
Waste biomass utilization	A closed system diverts all urban wood and green waste through reuse and recycling.	Wood waste from the urban forest is not utilized.	Wood waste from the urban forest is utilized as mulch or biofuel.	Wood waste from the urban forest is utilized as mulch or biofuel and sometimes high value pieces are milled and stored for later use or sold on to local value-added industries.	Low value wood waste from the urban forest is utilized as mulch or biofuel and all high value pieces are milled and stored for later use or sold on to local value-added industries.

+ + + + + + + + + + + + + + + + + + +	C C C C C C C C C C C C C C C C C C C		Indicators for Urban	Indicators for Urban Forestry Performance	
Assessment Criteria	anipaldo	Poor	Fair	Good	Optimal
Knowledge of trees Understand the	Understand the	No information	Aerial, point-based	Detailed Urban Tree	The City has an
on private property	extent, location, and	about privately	or low-resolution	Canopy analysis	i-Tree Eco analysis
	general condition	owned trees.	assessment of tree	of the urban forest	of private trees as
	of privately-owned		canopy on private	on private land,	well as detailed
	trees.		property, capturing	including extent and	Urban Tree Canopy
			broad extent.	location, integrated	analysis of the
				into a municipality-	entire urban forest
				wide GIS system.	integrated into a
					municipality-wide
					GIS system.



CONTENTS

Scope of the Engagement	2
Engagement	2
Objectives for public engagement	2
Engagement Activities	
Communications	
Who We Heard From	5
Survey demographics	5
Stakeholder workshop	6
What We Heard	
Online survey	7
Valuing and visioning the urban forest	3
Preferences for street trees	<u>S</u>
Priorities for urban forest management on City-owned land and private land	12
Satisfaction with and preferred urban forest service levels	15
Community stewardship of the urban forest	16
Mapping tool	17
Alive and well	17
Needing improvement	18
Virtual open house	19
Stakeholder workshop	20
Synthesis of feedback	22
Next Steps	25
List of Appendices	25
Appendices	26
Appendix A – Communication and Promotion Materials	26
Appendix B – Detailed Survey Results	27
Appendix C – Stakeholder Workshop Boards	3 ⁻

SCOPE OF THE ENGAGEMENT

The City of Vaughan is home to a diverse urban forest that spans a range of land uses and ownership types. Land use change and development activity associated with the City's rapid growth over recent decades has exerted significant pressure on Vaughan's urban forest. At the same time, issues such as climate change, invasive pests, and diseases, have increasingly been a source of urban forest stress. The City is now developing an Urban Forest Management Plan (UFMP) to guide the long-term management of the urban forest as a critical community resource.

Engagement

Two rounds of public engagement are planned to help inform the development of UFMP. Phase 1 of public engagement, occurred from March to April 2023, and was designed to help inform the vision, principles, and goals of the UFMP.

The second phase of engagement will take place in June 2023, and will present draft components of the UFMP and solicit feedback from the community on how the UFMP direction captures and addresses key concerns; this will include exploring which goals and strategies are prioritized through the full draft of the UFMP.

Objectives for public engagement

The project team aims to achieve the following objectives through two phases of public engagement:

- To inform the public about:
 - o The status of our urban forest and woodlands (i.e., forested areas > 0.2 hectares in area)
 - o The role of the urban forest in the community, including the unique environmental, economic, and social values it supports
 - o The challenges facing urban forest management within the city
- To involve the community in developing a long-term urban forest vision that captures the community's perspective on the city's urban forest
- To consult the community to identify opportunities to preserve and protect, grow, and enhance our urban forest
- To build community awareness, support, and advocacy for our urban forest and woodlands and the Urban Forest Management Plan and Woodland Management Strategy

ENGAGEMENT ACTIVITIES

The public was invited to provide input through an online survey, mapping tool, and a virtual open house from March to April 2023. The public was invited to participate in additional community events including an art contest and an Earth Hour Event to learn more about the urban forest and share their ideas about urban forest management. Details on Phase 1 engagement opportunities are outlined in Table 1.

Table 1 Summary of engagement opportunities provided in Phase 1

Time	Engagement Opportunities	# of Participants
March-April 2023	Survey	493 participants
March-April 2023	Mapping tool: Map Vaughan's trees	49 participants
March-April 2023	Art contest	49 submissions
March 25, 2023	Earth hour event	±350 attendees
April 3, 2023	Virtual open house	7 participants
April 25, 2023	Stakeholder workshop	10 stakeholder organizations

Communications


Information on engagement opportunities was communicated via several available online and inperson platforms to reach as many people as possible. Table 2 provides a summary of the communication/promotional avenues used in the first phase of public engagement.

On Vaughan's project page, 49 "engaged" participants contributed to one or more feedback tools, 72 "informed" participants visited multiple project pages, contributed to a tool or downloaded documents, and 233 "aware" visitors viewed the project page.

Table 2 Summary of communication tactics and platforms used in Phase 1

Launch date (duration)	Communication tactics
March 21, 2023	Project webpage on <u>vaughan.ca</u> and <u>Have Your Say, Vaughan</u>
March 21, 2023	Banner on the homepage of the City website
(for two weeks)	
March 21, 2023	Graphic on our digital sign network (see example of graphic used in
(for two weeks)	Appendix A)
March 21, 2023	Graphic on TV screens at City Hall and community centres (see
(for two weeks)	example of graphic used in Appendix A)
March 21, 2023	<u>Public service announcement</u>
March 21, April 3 and April	Council communications packages
17, 2023	
March 23, 2023	Special edition of the Vaughan Engagement eNewsletter
March 24	Blurb in the Economic Development eNewsletter
March 21 and 25, 2023	In-person events (Blue Willow and Earth Hour)

Launch date (duration)	Communication tactics
March 21 to April 2, 2023	On-hold message for people who call into the City's call centre
March 29 to April 5, 2023	Social media ads
March 30	Media coverage by NRU
April 2023	<u>Vaughan Engagement eNewsletter</u>
April 13, 2023	<u>UFMP Newsletter #1</u>



WHO WE HEARD FROM

We heard from 493 survey respondents, 49 mapping tool participants, 12 attendants of the virtual open house, and representatives from the 10 organizations at the stakeholder workshop. An art contest and earth hour event provided residents in Vaughan additional opportunities to learn more about the urban forest and the Urban Forest Management Plan project.

Survey demographics

Of the survey respondents:

- 89% reside in Vaughan
- 45% own a property or operate a business in Vaughan
- 78% are 25-64 years old: 36% are 25-44 years old, 43% are 45-64 years old
- 40% or their household member(s) were born outside of Canada,18% are ESL (English as a Second Language), 11% identify themselves as racialized person
- 33% have children (age under 18) and 22% have seniors (age 65+) in their household.

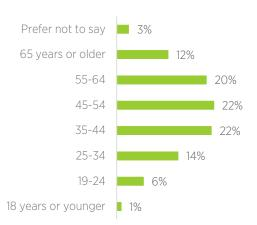


Figure 1. Age of respondents (357 responses)

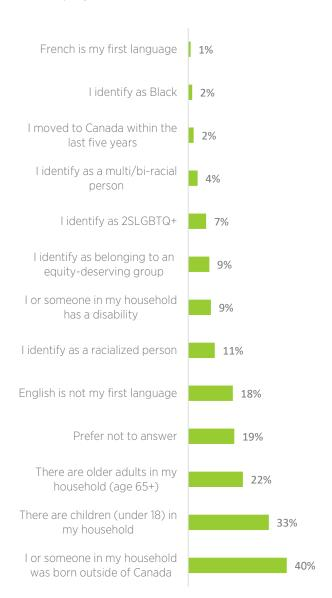



Figure 2. Cultural background of respondents (315 responses)

City of Vaughan Urban Forest Management Plan Phase 1 Engagement Summary

Stakeholder workshop

10 stakeholder organizations attended the online workshop. Stakeholders included members of:

- Toronto and Region Conservation Authority
- Mackenzie Ridge Ratepayers
- Invasives Species Centre
- York Region Catholic District School board
- Millwood Ratepayers'
- SpringFarm Ratepayers Association (SFRA)
- Association of Land Surveyors
- Woodbridge Agricultural Society
- Forests Ontario
- LEAF



WHAT WE HEARD

Key findings from the first phase of public engagement are summarized in this section for each engagement tool:

- Online survey
- Mapping tool
- Stakeholder workshop

The detailed engagement results are available in the Appendices (Appendix B: Detailed Survey Results and Appendix C: Stakeholder Workshop Boards).

Online survey

The online survey focused on five key topics:

- Understanding how the urban forest is valued and what the community's vision for it by 2042
- Preferences for street trees (size and distribution)
- Priorities for urban forest management
- Satisfaction with and preferred urban forest service levels
- Stewardship of the urban forest

Valuing and visioning the urban forest

Most respondents (33%) ranked climate benefits of the urban forest (e.g., shade and cooling of streets and buildings) as the most important value to them, followed by health and social benefits (21% of respondents), ecological benefits (20%), and environmental benefits (17%) (Figure 3). Economic benefits, such as increasing property values and attracting more tourists, were ranked as lower importance by respondents. It was voted by 56% of respondents as the least important benefit.

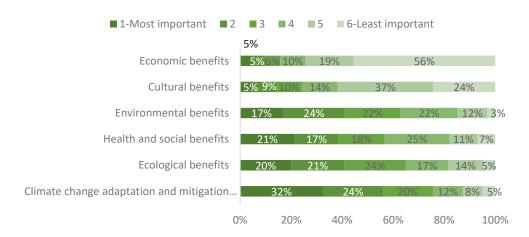


Figure 3. Respondent ranking of urban forest benefits by participants (total respondents: 434)

Respondents were asked to imagine what they would like Vaughan's urban forest to look like in 2042. 90% of participants would like to increase Vaughan's tree canopy cover in the future, with only 1% (4 people) indicating a preference for a less tree canopy. The responses were analyzed by counting the number of occurrences of a set of key terms as they appeared in respondents' answers. These in turn will be used to inform key themes for the vision (illustrated in Figure 4). Besides the term "tree" (mentioned 137 times), "green" (50 times) and "canopy" (42 times) were the most used to describe respondents' desire for more green space and larger tree canopy for recreational uses (24 times), biodiversity and "wildlife" habitat (22 times), aesthetics (22 times), "shade" and "cool[ing]" (20 times), and clean "air" (7 times) and "water" (4 times). Terms "lush" (32 times), "mature" (31 times), "health" (31 times) and "native" (16 times) indicate respondents' preference for a healthy, large, mature urban forest of native species.



Figure 4. Word cloud showing the most common words used by respondents to describe their vision of the urban forest by 2042

"I'd like for Vaughan to have trees everywhere and prioritize nature. Sidewalks should have natural canopy cover to incentivize walking."

- Survey respondent

Preferences for street trees

Eighty-six percent of survey respondents indicated that having a tree in their boulevard is very important to them. Three percent of respondents are of the position that boulevard trees are not important (2%) or slightly important (1%). This is mainly because of concern that trees can damage property (47%) and pose safety hazards (33%). The rest 11% think boulevard trees are important or moderately important to them.

Respondents were also asked to make two selections from the photos presented in Figure 5; the first being the photo that most resembles their street now and the second being the photo that depicts what they would like their street to resemble.



A. Few or no trees



C. Regularly spaced, medium-sized trees



E. Regularly spaced, large trees



B. Regularly spaced, small trees



D. Mixed spacing and species (different types of trees), medium sized trees



F. Mixed species (different types of trees) and spacing, large sized trees

Figure 5. Types of street tree planting presented to survey respondents

Most survey respondents currently live on a street with regularly spaced small trees (option B, 39%) or medium-sized trees with mixed species and spacing (option D, 27%). Overall, very few people (11%) live on streets with only large trees (option E and F). However, streets with large trees are preferred by most people (68%), especially with mixed species and spacing (option F, 50%). Only 5% of respondents would like to live on a street with small trees. Among them, 4% of respondents prefer streets with regularly spaced small trees, which is the most common streetscape on the streets where respondents currently live.

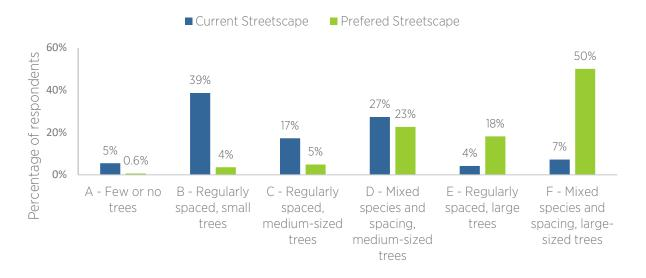


Figure 6. Respondents' current streetscape (458 responses) versus preferred streetscape (473 responses)

Priorities for urban forest management on City-owned land and private land

Most respondents feel that local residential streets are the most important locations where the City should prioritize for tree planting and replacement (selected by 61% of respondents), followed by developed trails and greenways (37%), regional roads/arterials (31%), and municipal collector roads (28%). Private land is considered as the least important location for tree planting and replacement. Only 17% of respondents believe the City should prioritize planting and replacement on private land (Figure 7).

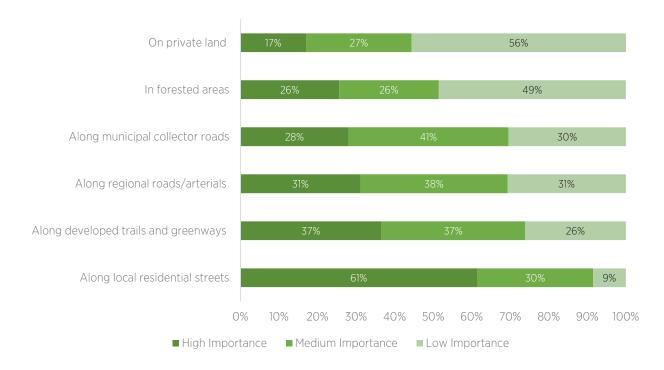


Figure 7. Ranking of areas where the City should prioritize tree planting and replacement (total respondents: 410)

"Plant significantly more trees in parks and create more trails within existing parks."

- Survey respondent

Respondents were asked to assign different levels of priority to six urban forestry actions on Cityowned lands (Figure 8). Overall, most actions were ranked as medium-high priority or essential. Specifically, increasing penalties for public tree removals, planting more street and park trees, improving tree species selection, improving soil standards, and constructing new tree planting space where few trees exist now were identified as essential actions by over 40% of respondents. Creating more opportunities for residents to participate in tree planting and care was a relatively lower priority, identified by 24% of respondents.

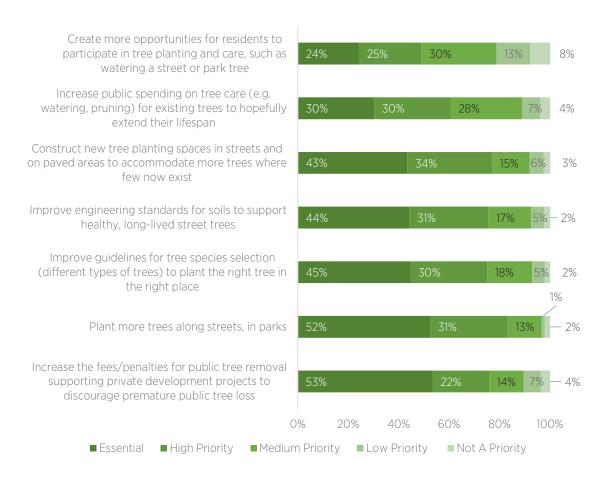


Figure 8. Priority ranking for seven urban forest actions on the City-owned land (total respondents: 381)

"Developers should be required to keep mature trees when building new subdivisions as replanting with an immature tree is not equivalent!" - Survey respondent Respondents were then asked to assign different levels of priority to eight urban forestry actions on private lands (Figure 9). All listed urban forestry actions on private land were considered as medium-high priority or essential by respondents. The top actions ranked as essential include requiring trees to be planted as green infrastructure (ranked "essential" by 55% of respondents), increasing planting requirements for new multi-family, subdivision, and commercial developments (53%), and protecting trees during construction by requiring supervision by qualified arboricultural professionals (50%). The lowest ranked action (considered more as a medium-priority action) is to allow small variation of setbacks or building heights with new development in exchange for positive urban forest outcomes, such as more planting space and parkland.

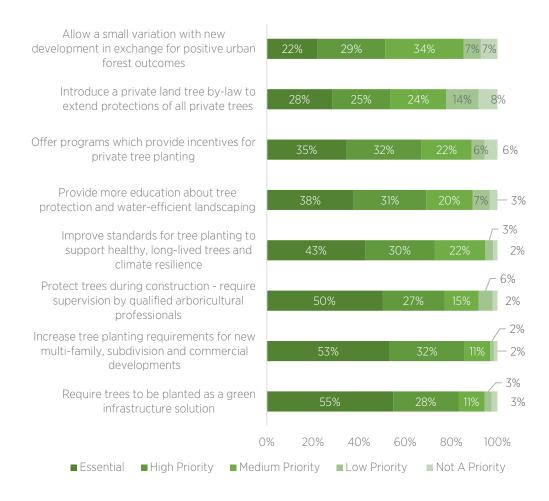


Figure 9. Priority ranking for eight urban forest actions on the private land (total respondents: 410)

Satisfaction with and preferred urban forest service levels

Respondents were asked to rank satisfaction levels with current service levels for trees provided by the City (Figure 10). A large proportion of respondents are not aware of City services in public education (36%) and pest and disease control (30%). Among people who are aware of various urban services provided by the City, they have very mixed levels of satisfaction. Participants are in general satisfied with tree pruning services (32% satisfied) but see opportunities to improve in services relating to public education (12% satisfied versus 27% dissatisfied) and tree planting and replacement (24% satisfied versus 36% dissatisfied). When it comes to tree and stump removal and pest and disease control, more respondents are neutral about these services (32% and 28% respectively) than being satisfied or dissatisfied.

Respondents also provided suggestions to improve the City's service levels. The most commonly suggested ideas are to increase the efficiency of tree replacement, inspection and pruning (38 respondents), improve tree maintenance (34 respondents), and introduce more environmental protection and development restrictions (31 respondents).

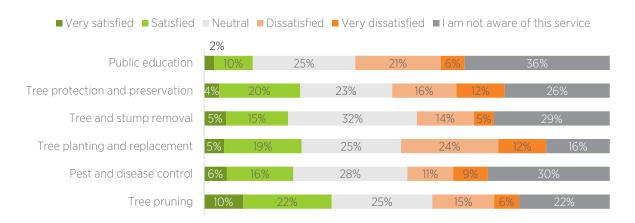


Figure 10 Satisfaction levels with current service levels for trees in parks and along streets (total respondents: 411)

Respondents were asked if they would be willing to pay for improved urban forest service levels by the City (Figure 11). While 21% of respondents wouldn't be willing to pay anything for improved services, most respondents (79%) would be willing to pay at least \$5 per year per household to support the City to deliver service levels that they are satisfied with. Among them, 20% are willing to pay at least \$100 more per household, per year.

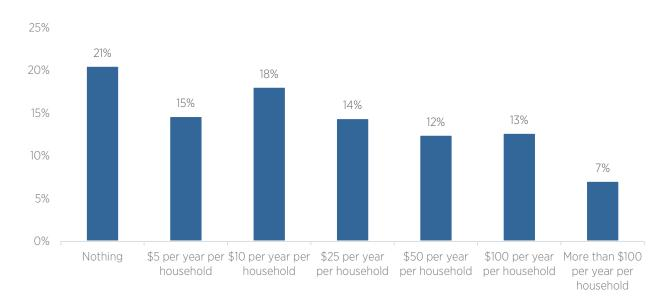


Figure 11. The amount of money respondents would be willing to pay for the City for improved service levels on public land (total respondents: 409)

Community stewardship of the urban forest

Community stewardship refers to activities that the community participates in to care for or contribute to the planning and management of the urban forest on public and private land. Of the 372 respondents, over half have pruned private tree(s) (60%), watered street tree(s) (57%), and planted private tree(s) (53%). About 10% have never participated in any stewardship activities before.

The top three barriers to community stewardship include:

- Lack of relevant information (e.g., how to participate in stewardship activities, what's available, etc.) (65%);
- Other priorities (21%); and
- Physical or mobility challenges (9%).

Mapping tool

Residents were invited to use the online mapping tool to identify and share places that they feel are alive and well or which, in their opinion, are need improvement. A total of 139 locations were identified: 115 (83%) were places needing improvement, 20 (14%) were places that are alive and well, and 4 (3%) were areas that respondents both appreciate and see opportunity for improvements. Locations were submitted by 45 participants. Where in some cases a single respondent submitted multiple locations, respondent locations were weighted in the figures following (Figure 9 and 10); all unique respondent submissions have a common weight of one divided amongst however many submissions they made.

Alive and well

Most of the alive and well places were in or near a park, such as Mackenzie Glen District Park, Marita Payne Park, and forested areas near Humble River (Figure 12). Most people highly value the locations for the opportunity to recreate (e.g., walk the dog and exercise) (35%) and see and support biodiversity and wildlife (30%). Other respondents appreciate the overall look and view of the space (20%).

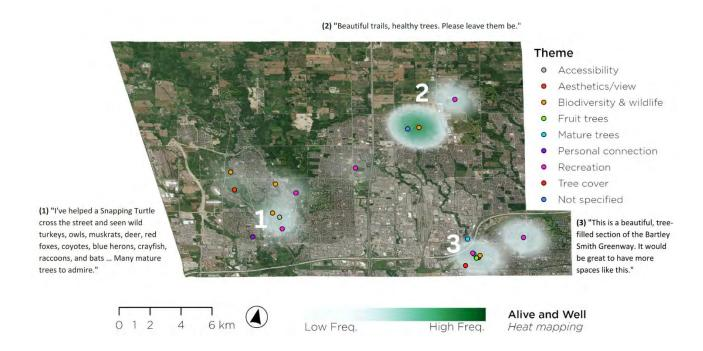


Figure 12 Alive and well urban forest places identified in the online mapping tool

Needing improvement

Urban forest places needing improvement are shown on Figure 13. Residential areas near Mackenzie Glen District Park were the most common areas for improvement. Other hotspots for improvement were identified in the western Vaughan near Kortright conservation area, along the greenway in the southwestern part of the city, and in residential areas in the southern and southeastern parts of the city. The most common improvement expressed by respondents was adding more trees (including replacing removed or dead trees; 23%) and improving urban forest management practices (especially addressing issues regarding littering and avoiding over-trimming understory; 21%). People also had suggestions on where trails and walkways could be extended, connected, and improved (9%).

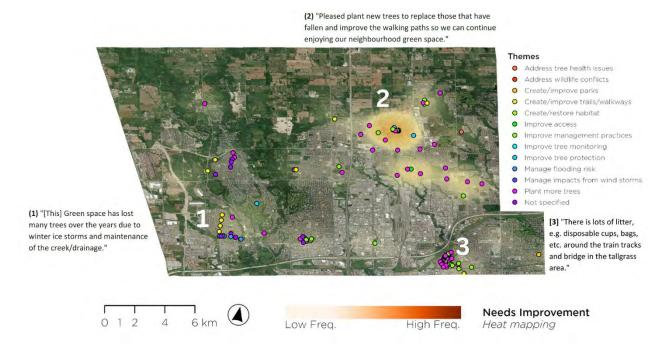


Figure 13 Urban forest places needing improvements identified in the online mapping tool

Virtual open house

The virtual open house on April 3rd was another channel where community members could watch a presentation about the state of the urban forest, ask questions to the project team, and to share their thoughts on how to improve Vaughan's urban forest. Twelve (12) participants attended the open house. Through live polling available during the event, participants indicated they most valued the environmental (e.g., rainwater management and air cleaning) and climate benefits (e.g., shade and cooling benefits) the most, whereas they considered economic and cultural values (e.g., increased property value and aesthetic values of trees) less important (Figure 14).

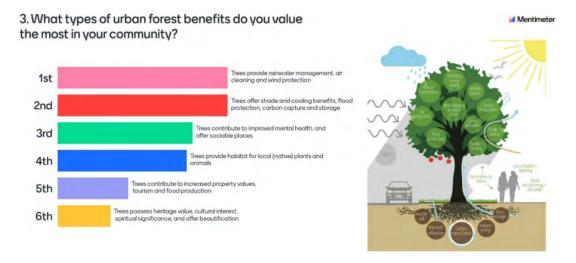


Figure 14. The urban forest benefit that participants value the most (total respondents: 7).

Participants also shared their opinion on the current levels of urban forest service by the City. Overall, they were somewhat neutral to dissatisfied with most of the tree services, such as tree pruning and protection (Figure 15). Participants were the least satisfied with public education related service, indicating a key area for future improvement.

4. How satisfied are you with the current levels of service provided by the City?

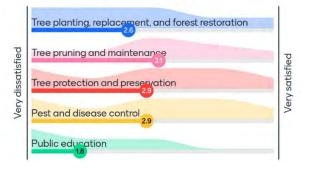


Figure 15. Participants' satisfaction levels of the City's current levels of urban forest services.

Stakeholder workshop

On April 25, 16 members of ten targeted stakeholder groups attended workshop about the Urban Forest Management Plan. Participants were representatives from other levels of government, environmental/non-profits, ratepayers associations, school boards, and professional organizations. The project team presented an overview of the state of the urban forest and facilitated a conversation to hear about opportunities and challenges facing Vaughan's urban forest using four urban forest themes:

- Growing
- Managing
- Protecting
- Partnering

Participants were asked to rank five management objectives developed from those urban forest themes (Figure 16). Among 14 respondents to this question, seven believed that tree and forest protection and preservation should be the priority in urban forest management, followed by tree planting, reforestation and tree replacement (6 participants). Most participants saw pest, disease and invasive controls and tree pruning and maintenance as lower priorities, compared to other management objectives.




Figure 16. Ranking of the urban forest management objectives by workshop participants (total respondents: 14)

On the topic of planting and managing the urban forest, participants discussed the challenges of competing interests and needs for space (e.g., trees versus development), limited seedling stock and increasing seedling prices. Several improvement opportunities were identified on both public and private land. Participants saw the opportunity to increase planting on City-owned properties, such as parks, stormwater management ponds, and schools. They also suggested tree planting and care programs for residents and businesses to grow the urban forest on private land. Participants

identified that non-profit organizations (e.g., LEAF) could play a crucial role in managing the tree planting programs for local communities.

The major concern regarding tree protection was the removals of trees due to development impacts. Participants identified opportunities to improve tree outcomes through revisiting tree protection measures, fines for illegal tree removals, regulations to prioritize habitat connectivity through development, replanting conditions to support tree replacement, and public education and stewardship opportunities.

The conversation around urban forest partnership was embedded in the discussions of other themes throughout the workshop. Specifically, participants saw opportunities for improving education and stewardship programming through leveraging the capacities of the City's partners like LEAF, the Region of York, school boards, and the TRCA.



SYNTHESIS OF FEEDBACK

The feedback received from the survey, mapping tool, virtual open house and stakeholder workshop will be used to inform the drafting of the Plan's visions, goals, and priorities. Highlighted from the community inputs will specifically go towards drafting:

- A vision for the urban forest
- Goals related to:
 - o Growing
 - o Managing
 - o Protecting
 - o Stewarding

The tables also describe how each key statement (i.e., "what we heard") will be considered in the development of the UFMP.

SUMMARY OF FEEDBACK FOR THE URBAN FOREST PLANNING AND LONG-TERM VISION

SUMMARY OF FEEDBACK FOR GROWING THE URBAN FOREST

What we heard	How it will be considered
Survey respondents wanted an increasing	The draft UFMP's canopy cover target
tree canopy cover in the future.	will take that preference into account.
Both survey respondents and stakeholder	
workshop participants believed that tree	
planting, reforestation and tree replacement	

is one of the most important management	
objectives and actions.	
 Stakeholder workshop participants identified important opportunities to grow the urban forest through collaboration with regional and local organizations, business, community groups, and schools. Survey respondents would like to see more trees being planted along streets and in parks, especially along local residential streets and developed trails and greenways. On private land, respondents suggested to increase tree planting through green infrastructure projects, new multi-family, subdivision and commercial developments, and offer incentives for private tree planting. There is an opportunity to increase community satisfaction through improving tree planting and replacement practices. Respondents have a strong preference toward large trees with mixed species and spacing along streets 	The draft UFMP will include recommendations for tree planting that incorporates community's value and preferences.

SUMMARY OF FEEDBACK FOR MANAGING THE URBAN FOREST

What we heard	How it will be considered
 Survey respondents expressed mixed levels of satisfaction towards current tree management services. They were overall satisfied with tree pruning services but neutral about pest and disease control and tree and stump removal. Mapping tool participants would like more 	The project team will incorporate this input when developing the recommendations for tree management and include recommendations to clarify and improve services levels
trees planted and better management practices applied to address current issues such as littering in forested areas and overtrimmed understory vegetation. On City-owned land, most respondents	The draft UFMP will make
supported the improvement of both tree	recommendations to improve planting

species guidelines and soil engineering	site construction standards to support
standards, construction of new tree planting	the health and survival of trees given site
spaces in streets and paved areas, and an	and climate requirements.
increase in public spending on tree care for	
existing trees.	

SUMMARY OF FEEDBACK FOR PROTECTING THE URBAN FOREST

What we heard	How it will be considered
 More survey respondents were dissatisfied than satisfied by current urban forest service levels for tree protection and preservation. 	The draft UFMP will consider strategies to improve tree protection and preservation that move the City towards meeting or exceeding current public expectations
 Stakeholder workshop participants considered tree and forest protection and preservation as the most important urban forest management objective. On public land, most respondents considered increased fees and penalties for public tree removal as the most essential in urban forest action. On private land, respondents recommended to enhance tree protection during construction (e.g., by requiring supervision by qualified arboricultural professionals), introduce a tree bylaw to extend protections of all private trees. 	The draft UFMP will make recommendations that include policy tools and approaches to improve protection of trees on both public private land

SUMMARY OF FEEDBACK FOR STEWARDING OF THE URBAN FOREST

What we heard	How it will be considered
 Survey respondents were dissatisfied with public education services by the City. Over half of the respondents had pruned, watered, or planted a tree. About 10% had never participated in any stewardship activities. The biggest barriers to community stewardship are: 	The draft UFMP will recommend ways to address barriers and encourage urban forest stewardship.

Phase 1 Engagement Summary

o Lack of relevant information	
 Other commitments and priorities 	
o Physical or mobility challenges	
Most respondents would like to see more	The draft UFMP will recommend ways for
opportunities to participate in tree planting	the City to encourage urban forest
and care (49% considered it as an essential or	stewardship, including education on tree
high priority action).	planting and care. Recommendations will
 Stakeholder workshop participants saw 	also include ways to partner with local
opportunities to improve education and	and regional stakeholders to increase and
stewardship in tree and ground cover	enhance engagement and stewardship
planting, invasive species management, and	opportunities.
tree removals.	

NEXT STEPS

The findings from the first phase of community engagement will inform the development of the draft UFMP, including a long-term vision and priorities for implementation. Phase 2 of public engagement is expected to occur in June 2023 to gather feedback on the strategic framework of the UFMP.

LIST OF APPENDICES

Appendix A: Communication and Promotion Materials

Appendix B: Detailed Survey Results

Appendix C: Stakeholder Workshop Boards

APPENDICES

Appendix A – Sample Communication and Promotion Materials



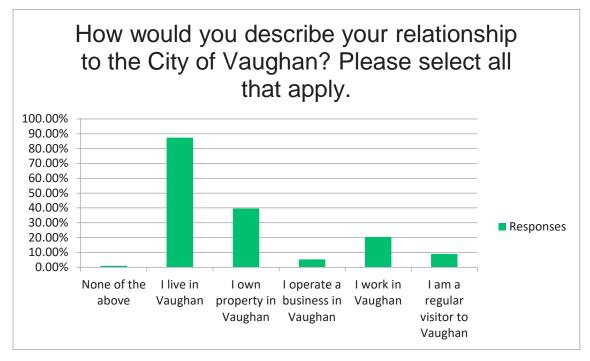


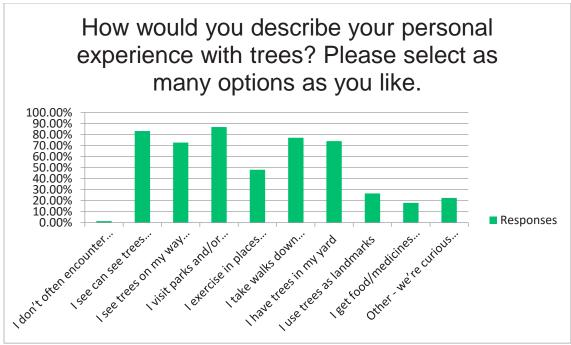
Figure A 1. Examples of graphic used for communication and promotion on various platforms

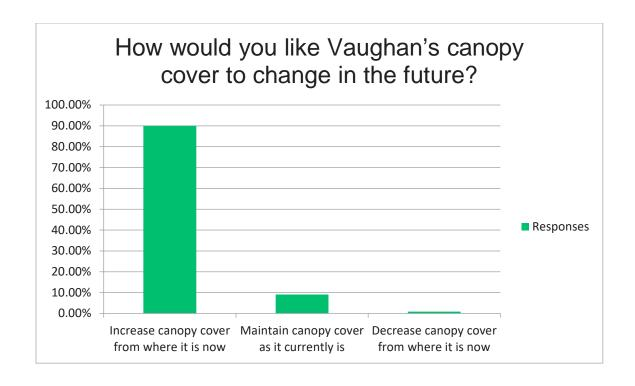
Top: graphic used for the City's digital sign network Bottom: graphic used for TV screens at the City Hall and community centres

Appendix B - Detailed Survey Results

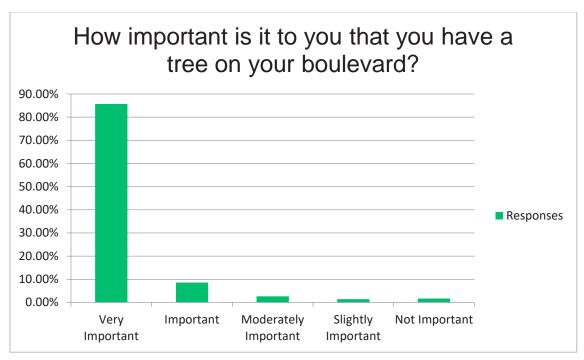
The section includes responses that are not covered/summarized in the main body of the report.

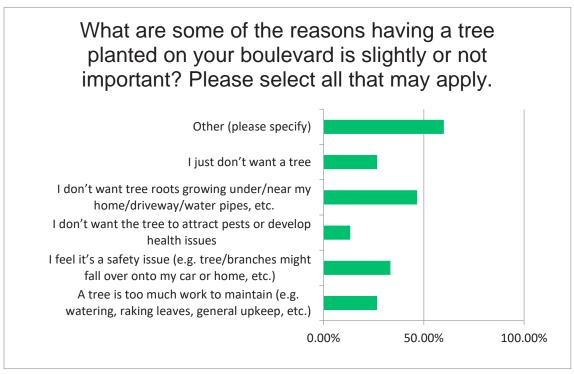


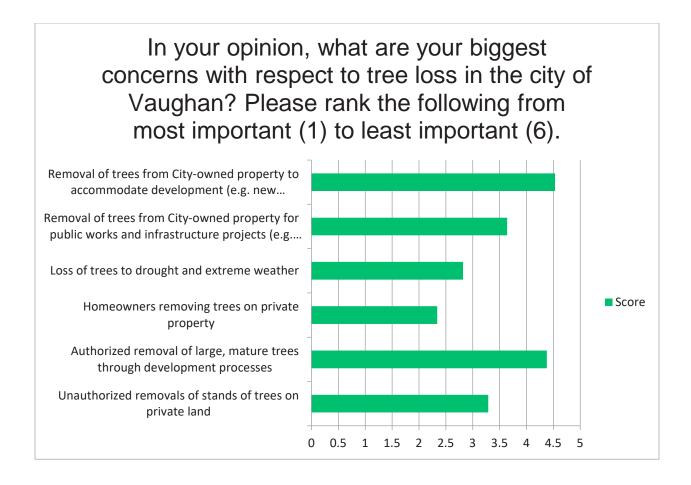










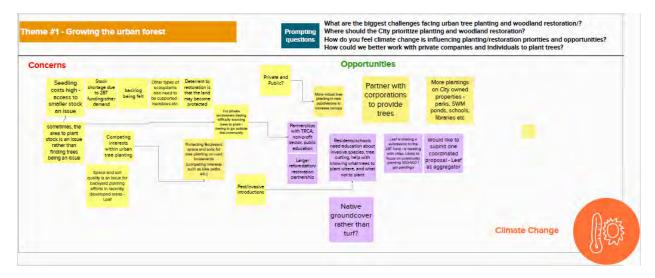


Appendix C – Stakeholder Workshop Boards

Stakeholder participants

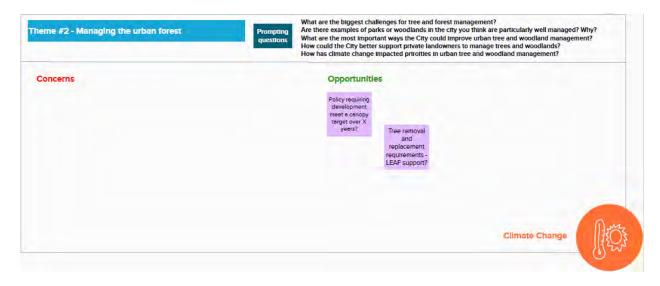


Theme #1 – Growing the urban forest

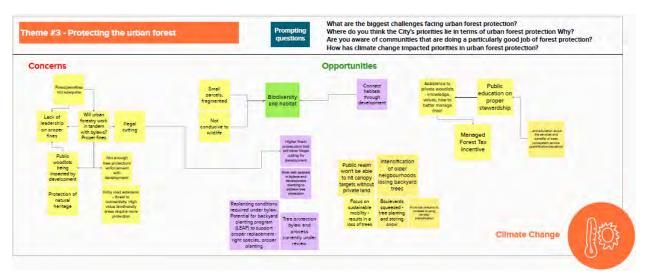


Phase 1 Engagement Summary

Theme #2 – Managing the urban forest

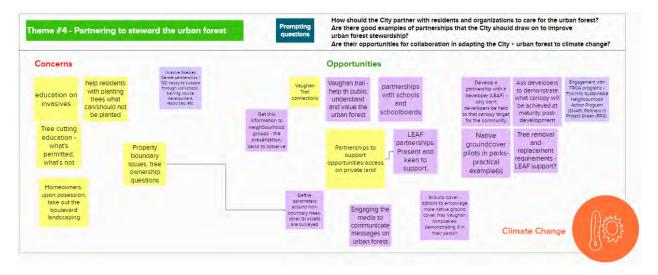


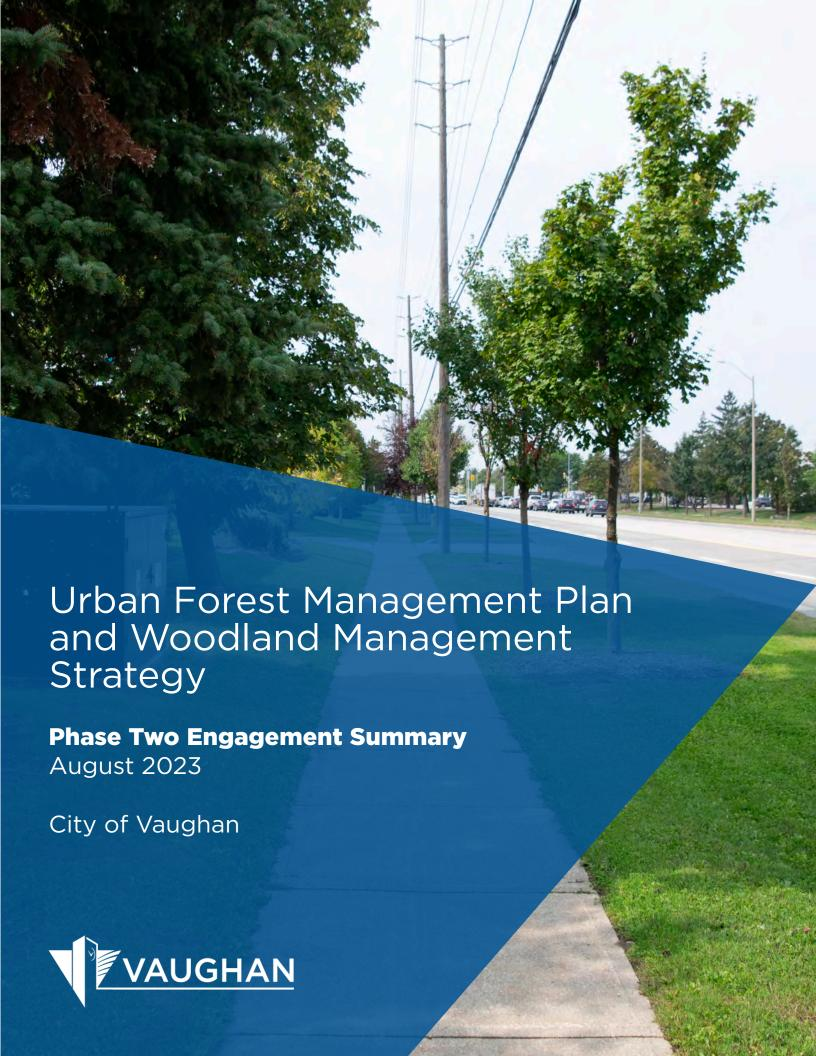
Theme #3 – Protecting the urban forest



Phase 1 Engagement Summary

Theme #4 – Partnership to steward the urban forest





CONTENTS

Scope of the Engagement	2
Engagement	2
Objectives for public engagement	2
Phase 2 Engagement Activities	3
Communications	3
Who We Heard From	4
Survey demographics	4
Stakeholder workshop	5
What We Heard	6
Online survey	6
Vision	6
Targets	7
Strategy prioritization	7
Goal #1 - Align urban forest management with best practices	8
Goal #2 - Maintain a healthy and safe urban forest	8
Goal #3 - Expand the urban forest canopy and associated benefits	9
Goal #4 - Protect trees and woodlands for future generations	9
Goal #5 - Increase community stewardship.	10
Open ended thoughts	10
Stakeholder Workshops	11
Pop-up events	12
Appendicies	14
Appendix A - Detailed Survey Results	14
Appendix B – Stakeholder Workshop Boards	17
Appendix C – Pop-up Event Boards	19

SCOPE OF THE ENGAGEMENT

The City of Vaughan is home to a diverse urban forest that spans a range of land uses and ownership types. Land use change and development activity associated with the City's rapid growth over recent decades has exerted significant pressure on Vaughan's urban forest. At the same time, issues such as climate change, invasive pests, and diseases, are evolving sources of urban forest stress. The City is now developing an Urban Forest Management Plan (UFMP) and supporting Woodland Management Strategy (WMS) to guide the long-term management of the urban forest as a critical community resource.

Engagement

Public engagement to help inform the development of the UFMP and WMS was split into two phases. Phase 1 of public engagement occurred from March to April 2023 and was designed to help inform the vision, principles, and goals of the UFMP.

The second phase of engagement took place in June 2023, and involved presenting the strategic framework for both the UFMP and WMS and seeking feedback from the community on how the UFMP proposed directions capture and addresses key concerns. This included exploring which goals and strategies are prioritized in the final version of the UFMP and WMS.

Objectives for public engagement

The project team aims to achieve the following objectives through two phases of public engagement:

- To inform the public about:
 - The status of our urban forest and woodlands (i.e., forested areas > 0.2 hectares in area)
 - o The role of the urban forest in the community, including the unique environmental, economic, and social values it supports
 - The challenges facing urban forest management within the city
- To involve the community in developing a long-term urban forest vision that captures the community's perspective on the city's urban forest
- To consult the community to identify opportunities to preserve and protect, grow, and enhance our urban forest
- To build community awareness, support, and advocacy for our urban forest and woodlands and the Urban Forest Management Plan and Woodland Management Strategy

PHASE 2 ENGAGEMENT ACTIVITIES

The public was invited to provide input through an online survey, community open house, and two stakeholder workshops in June 2023. Details on Phase 2 engagement opportunities are outlined in Table 1.

Table 1. Summary of online engagement opportunities offered in Phase 2

Time	Engagement Opportunities	# of Participants
June 2023	Survey	117
June 15 and 27 2023	Targeted Stakeholder Workshops	13

Communications

Information on engagement opportunities was communicated through several online and inperson platforms to reach as wide an audience as possible. Table 2 provides a summary of the communication/promotional avenues used in the second phase of public engagement.

Table 2. Summary of in-person engagement opportunities offered in Phase 2

Time	In-Person Engagement Opportunities
June 8 2023	Community Open House
June 13 to June 16	Pop up event - Civic Resource
June 16 to June 19	Pop up event - Bathurst Clark
June 19 to June 21	Pop up event - Pierre Berton
June 21 to June 23	Pop up event - Ansley Grove
June 23 to June 26	Pop up event - Vellore Village
June 26 to June 28	Pop up event - Maple
June 28 to June 30	Pop up event - Pleasant Ridge
June 30 to July 4	Pop up event - Dufferin Clark

Table 3 Summary	of comm	nunication	tactics	and	platforms	used in	Phase 2
-----------------	---------	------------	---------	-----	-----------	---------	---------

Launch date (duration)	Communication tactics
May 25	Updated project webpage on vaughan.ca and Have
	Your Say, Vaughan
May 25 for two weeks; June 5 for two	Banner on the homepage of vaughan.ca
weeks	
May 25 for two weeks; June 5 for two	Graphic on our digital sign network
weeks	
May 25 for two weeks; June 5 for two	Graphic on TV screens at City Hall and community
weeks	centres
May 25, June 5	Public service announcements
May 25, June 5 – we had two go out	Council communications packages
June 5 (one with the PSA, one	
announcing the art contest winners),	
and June 22	
June 5 for two weeks	Synthia message
June 5 to June 30	Paid social media ads and organic social media
May 29, June 14	Vaughan Engagement eNewsletter
June 20	UFMP eNewsletter (to project mailing list)

WHO WE HEARD FROM

In Phase 2 we heard from 117 survey respondents, representatives from 10 organizations at the stakeholder workshops, and an estimated 111 people at pop-up events.

Survey demographics

Of the survey respondents:

- 96% reside in Vaughan
- 78% are 25-64 years old: 36% are 25-44 years old, 43% are 45-64 years old
- 33% of respondents or their household member(s) were born outside of Canada, 16% of respondents speak English as a nonnative language and 10% identify themselves as racialized person
- 26% have children (age under 18) and 19% have seniors (age 65+) in their household

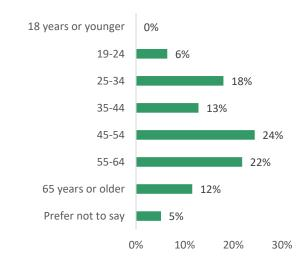


Figure 1. Age of respondents (357 responses)

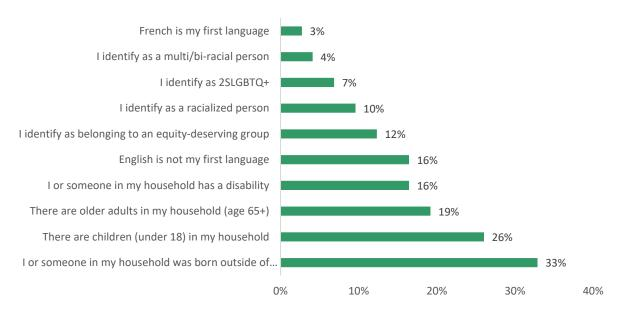


Figure 2. Cultural background of respondents (315 responses)

Stakeholder workshop

13 participants from 10 stakeholder organizations attended the online workshop. Stakeholders included members of:

- Toronto and Region Conservation Authority
- LEAF
- OLS
- Nature Canada
- Forests Ontario
- Ontario Woodlot Association
- WSP
- Castle Point Land Development
- Smart Cities Remington Group
- The local land development community

WHAT WE HEARD

Key findings from the second phase of public engagement are summarized in this section for the following engagement methods:

- Online survey
- Stakeholder workshop
- Pop-up events

Online survey

The online survey collected feedback on the draft UFMP strategic framework and work done to date. The survey asked community members to provide input to help prioritize the draft UFMP goals and supporting strategies. Prior to completing the survey, 72% of respondents had reviewed the proposed UFMP and WMS strategic framework, and 91% identified that they understood the content. The survey covered four sections:

- Vision
- Targets
- Goals and Strategies
- Open ended thoughts

The detailed survey results are available in Appendix A.

Vision

Survey respondents were presented with the following draft vision statement:

"Our vision is for a healthy and sustainable urban forest canopy that supports biodiversity, human health and recreation, and community climate resilience to provide a greener future for generations to come."

84% of respondents agree with the draft vision statement (Figure 3). When asked if the vision, goals and strategies provide a good direction for the management of the City's urban forest overall, 22% strongly agreed, and 56% somewhat agreed.

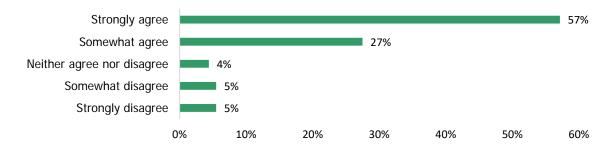


Figure 3. Respondent perspective on draft vision statement (91 responses)

The top three themes from the survey regarding improving the vision statement and urban forest management in Vaughan are:

- Protection and Preservation: There is a strong emphasis on protecting and preserving the existing forest canopy, woodlots, and green spaces in Vaughan. Suggestions included to reduce ambiguity in the vision statement.
- Community Engagement and Stewardship: Adding a stewardship component in the vision statement was identified in several responses. Respondents emphasized the need for community members to recognize the importance of tree preservation, support healthy urban forests, and actively participate in tree care initiatives.
- Climate Change Resilience: Respondents stress the importance of addressing climate change and enhancing resilience within the UFMP. This includes implementing climate adaptation and mitigation strategies to protect the community from the effects of climate change and promoting a greener future.

Targets

In May of 2021, York Region released a State of the Forest Report that suggested that an appropriate canopy cover target for Vaughan might be between 25% and 35%. With the knowledge that Vaughan's 2019 city-wide canopy cover was 20%, 90% of respondents would like to increase the City's urban forest canopy and 85% are in favor of introducing a canopy target.

The York Region's State of the Forest Report also suggested a woodland canopy target of 14% to 17%. The woodland target differs from the canopy target in that it only considers woodland (i.e., forest) canopy. 92% of respondents support increasing the area of its woodlands and 84% support introducing a woodland canopy target.

The leading theme among those who did not support urban forest and/or woodland canopy increases and targets was a need to balance canopy coverage with other community outcomes, such as housing and development.

Strategy prioritization

The draft UFMP developed 5 goals and 14 strategies to guide urban forest management in Vaughan for the long-term future. The goals cover different aspects of planning and management that all work towards achieving the vision of the Plan.

Respondents identified protecting trees and woodlands for future generations (goal 4) as a high priority (40% selected as most important), while increasing community stewardship (goal 5) was noted as the least important (65% selected as least important) (Figure 4).

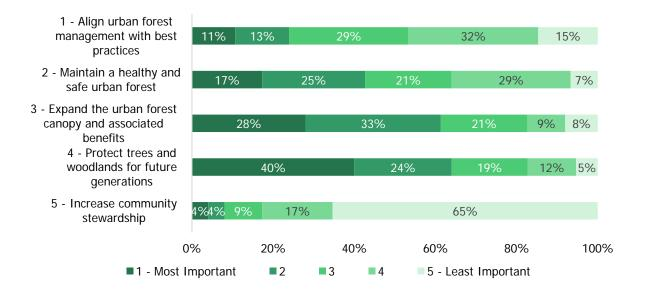


Figure 4. Respondent ranking relative importance of draft goals (75 responses)

Respondents were also asked how they would prioritize strategies associated with each urban forest management goal. This information helps the project team understand which strategies survey respondents believe are the most effective and important to achieve each goal.

Goal #1 - Align urban forest management with best practices.

Respondents were asked to prioritize strategies when thinking about the management of the urban forest, the implementation of this plan, and the integration of this plan into other city initiatives and departments. A sustainable urban forestry program aligned with best practices was a high priority action, chosen by 56% of respondents as highest priority (Figure 5).

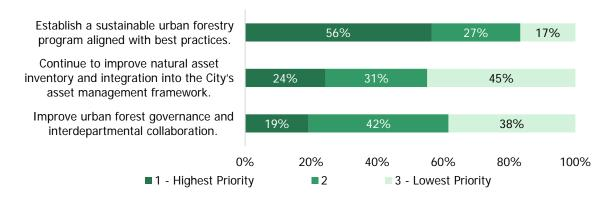


Figure 5. Respondent ranking of Goal #1 strategy priorities (78 responses)

Goal #2 - Maintain a healthy and safe urban forest.

When asked to prioritize strategies when thinking about maintenance and monitoring of the urban forest, respondents identified a transition from reactive to more proactive urban forest

maintenance as a high priority (Figure 6). Minimizing the risk of pest, disease and invasive species impacts to the urban forest was identified as a medium priority by respondents with an equal number of respondents selecting it as first, second, and third priority for goal 2 actions.

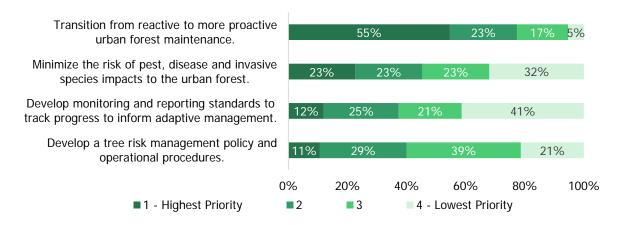


Figure 6. Respondent ranking of Goal #2 strategy priorities (75 responses)

Goal #3 - Expand the urban forest canopy and associated benefits.

Goal 3 strategies focused on tree establishment, replacement, and enhancement. Increasing tree planting rates to compensate for loss and achieve the canopy cover target was identified as a high priority, and restoring and expanding woodlands to enhance biodiversity and connectivity was a medium to high priority (Figure 7).

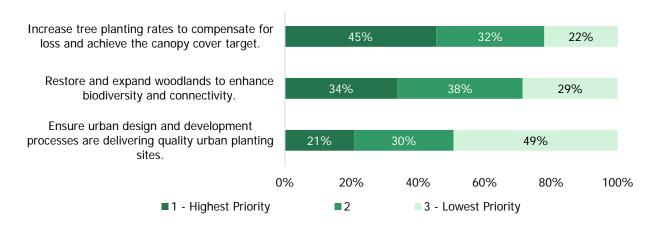


Figure 7. Respondent ranking of Goal #3 strategy priorities (77 responses)

Goal #4 - Protect trees and woodlands for future generations.

When asked to prioritize strategies when thinking about tree preservation and protection in Vaughan, tree protection outcomes on private land was a higher priority than on private land (Figure 8).

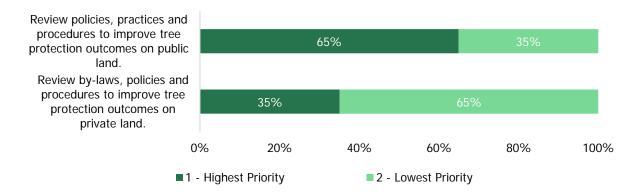


Figure 8. Respondent ranking of Goal #4 strategy priorities (57 responses)

Goal #5 - Increase community stewardship.

Survey respondents assigned higher priority to improving awareness of urban forest benefits and proper care compared to strengthening partnerships to expand the urban forest, when asked about goal 5 and urban forest engagement and collaboration (Figure 9).

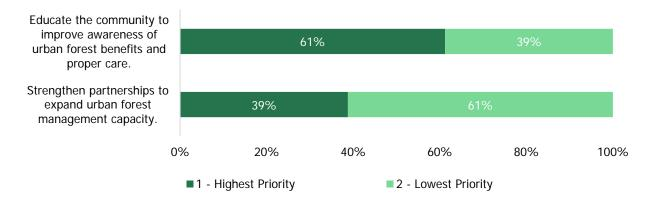


Figure 9. Respondent ranking of Goal #5 strategy priorities (49 responses)

Open ended thoughts

Having reviewed the proposed goals and strategies, respondents were asked to comment on the strategic framework for Vaughan's UFMP, including the vision, goals, actions, or anything else coming to mind. Top themes from responses were:

- Planting Guidelines and Requirements: Several responses highlight the need to protect and preserve existing urban canopy cover, woodlands, and green spaces. Planting guidance that emphasizes that prioritizes the benefits of large, mature trees are prioritized among responses.
- Community Stewardship and Partnership: A number of responses emphasized the importance of engaging the community, including schools and educational institutions, in tree-related initiatives. There is a desire for increased awareness and outreach efforts to

- involve residents in the City's vision and to promote ongoing stewardship to increase City capacity for tree planting and maintenance.
- Importance of Trees and Forests: Many responses express the significance of trees and forests in terms of their environmental benefits, such as mitigating climate change, providing habitats for wildlife, offering recreational spaces for communities, and contributing to overall well-being in Vaughan.
- Tree Preservation during development: Several responses stress the need for responsible land development practices that prioritize tree preservation. Expanding development and roads that cause tree clearing is a concern among survey respondents.
- Enforcement and ongoing evaluation of best practices: There are calls for implementing bylaws, fines for illegal tree cutting, and preventing the destruction of trees during land development.

Other responses touched on climate change and tree suitability and proactive and ecologically sustainable pest control.

Stakeholder Workshops

Stakeholder workshops were held on June 15 and 27, 2023 to give targeted stakeholder groups, including other levels of government, non-profit and professional organizations an opportunity to comment on the draft Plan. 13 participants from 10 groups attended the workshops. The project team presented stakeholders with an overview of the work done to date, and the strategic frameworks for both the UFMP and the WMS. Through an online facilitated discussion, participants identified priority strategies and commented on opportunities, benefits, gaps and challenges in the strategic framework, as well as its implementation.

Stakeholder comments on the UFMP and WMS framework focused on expanding urban forest canopy, with participants raising comments about private planting subsidies, managing the urban forest, maintenance, planting guidelines, and developing community partnerships. For example, participants noted that LEAF currently provides education and training opportunities for community members and both LEAF and Nature Canada have been involved with local organization and groups to promote tree equity through planting in the region. Participants also suggested creating a centralized tree planting and care resource written for the public, either through partnership or independently, as a way to increase stewardship of the urban forest.

Tree management was also a theme among participants. Participants suggested improving site design to benefit tree growth, introducing a broader range of tree protection measures, and revisiting the bylaw to discuss how to protect small trees and trees planted on private property.

Concerning the WMS, stakeholder discussion gravitated towards biodiversity conservation and habitat. Specifically, climate change resilience, seed sourcing, and invasive species management were identified as components to steer the development of the WMS.

Community Open House

A community open house was held on June 8, 2023 at Vaughan City Hall. The open house was underattended. As a result, staff decided to engage community members through several popup events at community locations over the following two weeks. Public engagement and the collection of feedback through the pop-up events was more fruitful.

Pop-up events

Eight pop-up events were held at public facilities across the community (see Table 2). These pop-up events provided members of the community with another opportunity to have their priorities and values heard. Through poster board and small one-on-one discussions, members of the community were invited to identify their priority goals and strategies on the UFMP and WMS framework. Boards from pop-up events can be found in Appendix C. An estimated 111 members of the community engaged with the pop-up materials.

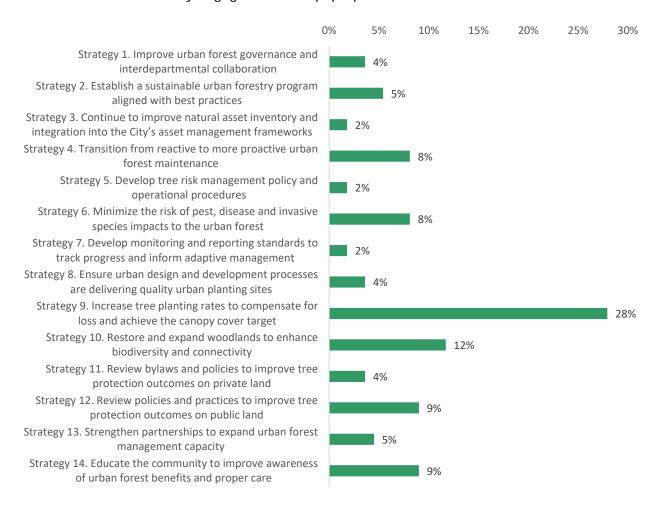


Figure 10. Draft Strategy prioritization from pop-up events. (111 responses)

28% of participants identified increasing tree planting rates to compensate for loss and achieve the canopy cover target as a priority strategy. 12% of participants identified restoring and expanding woodlands to enhance biodiversity and connectivity as their priority; this was the second most common priority area. 9% of participants selected strategies twelve or fourteen and 8% selected strategies four or six (Figure 11).

Summary of suggested revisions

Feedback received during phase 2 engagement shows a high satisfaction with the draft UFMP and priorities that are mostly aligned with the ones proposed in the draft plan. Responses collected during phase 2 engagement have been summarized to inform revisions to the draft UFMP.

The project team will consider the following updates to the draft UFMP:

- Increase the implementation priority of actions under:
 - Goal four to protect trees and woodlands for future generations (top priority from survey)
 - Goal three to expand the urban forest canopy and associated benefits (top priority from pop-up events)
- Reduce the implementation priority of actions under goal five, to increase community stewardship, while utilizing resources to help achieve actions under other goals
- Provide more content or emphasis on the following topics:
 - Protecting existing canopy cover, woodlands, and green spaces with planting guidelines that emphasize the retention and planting of large, mature trees
 - Improving partnerships with schools and educational institutions to foster stewardship
 - Enhancing responsible land development practices that proactively prioritize tree preservation
 - o Increasing bylaw enforcement to ensure that best practices are adopted

These suggested revisions will be considered along with input from Council, staff, and the project team to finalize Vaughan's draft Urban Forest Management Plan and present it to Council for adoption.

LIST OF APPENDICES

Appendix A: Detailed Survey Results

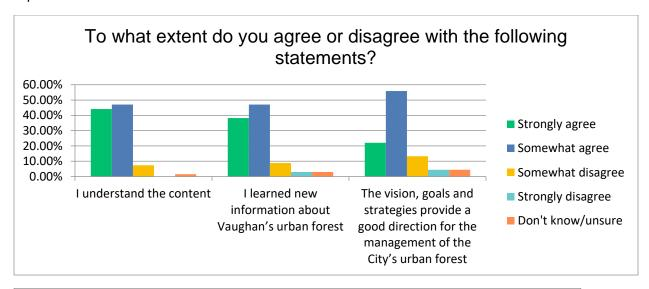
Appendix B: Stakeholder Workshop Boards

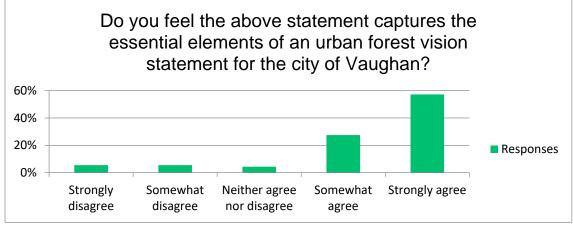
Appendix C: Pop-up Event Boards

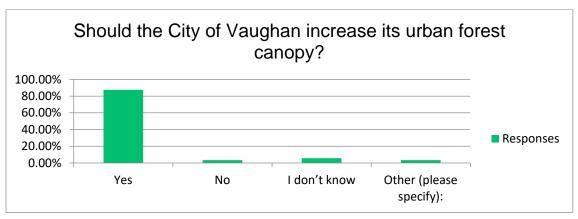
APPENDICIES

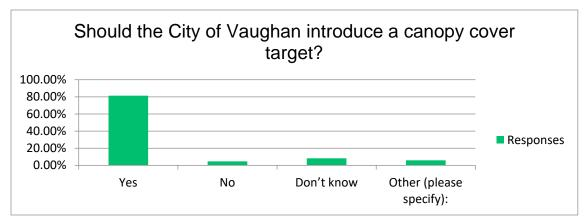
Appendix A - Detailed Survey Results

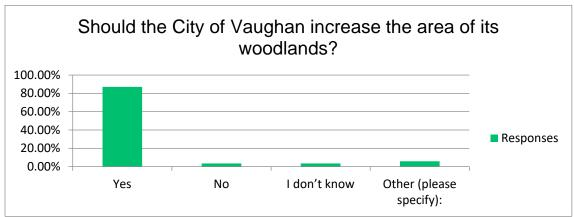
This section includes responses that are not covered/summarized in the main body of the report.

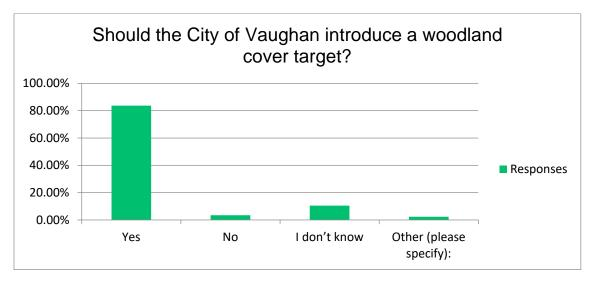




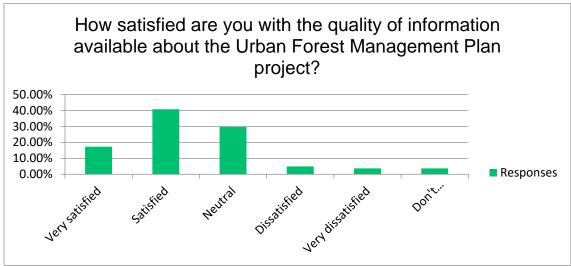


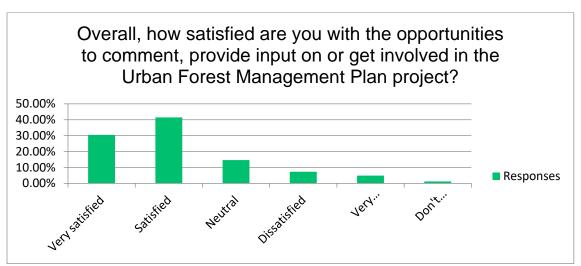













Appendix B – Stakeholder Workshop Boards

This section includes feedback material from stakeholder participants.

Goal #1 – Align urban forest management with best practices



Goal #2 - Maintain a healthy and safe urban forest



Goal #3 - Expand the urban forest canopy and associated benefits



Goal #4 - Protect trees and woodlands for future generations

Draft strategies:	Are there opportunities, gaps, or imp	elementation challenges to consider?
Review bylaws, policies, and procedures to improve tree protection outcomes on both public	Opportunities + benefits	Gaps + challenges
and private land		Boundary trees are Can be a feundary reco- trough arsue?
	What are the top priorities for implen	nentation?

Goal #5 – Increase community stewardship



Woodland management




Appendix C – Pop-up Event Boards

This section includes event boards from pop-up engagement events.

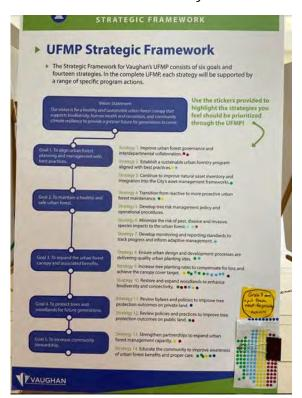
Civic Resource Library



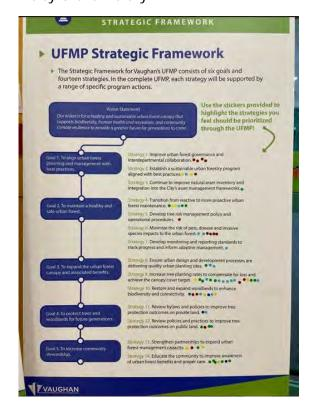
Bathurst Clark Resource Library



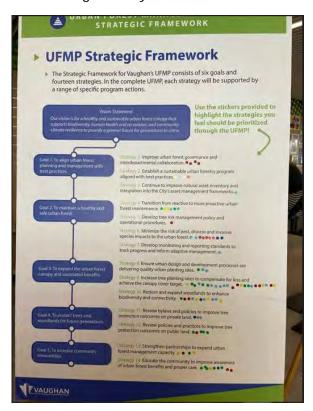
Pierre Berton Resource Library



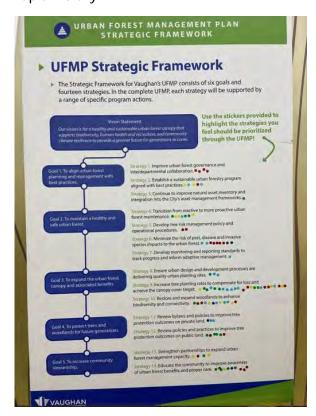
Ansley Grove Library




Vellore Village Library




Maple Library

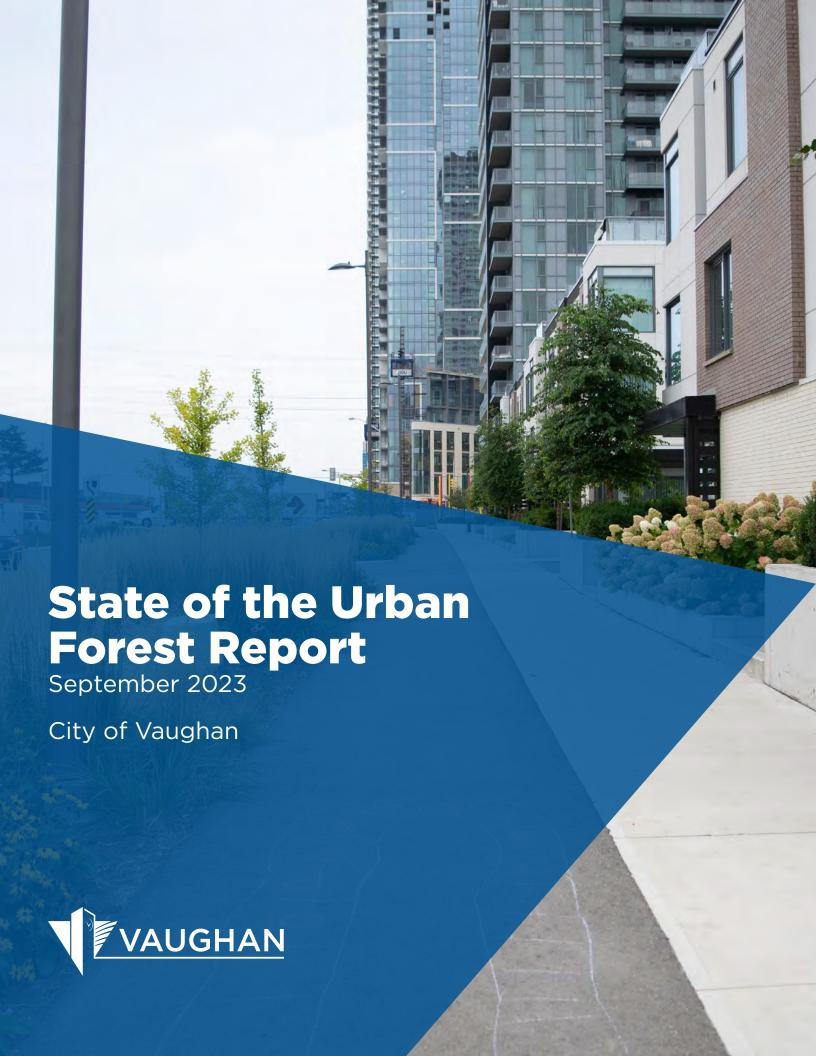


Pleasant Ridge Library



Dufferin Clark Library





Project Team Acknowledgment

Diamond Head Consulting Ltd. (DHC) prepared this State of the Urban Forest Report for the City of Vaughan. DHC acknowledges the participation and support of City of Vaughan departments and staff in preparing this document.

Prepared by:



Date:

September 2023 (v.1.2)

Consultant Team:

Tyler Searls Amelia Needoba Marco Sanelli Camille Lefrançois Cindy Cheng Nguyet-Anh Nguyen Vlad Romanescu

Executive summary

This is Vaughan's first State of the Urban **Forest Report.** This document contains information, analysis, and benchmarking that the City of Vaughan will use to plan for the sustainable management of its urban forest. Additionally, the analysis serves as a reference point for assessing change in the urban forest, supporting comparison against evolving urban forest conditions.

The urban forest is made up of every tree and forest ecosystem contained within the Vaughan's boundary. Urban trees provide a wide range of benefits to visitors and residents of Vaughan. These benefits, often referred to as ecosystem services, include improved physical and mental health, urban habitat, clean air and water, carbon storage. stormwater interception, and relief from the urban heat island effect, to name just a few.

The City of Vaughan is in the process of developing its first Urban Forest Management Plan. This State of the Urban Forest Report contains analysis that will be used to inform the actions put forward through that document.

This Report's central analysis is detailed in Part 2, which contains analyses of the city's tree canopy (2019) using remote sensing datasets, and of the city's inventory of 130,000 street trees. The Report also briefly outlines the legislative and regulatory framework influencing tree management in Vaughan.

As of 2019, Vaughan's city-wide canopy cover was 20 percent. Two-thirds of the canopy area is contained to Vaughan's urban area, and the remainder to the rural area. The City is responsible for the management of 880 ha of tree canopy, constituting about 16 percent of all canopy in the city. Lands under the ownership and management of the Toronto and Region Conservation Authority contain 24 percent of the city's canopy area in woodland and natural ecosystems. The City manages **130,000 street trees** and is responsible for the management of more than 180 ha of city-owned woodland.

In 2022, Vaughan's Forestry Group operated on a total operating budget of just over \$1.7 million dollars. This represents a lower operating budget compared to some nearby peer communities on a per capita basis. This level of operational investment means that the Forestry Group maintains its street tree population reactively (responding to more than 5,000 service requests per year), rather than proactively, and that virtually no maintenance occurs within woodland areas.

When assessed against a set of criteria and indicators for sustainable urban forest programs, the City's program scored "Fair" in 2023, indicating core elements of an urban forest program are in place. but opportunities to achieve a healthier. more sustainable urban forest exist. The full criteria and indicator assessment is provided through Appendix A.



Quick Facts

- 20 percent city-wide canopy cover in 2019
- 16 percent of Vaughan's total canopy is on City-owned land, 24 percent is on Toronto and Region Conservation Authority owned-land, and the remaining 60 percent is on private or other ownership
- ±130,000 street trees
- 25 percent of street trees are maple (*Acer*), 10 percent are Norway maple (*Acer* platanoides)
- Estimated street tree structural replacement value of \$110 million

Table of Contents

Part 1. Introduction 1

- 1.1 What is the Urban Forest and Who Manages it?
- 1.2 What are the Benefits?
- 1.3 How do we Measure Urban Forest Values?

Part 2. The Urban Forest 6

- 2.1 Tree Canopy
- 2.2 Street Tree Inventory
- 2.3 Woodland Ecosystems

Part 3. Vaughan's Urban Forestry Program 22

- 3.1 Staff
- 3.2 Key Service Areas
- 3.3 Service Requests
- 3.4 Budget
- 3.5 Key Challenges

Part 4. Regulatory Context 30

- Part 5. Peer City Comparison 35
- Part 6. Program Report Card 37
- Part 7. References 38

Part 8. Appendices 39

Appendix A: Urban Forestry 'Report Card'

Appendix B: Woodlot Height-Area Frequency Plots

Appendix C: Version History

Glossary of key terms

Biodiversity Biodiversity encompasses all living species on Earth and their

relationships to each other. This includes the differences in

genes, species and ecosystems.

Canopy cover A measure of the extent of the urban forest based on the

amount of ground covered by the foliage of trees when viewed

from above.

The many and varied benefits to humans provided by the Ecosystem services

> natural environment and from healthy ecosystems. Recreation potential, shade, water filtration, and pollination are all examples of ecosystem services associated with the urban

Green infrastructure Natural and human-made community assets that support

ecological and hydrological functions and processes.

Tree equity When all people experience the benefit of trees and the urban

forest in proportion to their needs.

Urban forest All trees and their ecosystems within the City of Vaughan,

including trees in private yards, public parks, conservation areas, environmental buffers, open spaces as well as those along boulevards and roadways, and in wetlands, natural areas,

and the city's vast woodland communities.

A set of activities performed by the City and community Urban forest program

> partners to plan, grow, manage, protect, and steward the urban forest, as well as all related policies, equipment,

resources and knowledge.

Woodland Groupings of trees consistent with the definitions put forward

under the Forestry Act, Municipal Act, and City of Vaughan

Official Plan; meeting a minimum area of 0.2 ha.

Woodlot The City of Vaughan is home to 25 community woodlots,

supporting a range of management values and more than 180

ha of combined woodland area.

Part 1. Introduction

The City of Vaughan is a vibrant and diverse metropolitan area, covering more than 270 km² in the heart of south-central Ontario. The city is comprised of a mosaic of urban, suburban, rural, and naturalized landscapes. supporting a broad range of land uses. The city is now home to more than 320,000 people¹, and welcomes millions of visitors each year.

Vaughan's urban forest includes more than 5,400 ha of tree and forest canopy, and provides the community with considerable value, supporting rich recreation and leisure opportunities, and contributing to the community's urban character and quality of life.

This State of the Urban Forest Report provides a snapshot of Vaughan's urban forest, consisting of a summary of its current extent, composition and value, existing management practices, as well as the key challenges it faces.

The 2023 State of the Urban Forest report is organized into the following sections:

Introduction: provides an overview of why we need the urban forest and how it benefits the community of Vaughan.

The Urban Forest: highlights findings about the current status of Vaughan's urban forest in terms of its distribution, condition, and importance to our community.

Vaughan's Urban Forestry Program:

summarizes Vaughan's Forestry program and available Forestry resources.

Regulatory Context: describes the legislative, regulatory, and policy frameworks that inform urban forest management within the city.

Peer City Comparison: compares Vaughan's urban forest and management program with that of a set of peer communities.

Program Report Card: provides a "report card" scoring of Vaughan's urban forest management program based on a series of established criteria and indicators.



1.1 What is the Urban Forest and Who Manages it?

Vaughan's urban forest includes all trees and their ecosystems within the city's municipal area. This includes trees in private yards, public parks, and in conservation areas, as well as those along boulevards and roadways, and in wetlands, natural areas, and the city's woodland communities. The urban forest also includes the soils. plant and animal communities that coexist with trees and tree canopy in urban environments.

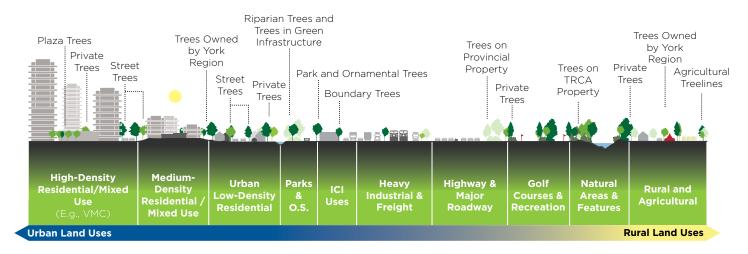
Urban forests are dynamic, living systems. The current composition, health and extent of Vaughan's urban forest is the product of past management and events that have impacted the urban forest to this point.

The urban forest is part of Vaughan's green **infrastructure**, supporting much of the city's biodiversity, cleaning air and water, and improving the quality and livability of the city's diverse neighbourhoods (Figure 1-1).

Vaughan's urban forest spans both public and private land and, as a result, its management is a shared responsibility.

The City manages trees on City-owned lands, such as those growing in parks and open space, in woodlands, and along roadways. On non-City lands, trees are managed by property owners and other land managers. The City does regulate some activities affecting private trees through the Tree Protection By-law and through development processes, but management of private tree canopy is largely out of the City's jurisdiction.

Figure 1-1. While Vaughan's urban forest spans a range of land uses, this document is scoped around the city's forested parks and intensively managed street trees.



1.2 What are the Benefits?

The urban forest provides important benefits for the health and livability of the community. Those benefits, sometimes called **ecosystem services**, have been widely studied, and include providing habitat for wildlife², stabilizing steep slopes, storing and sequestering carbon³, and urban cooling⁴, to name a few. Ecosystem services are often classified into four main classes:

Cultural - describing the values held by people related to beautification, sense of place, mental and physical health. spirituality, recreation, and tourism.

Regulating – describing services which regulate the environment such as pollination, air and water quality, storm water interception, and urban cooling.

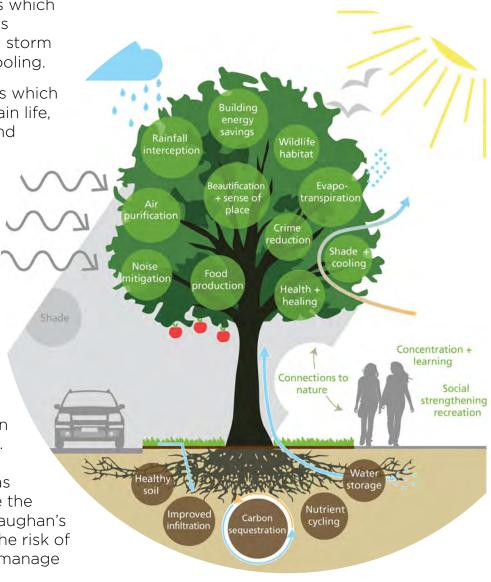
Supporting - describing services which support the conditions to maintain life, including habitat, biodiversity, and enabling natural processes.

Provisioning - describing the tangible products of trees and forest products such as medicines, fruits, and nuts (and could include sawlogs/ pulpwood).

The urban forest is a crucial community asset, just like engineered infrastructure assets such as roadways, pipes, and sewers. Proper management of the urban forest can have several cobenefits that reduce the pressure on the City's engineered infrastructure. For instance, increasing tree cover and pervious surfaces in urban areas can reduce surface runoff, minimize the volume of water moving through Vaughan's stormwater system, and decrease the risk of localized flooding. It is essential to manage

and maintain the urban forest as a valuable community asset to realize these benefits fully. Neglecting the urban forest can result in several negative impacts, such as reduced biodiversity, compromised human health. and increased maintenance costs for the City's engineered infrastructure.

On June 4, 2019 the City of Vaughan joined a growing number of its peer communities in declaring a climate emergency. 5 Urban trees and the services they provide are an important part of the City's response to climate change.



1.3 How do we Measure Urban **Forest Values?**

Measurement of the services generated by the urban forest and its associated value is not straight forward. Fortunately, readily available tools, such as the USDA's i-Tree suite of software, support some standard and quantifiable measures through which ecosystem services can be evaluated.

The USDA's i-Tree Eco software was to estimate the ecosystem services generated by Vaughan's tree canopy, as well as it's associated financial value. City-wide estimates of ecosystem services are estimated based on the composition of an inventory of 100 sample plots stratified to capture the broad range of urban forest conditions present within Vaughan (Table 1-1). Vaughan's street tree inventory was used to attain ecosystem service estimates

for the value of those trees, specifically (Table 1-2).

The results indicate that Vaughan's canopy stores nearly half a million tons of carbon (with an estimated value of \$103 million), and sequesters more than 14,200 additional tons of carbon every year (with an estimated value of \$2.7 million per year) (Table 1-1). Carbon pricing is based on the Candian Beyond carbon storage and sequestration, Vaughan's urban forest provides more than \$3.2 million in airquality-related services annually.

Vaughan's street tree inventory also provides significant benefits, although on a smaller scale. Vaughan's street trees store an estimated 24.000 tons of carbon (valued at \$5.6 million), and sequester an additional 750 tons every year (with an estimated value of \$180,000 per year) (Table 1-2). Additionally, the street trees

Table 1-1. City of Vaughan ecosystem services generated by all canopy cover within Vaughan. (i-Tree Eco)

i-Tree Eco Ecosystem Service Estimates (i.e., All Trees in the City)								
Ecosystem Service	Dollar Value (\$)							
Carbon & Stormwater								
C Sequestered annually in trees (t)	14,200	\$2,682,000						
C stored in trees (t)	542,000	\$102,291,000						
Avoided runoff (L)	1,221,268,000	\$2,839,000						
	Air Quality							
CO removed annually (t)	5.4	\$8,000						
NO2 removed annually (t)	19.7	\$14,500						
O3 removed annually (t)	194.6	\$960,000						
PM10 (t)	/	/						
PM2.5 (t)	13	\$2,230,000						
SO2 removed annually (t)	2	/						
Total air pollution removed (t/year)	234.7	\$3,215,000						
	Total Annual Service Value	\$6,428,000						
	Total Stored Carbon Value	\$102,291,100						

generate over \$300,000 in extra ecosystem services annually. i-Tree Eco estimated the structural value of the City's tree inventory at \$110 million. Structural value is intended to capture the hypothetical cost to replace the entire inventory with trees of similar condition and size.

It is important to note that the i-Tree software only provides quantitative estimates for a limited set of ecosystem services, and there are many other cultural, regulating, provisioning, and supporting services provided by urban forests that cannot be easily valued. While the estimates in Table 1-1 and Table 1-2 provide a measurable estimate of some key services, the full range of services provided by Vaughan's urban forest, and their associated financial value, is likely much higher than what is reported here.



Table 1-2. City of Vaughan ecosystem services generated by the City's tree inventory. (i-Tree Eco)

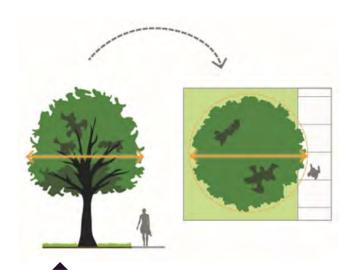
i-Tree Eco Ecosystem Service Estimates (i.e., Inventory Trees Only)								
Ecosystem Service	Service Estimates	Dollar Value (\$)						
Ca	Carbon & Stormwater							
C Sequestered annually in trees (t)	750	\$179,000						
C stored in trees (t)	24,000	\$5,670,000						
Avoided runoff (L)	55,880,000	\$130,000						
	Air Quality							
CO removed annually (t)	0.4	Negligible						
NO2 removed annually (t)	0.9	/						
O3 removed annually (t)	9.5	\$53,000						
PM10 (t)	/	/						
PM2.5 (t)	0.4	\$81,000						
SO2 removed annually (t)	O.1	/						
Total air pollution removed (t/year)	11.3	\$135,000						
	Total Annual Service Value	\$444,000						
	Total Stored Carbon Value	\$5,670,000						
Total	Structural Replacement Value	\$110,000,000						

Part 2. The Urban Forest

Vaughan's urban forest has undergone significant change over the last few centuries. The landscape once consisted of abundant stands of hardwoods. forb meadows, and mixed woodland communities. Today, isolated remnants of those native systems make up part of a larger mosaic of landscapes that, together with exotic species, constitute Vaughan's urban forest. This section presents baseline metrics on Vaughan's urban forest extent. composition, and structure.

2.1 Tree Canopy

Canopy cover is a common measure of the extent of an urban forest. Many jurisdictions track canopy cover over time to monitor change in the extent of their urban forest. and to inform management planning. As part of the analysis completed in support of this Report, Vaughan's canopy cover was



What is Tree 'Canopy'?

A tree's canopy refers to the leafed area sitting atop the trunk. Canopy area is often used area covered by a trees canopy as viewed from above, and is a common metric used in strategic initiatives such as this, as it is a relatively accessible indicator which generally corresponds to the scale, standards, and level of resources available to a management program.





measured using a combination of LiDAR data and satellite imagery (both from 2019. Figure 2-1). In the future, LiDAR-supported canopy mapping can be repeated to measure canopy cover change over time.

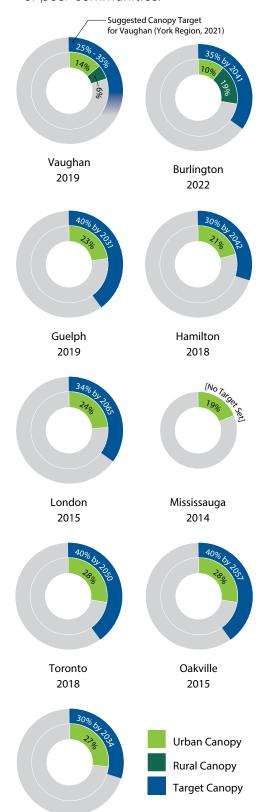
Vaughan's Canopy

In 2019, Vaughan's city-wide canopy cover was estimated to be 20 percent, measuring more than 5,400 ha Seventy-one percent of Vaughan's total canopy area is in the urban boundary and 29 percent is located within the rural area. Canopy cover over the urban and rural areas is estimated to be 18 percent and 26 percent, respectively. This Report has summarized canopy coverage by two-hectare grid (Figure 2-3), census dissemination area (DA) (Figure 2-4). neighbourhoods (Figure 2-5), by ward (Table 2-2), and by generalized land use (Table 2-2). The Region of York's 2021 State of the Forest report recommended a 25% to 35% target canopy cover target for the City of Vaughan, and a woodland cover of 14% to 17%.6

How Does Vaughan Measure Up?

Several of Vaughan's peer communities in south-central Ontario have also completed assessments of canopy cover using a range of methods (Figure 2-2). Municipal canopy cover amongst Vaughan's peer communities tends to range from 20 to 30 percent, averaging 24 percent. Communities with rural areas tend to have higher city-wide canopy coverage, where explicitly measured (e.g., Burlington has included rural canopy in their measurement. Hamilton has not). Rural areas tend to inflate community-wide canopy cover measures given the reduced intensity of urban land uses typical of rural landscapes. A more detailed peer city comparison is provided in Part 5 of this Report.

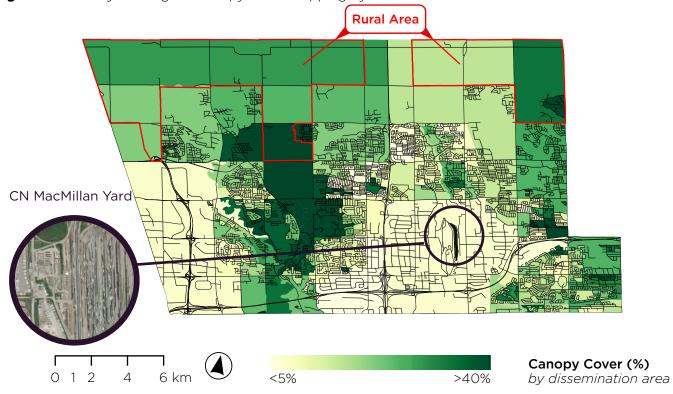
Figure 2-2. A comparison of Vaughan's urban forest canopy and that of a selection of peer communities.



Rural Area West Don River Riparian Area Municipal Woodlands Parks and Open Space ____ TRCA Canopy Cover (%) 0 1 2 0% >40% by two-hectare grid

Figure 2-3. City of Vaughan canopy cover mapping by two-hectare grid.



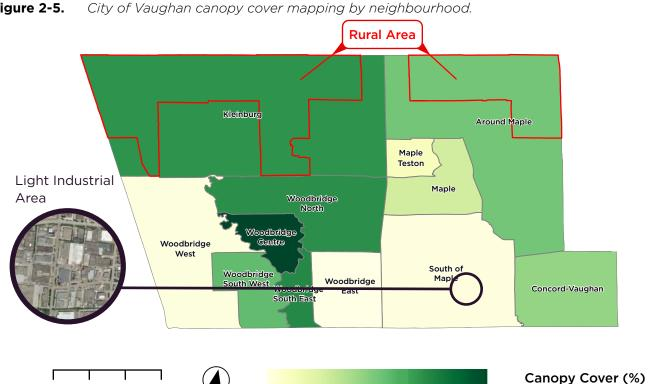


Canopy Mapping

Figure 2-3 and Figure 2-4 depict canopy cover mapped by two-hectare grid and by census DA, respectively. Both give similar insight into the high-level distribution of canopy cover across Vaughan's municipal area. Dissemination Areas (DA) are a spatial unit used by Statistics Canada and are typically drawn to capture between 400 to 700 residents. The boundaries are typically sensitive to natural, political, and humanconstructed barriers (such as the road network). Both Figure 2-3 and Figure 2-4 illustrate that Vaughan's canopy cover is concentrated in woodlands and river valley corridors; including features like the Don River. Humber River and Bvod Conservation Park. Areas of low canopy cover are most identifiable in Vaughan's industrial areas, and in particular those in and around the CN MacMillan Yard in the south-east of the city (Figure 2-4).

Neighbourhoods

Vaughan's neighbourhoods with highest tree canopy cover are Woodbridge Centre (35 percent), Woodbridge South East (28 percent), Woodbridge North (27 percent), and Kleinburg (27 percent) (Figure 2-5). These neighbourhoods have a higher proportion of natural landcovers, including woodland areas. In contrast, the neighbourhoods of Woodbridge East, South of Maple, and Woodbridge West feature predominantly industrial and commercial type uses and each have canopy cover below 10 percent (Figure 2-5).



7.5%

Figure 2-5.

by neighbourhood

35%

30% 24% 25% **Mean 18%** 20% 19% 20% Canopy % 15% 15% 13% 10% 5% 0% Ward 2 (Woodbridge Ward 1 Ward 3 Ward 4 Ward 5 (Thornhill) (Maple/Kleinburg) (Woodbridge/Vellore) (Concord/Thornhill West)

Figure 2-6. City of Vaughan canopy cover by ward.

Ward

Ward

By municipal electoral Ward, Vaughan's Ward 1 has the highest canopy cover (24 percent) in the city, given it largely corresponds to Vaughan's rural area (Figure 2-6). In terms of Vaughan's urban wards, Ward two sits at 20 percent canopy cover, benefiting from the contributions of woodland features such as Boyd Conservation Park and the Humber River Valley. Ward 5 has 19 percent canopy cover, Ward 3 has 15 percent, and Ward 4 has 13 percent. Mean canopy cover by Ward is 18 percent (Figure 2-6).

Ownership

By ownership, 16 percent of Vaughan's total canopy area is on City-owned land, 24 percent is on Toronto and Region Conservation Authority-owned land, and the remaining 60 percent falls into private or other ownership classes (Table 2-1). Most tree canopy on TRCA lands is woodland canopy (more under Section 2.3).

North)

Table 2-1. City of Vaughan canopy area by ownership.

Ownership	Land Area (ha.)	Canopy Area (ha.)	Canopy Coverage (%)	Proportion of Total Vaughan Canopy Area (%)
City	3,829	884	23%	16%
TRCA	2,091	1,291	62%	24%
Other (Incl. Private)	21,537	3,260	15%	60%
Total	27,435	5,435	100%	100%

Consolidated Land Use

To identify relationships between built form and tree canopy, a consolidated land use layer was created based on the City's Official Plan⁸.

The largest land use in Vaughan is low-rise residential, which covers more than 4,800 ha but has an average canopy coverage of only 12 percent, bringing down the city-wide canopy cover average (Table 2-2). More than 60 percent of Vaughan's canopy is located within the Natural Area land use, which prioritizes conservation and protection of woodlands and other natural ecosystems.

Canopy cover in the rural area is 26 percent, higher than the urban area, which averages 18 percent.

Canopy Composition

Vaughan's canopy cover was classified as either coniferous or deciduous tree types using a machine learning classifier. The results of this analysis found 81 percent of the city's canopy was deciduous and 19 percent coniferous (Figure 2-7). Vaughan's coniferous trees are concentrated along riparian corridors and in river valleys (e.g., East and West Humber River).

Table 2-2. City of Vaughan canopy area and coverage by consolidated land use.

Consolidated Land Use	Area (ha)	Overstory Count (est.)	Canopy Area (ha)	Canopy Cover (%)	Crown Density (tree/ha)	
Urban Area						
Low-Rise Residential	4,854	253,822	579	12%	52	
Natural Area	3,989	394,787	2,208	55%	99	
Public Roads	3,715	199,499	407	11%	54	
Employment	3,055	45,774	96	3%	15	
Secondary Plans	2,744	52,408	222	8%	52	
Commercial Plaza (+ Theme Park)	886	21,744	53	6%	25	
Infrastructure and Utilities	761	23,716	68	9%	31	
Parks and Open Space	558	31,095	109	20%	56	
Private Open Spaces	463	15,273	61	13%	33	
High-Rise	108	3,693	12	11%	34	
Institutional	53	1,052	3	6%	20	
Sub-total	21,349	1,047,693	3,834	18%	43	
Rural Area						
Rural/Agricultural	3,570	90,374	390	11%	25	
Natural Area	2,069	197,885	1,102	53%	96	
Infrastructure and Utilities	199	9,021	42	21%	45	
Public Roads	183	13,840	38	21%	75	
Low-Rise Residential	32	1,723	6	19%	53	
Secondary Plans	32	3,670	23	70%	114	
Sub-total	6,086	316,513	1,601	26%	68	
Total	27,435	1,364,206	5,435	20%	52	

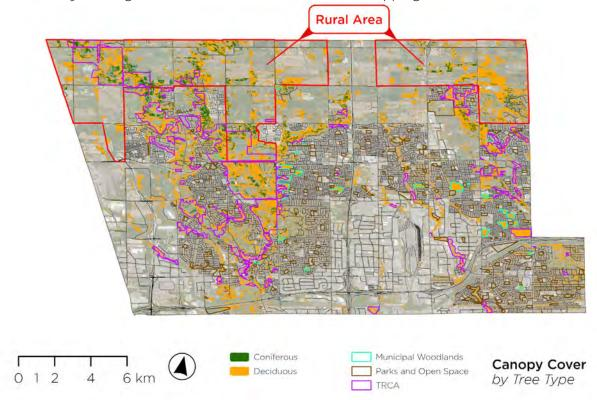
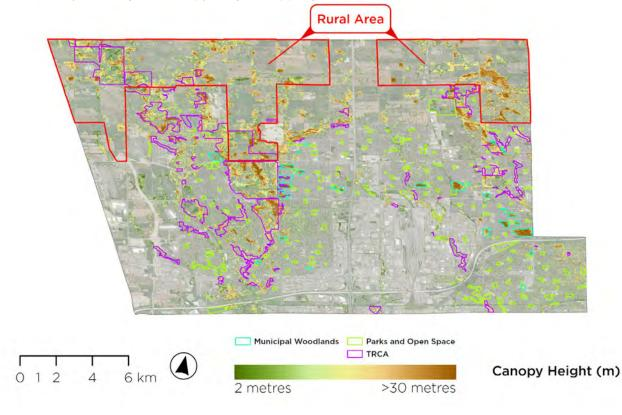


Figure 2-7. City of Vaughan deciduous and coniferous tree mapping.





Canopy Height

The average tree height across all trees in Vaughan is 13 meters. Figure 2-8 shows the tallest trees in Vaughan identified from LiDAR data, with a maximum height of approximately 43 meters. These tall trees are primarily located within the city's woodlands and riparian corridors throughout the city.

Land Surface Temperature

The cooling effect of trees on urban environments has been well documented by the scientific literature. In Vaughan, the warmest temperatures recorded on June 16. 2021 were found in areas with low tree canopy and high impervious cover, such as industrial areas. Conversely, forested areas along river valleys and within city woodlands were observed to be up to 14°C cooler compared to highly impervious areas with mostly buildings and roads, as illustrated in Figure 2-9.

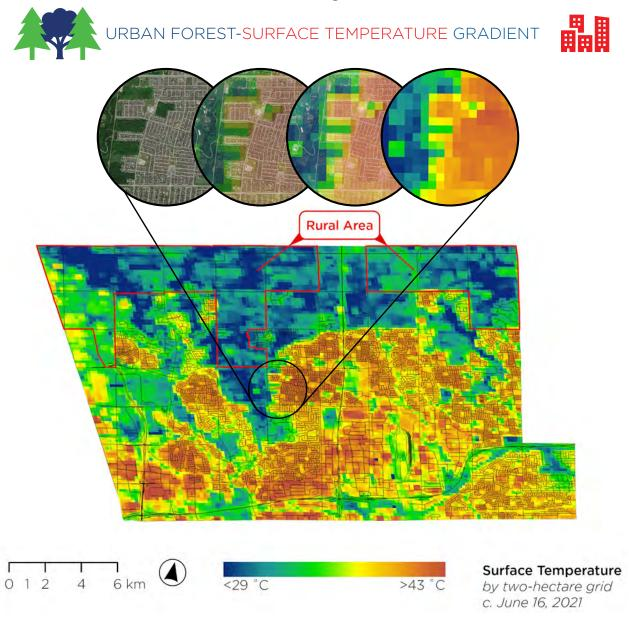


Figure 2-9. Mean maximum recorded surface temperature on June 16, 2021.

2.2 Street Tree Inventory

Vaughan's Parks, Forestry and Horticulture Operations Department maintains an inventory of more than 130,000 trees as of January 2023 (Figure 2-10). These trees are primarily located along streets, not including regional roads. The inventory was established in 2015 and has not been updated since that time.

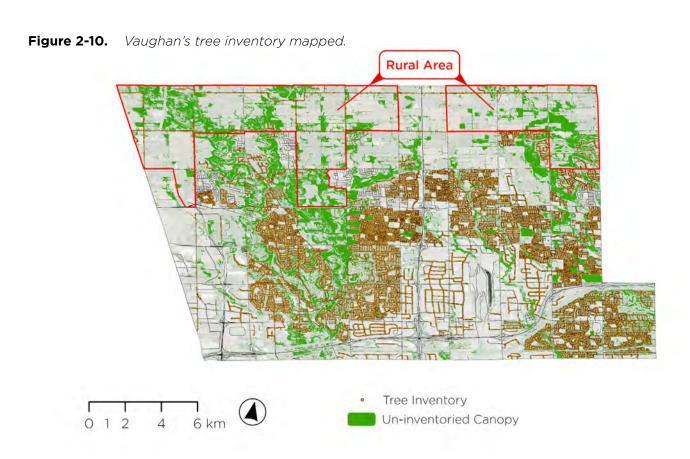
There are limitations to analyses completed using the inventory due to the inventory's age and lack of regular maintenance. Tree condition or other inventory values may not be current. Similarly, age, diameter and tree condition are likely to be out of date.

Tree Condition

The accuracy of condition ratings in Vaughan's inventory is presently uncertain. Ninety-one percent of Vaughan's inventoried trees have a condition rating of either "good" or "fair" at present, and six percent "excellent" (Figure 2-11). All large municipal tree inventories contain some trees in "poor" or worse condition. This finding is likely an indicator that Vaughan's street tree condition values are not accurate. Updated information is needed to quantify the condition of trees in Vaughan's inventory.

Age and Size Diversity

The inventory of Vaughan's street trees does not include specific age measurements, but the diameter at breast height (DBH) can provide a rough estimate of age. While



the relationship between tree diameter and age varies across species and sites, understanding the size and approximate age distribution still provides insights for management.

Figure 2-11 shows that most trees in Vaughan are small or young. In fact, more than 80 percent of street trees in Vaughan have a diameter of less than 30 cm. About four percent of the tree inventory does not have a measured DBH.

This size information, combined with the composition of the inventory (which includes many medium-to-large stature species), indicates a young tree population. Tree planting with development in recent decades is likely the driver of this trend.

While having a high proportion of young trees can support a stable urban forest population over time, an excessively high percentage could signal challenges in

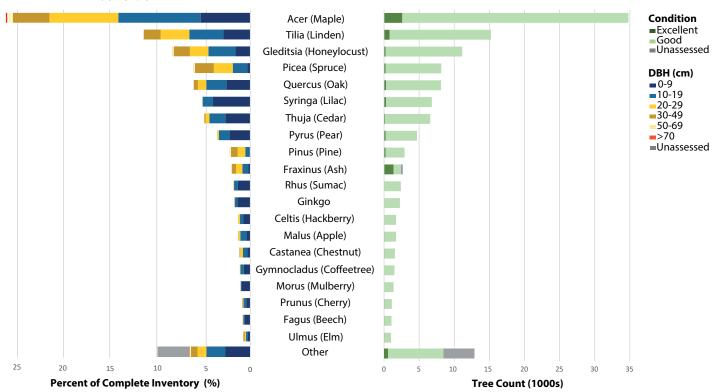
managing the urban forest, including in retaining large, mature trees in the city.

Species Diversity

Nearly 70 percent of Vaughan's trees belong to the seven most populous genera (Figure 2-11). Maple (Acer) alone represents more than 26 percent of the city's tree inventory, followed by linden (Tilia, 12 percent) and honeylocust (Gleditsia triacanthos, 9 percent). Norway maple (Acer platanoides) constitutes more than 10 percent of Vaughan's street trees; ivory silk lilac (Syringa reticulata) and little-leaf linden (Tilia cordata) both exceed five percent.

Figure 2-12 displays Vaughan's street tree diversity using an adaptation of the 'Shannon-Wiener index'9 to measure of relative species abundance within the tree population. Areas of dark purple correspond to high relative species diversity while lighter areas indicate the opposite.

Vaughan's tree inventory by proportion and count of species, diameter classes, and tree **Figure 2-11.** condition.

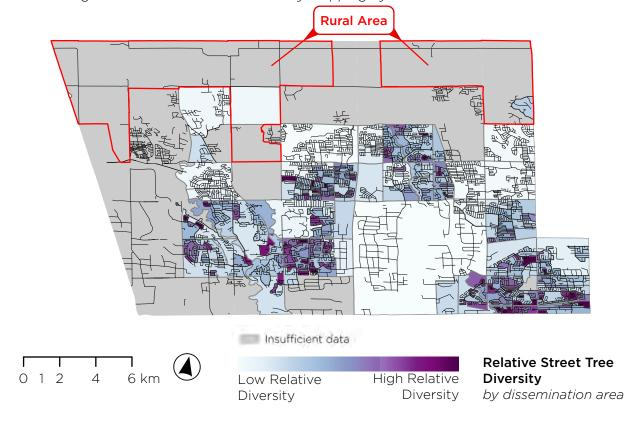


High relative diversity areas tend to be in older subdivisions, where the original trees have been retained and new species have been added over time. In contrast, newer subdivisions and industrial areas tend to have relatively low diversity.

Maintaining urban tree diversity is important as it helps to ensure the resilience of the urban forest against pests and pathogens that target specific tree species. Ontario has experienced several devastating invasive pests and diseases, such as chestnut blight, Dutch elm disease, and Emerald Ash Borer. These experiences underscore the significance of maintaining diversity in urban trees. Asian long-horned beetle is a pest of concern, which attacks various host plants but primarily targets species in the maple genus, which make up over a quarter of Vaughan's tree population. Black knot

infestation of cherry trees has also been prevalent, resulting in the removal of cherry trees on the list of tree planting species in 2012.

Figure 2-12. Vaughan's relative street tree diversity mapping by census DA.

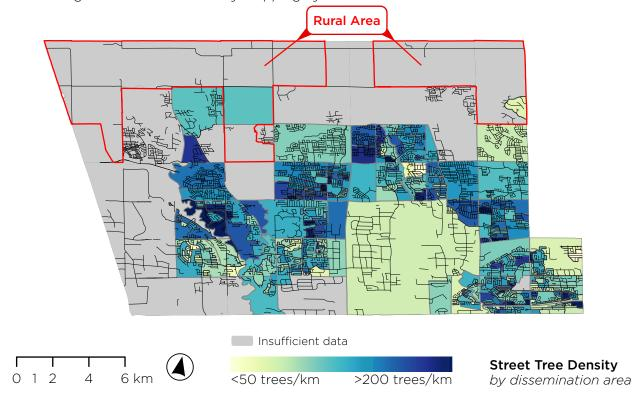


Street Tree Density

Figure 2-13 maps the density of street trees in Vaughan by census DA. Street tree density in Vaughan ranges from less than ten trees per kilometre to more than 200. The city's residential neighbourhoods stand out as having relatively high street tree densities as compared to its commercial and industrial uses.



Figure 2-13. Vaughan's street tree density mapping by census DA.



2.3 Woodland Ecosystems

The City of Vaughan is located in Ontario's Mixedwood Plains ecozone, consisting of the Lake Erie-Lake Ontario ecoregion in the southwestern corner of the province (known as the Carolinian ecoregion) and the transitional Lake Simcoe-Rideau ecoregion between the deciduous Carolinian ecoregion of the south and the coniferous boreal shield ecoregions of the north.¹⁰

Local climate is characterized by an average daily mean summer temperature of 20°C and a winter temperature of -5°C. It experiences four distinct seasons, with annual precipitation averaging 800 mm, with higher precipitation during the spring, summer, and fall compared to winter.

The Mixedwood Plains ecozone is primarily composed of mixed and tolerant hardwood forests, which are some of the most biodiverse in Canada, despite being heavily impacted by human development and habitation. The Carolinian ecoregion, which is the most densely populated in Canada, has mostly second-growth forests that are fragmented by agricultural and urban uses; less than 13 percent of the land is covered by native deciduous woodlands. In contrast, the Lake Simcoe-Rideau ecoregion has deciduous, coniferous, and mixed forests covering 16 percent, 5 percent, and 9 percent of the land, respectively.

The Carolinian ecoregion is a predominantly deciduous forest, and is characterized by species such as sugar and red maple, vellow birch, beech, red oak, hawthorn, and basswood. Remnant Carolinian trees can also be found in isolated pockets, such as butternut, blue ash, sycamore, Shumard Oak, Pawpaw, and cucumber tree.



The Lake Simcoe-Rideau forest is home to transitional forests and communities. containing both character conifers, such as eastern white pine, red pine, white cedar, black spruce, tamarack, and eastern hemlock, as well as hardy deciduous species shared with the Carolinian ecoregion to the south.

Although once abundant in the region, instances of healthy ash, elm, chestnut and butternut have each been significantly reduced over the last century, their scarcity a constant reminder of the challenges the region has faced with invasive forest pests and disease.

Grassland ecosystems occur only in isolated pockets, with species such as big bluestem, little bluestem, sundial lupine, and New Jersey tea. Characteristic fauna in the area include the green heron, eastern kingbird, white-tailed deer, Virginia opossum, Midland painted turtle, yellow perch, and banded killifish. Many of Ontario's species at risk can be found in the Lake Erie-Lake Ontario ecoregion.

Vaughan's Woodlands

The City of Vaughan has around 3,300 ha of woodland canopy, representing 60 percent of the city's total canopy area (Figure 2-14). More than 85 percent of woodland canopy is protected through designations in the City's Official Plan.

The Toronto and Region Conservation Authority currently manages nearly 2,100 ha of woodland within the City, currently sustaining more than 1,000 ha of woodland canopy (Figure 2-15). The top four forest communities make up more than 25 percent of the canopied landcover within the TRCA's landholdings. However, the TRCA has identified some issues in their managed

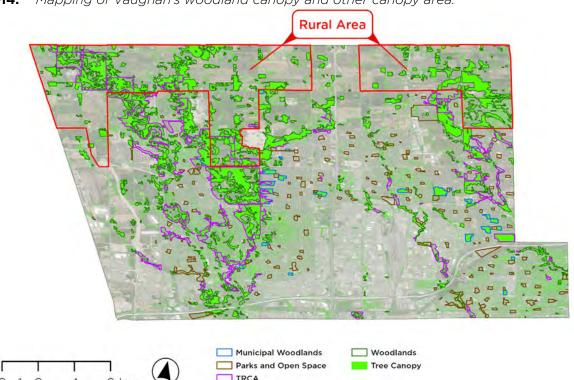


Figure 2-14. Mapping of Vaughan's woodland canopy and other canopy area.

ecosystems, such as the presence of exotics, unauthorized trails, and illegal dumping.

Vaughan's Woodlots

Vaughan has 27 community "woodlots" that are managed by the City. The canopy height information for each woodlot was broken into four height classes, and the number of trees and woodlot canopy area belonging to each of the four canopy classes were plotted (Appendix B). These plots, coupled with historic imagery, provide insight into the structure and history of these woodlots.

The following page depicts the height distributions of four of Vaughan's woodland areas, and historic imagery. The subsequent paragraphs explain how disturbances and management actions may have influenced

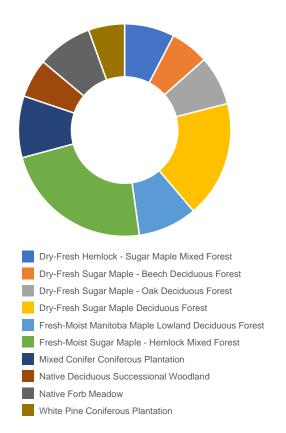


Figure 2-15. Canopy under TRCA ownership by ecosystem type.

woodlot composition and structure through time. Field study would provide more insight into the age and history of these woodlots.

William T. Foster Woods

William T. Foster Woods was agricultural land until 1992 when it was established as a park and handed over to the TRCA for management. TRCA-led efforts have contributed to gradual canopy growth, and the park's canopy-height distribution is consistent with young/pioneer forest growth.

Frank Robson Woodlot

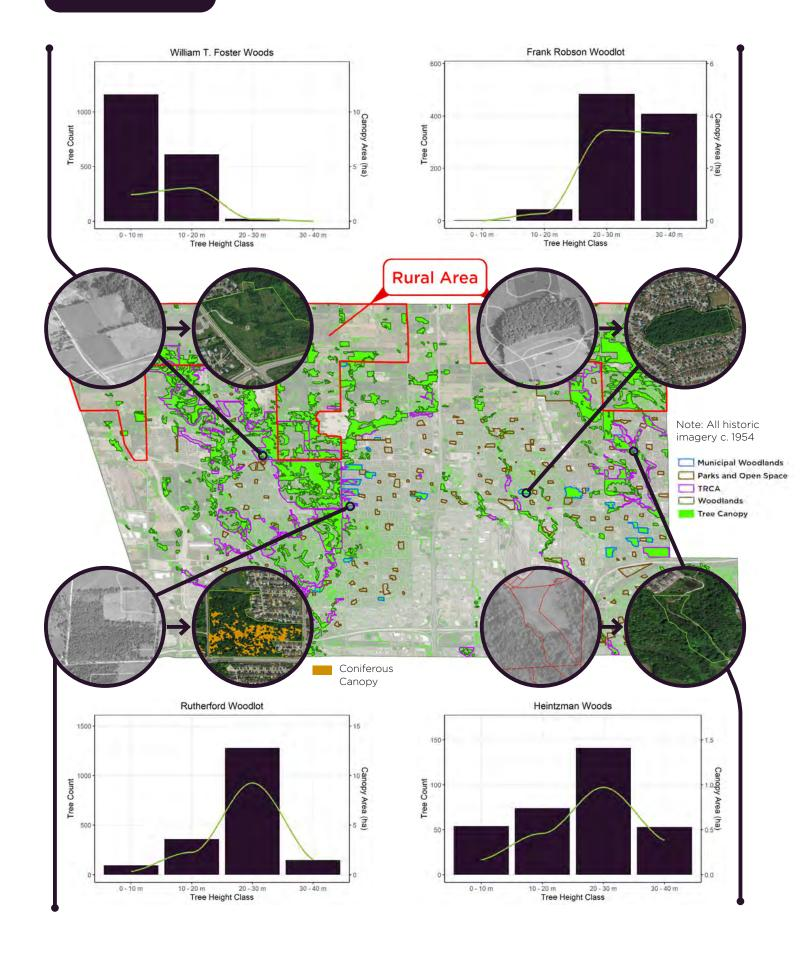
Frank Robson Woodlot has persisted since at least 1954 and shows relatively old forest growth. The woodlot pre-dates the first residential subdivisions nearby.

Rutherford Woodlot

The Rutherford Woodlot has also persisted since at least 1954 and predates nearby residential subdivisions. Rutherford's canopy contains a significant amount of coniferous cover, and has more trees in shorter height classes. A stream runs through the woodlot, which may explain the higher proportion of coniferous canopy versus other woodlots; conifers in the Mixedwood Plains are more common on fresh and moist sites.

Heintzman Woods

The Heintzman Woods have been returning to a secondary forest state since 1954, but show a more uneven stand structure due to repeated human disturbance within different areas of the woodlot.



Part 3. Vaughan's Urban Forestry Program

3.1 Staff

Vaughan's Urban Forestry Group has a compliment of 14 full-time staff (14 FTE) and two part-time workers (1 FTE), including:

One Manager of Urban Forestry, who manages the full range of urban forestry staff and the overall program.

Two Forestry Inspectors who undertake tree inspections, customer service, and development application review.

Three Forestry Coordinators who coordinate staff and aspects of the program.

Six Arborists who undertake scheduled and responsive tree maintenance activities.

Three Forestry Labourers who provide additional labour capacity where arboricultural expertise is not needed.

In 2022, staff time was supplemented by approximately 2,500 contract crew hours. The City is dependent on contract crews in meeting its base service request volumes.

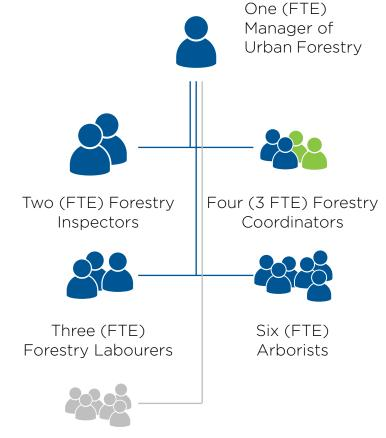
3.2 Key Service Areas

Vaughan's management program encompasses several key service areas:

Tree Pruning, being the removal of tree limbs from public trees for reasons ranging from hazard abatement to sight-line conflicts and clearance issues.

Forestry Permitting and Plan

Review, being the review of 300-400 applications for tree removal a year, review of applications for minor variance, development applications, permits, curb cut applications, internal infrastructure



2,500 Supplemental (Contract) Crew Hours

Figure 3-2. Forestry Group organizational structure.

delivery projects, and tree inspections of new subdivisions prior to municipal assumption.

Emergency and Storm Response, being the process of cleanup and hazard abatement following a major storm or weather event.

Tree Removal, being the removal of public trees for motivations ranging from end of life to infrastructure conflicts.

Tree Planting and Replacement, being the planting of new trees or replacement of trees that were previously removed.

Tree Risk Assessment, refers to the processes in place to monitor, respond to, and mitigate tree risk at an acceptable standard.

Gaps and Exclusions in Service Areas

TRCA Woodlands are managed by the Conservation Authority, and includes more than 2,000 ha of managed woodland area across within the city. It is often not obvious to the public if a woodland is managed by the City or Conservation Authority.

Woodland Inventory and Management is not currently budgeted for and the quality and condition of City-managed woodlands is largely not confirmed.

Regional Roads: Vaughan Forestry is not presently responsible for the management of any assets owned by the Region of York. This includes tree maintenance, planting, and removal along any of the regional roads within the municipality.

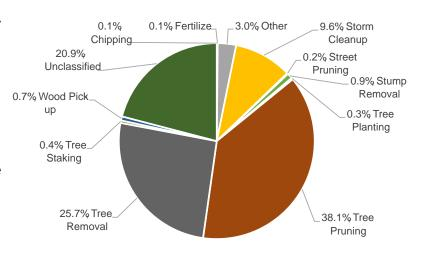
Inventory Management: While an operational aspect in many forest management programs, maintenance of the City's tree inventory in Vaughan does not occur.

3.3 Service Requests

In 2022, Forestry received over 5,100 service requests, with the majority related to tree pruning (38 percent), tree removal (over 25 percent), and storm cleanup (10 percent). More than 20 percent of service requests were not assigned a service class (Figure 3-3).

At present, the City of Vaughan meets a lead time of approximately 24 weeks from the time of inspection to the resolution of the work order. Storm events, such as the May 2022 derecho, can contribute to a swell of service requests that further extends service lead times, often pushing request resolution as far as 30 weeks back, on average, from date of inspection.

Figure 3-3. Forestry work orders by classification.



3.4 Budget

In 2022, Vaughan's Forestry Group operated on a total operating budget of just over \$1.7 million dollars. Expenses amounted to just under \$2.3 million, and revenues and transfers just over \$500,000 (Figure 3-4). Sixty-one percent of the City's operating expenses were staff wages and labour costs. Twenty-three percent were paid out to contract crews and labour. Remaining expenses were associated with materials, supplies, and administrative expenditures.

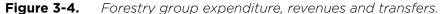
Forestry is currently dependent on contract labour support to meet maintenance demands from service requests.

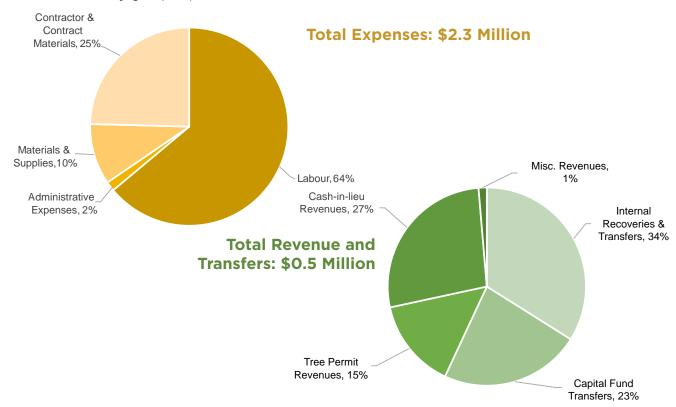
In terms of revenues and transfers in 2022, 34 percent were internal recoveries and transfers, and an additional 23 percent were capital fund transfers. Tree permit revenues made up approximately 15 percent of operating revenues, and associated cashin-lieu proceeds made up an additional 27 percent.

3.5 Key Challenges

Resourcina

Program resourcing is the budget and staff resources available to support the maintenance, protection, management and growth of the city's urban forest. An urban forest management program can only be as effective as capacity permits. Like all modern cities. Vaughan actively invests in its urban forest, and as such makes decisions on program elements which are supported, or which are not, based on the level of funding made available. Every decision to resource or not resource an aspect of an urban forest management program has impact on the City's ability to optimize the management of the urban forest toward greater community benefit.





At present, Vaughan's urban forest management program is almost exclusively reactive. Reactive programs tend to be less efficient in managing the urban forest because issues are only addressed when they become known to staff. Proactive programs, on the other hand, enhance urban forest outcomes by providing a regular maintenance regimen for all intensively managed trees, thereby reducing the frequency of preventable tree health issues and resolving problems before the trees reach a state of irreversible decline.

Pests. Disease and Invasives

In urban areas, insects, diseases, and invasive flora and fauna pose significant threats to the health of trees. Addressing these issues requires a considerable amount of the City's resources, including budgets and staff time. For instance, the Emerald Ash Borer (EAB) led to the removal of almost 9,000 public ash trees in Vaughan since its arrival in 2008, but Vaughan's EAB response has now officially ended. However, other pests and diseases continue to pose a threat to the urban forest.

Some of the current pest and disease threats to Vaughan's urban forest include the Asian long-horned beetle, oak wilt, spongy moth, hemlock woolly adelgid, and beech bark disease. Climate change has made the life cycles of insect pests faster, increasing their rate of development, reproduction, and overwinter survival. Moreover, environmental stressors can leave trees more vulnerable to pest infestations and diseases. For example, oak wilt is often transmitted through insect vectors that target stressed host plants.

Maintaining a diverse urban forest in terms of species composition is one of the most robust, passive forms of pest management. Forest pests and disease tend to have varied degrees of preference



Figure 3-5. Small sampling of current exotic pests and disease of concern to Ontario. From left-to-right: EAB, hemlock woolly adelgid, Asian long-horned beetle (ALB), spongy moth (formerly gypsy moth), picnic beetle (not itself invasive, but a common vector for oak wilt), spotted lanternfly, and beech bark disease.

toward specific species, genera, or families of plant. Higher urban forest diversity reduces the likelihood of a single pest negatively impacting large swaths of the city's trees, and can also work to reduce the spread of pests by making host plants less abundant in the urban landscape. However, diversification of Vaughan's urban forest is limited by the range of species that tolerate urban environments, and by the species that are commercially available for purchase. In woodlands, species diversity is also limited to ecologically appropriate native species.

Climate Change

A changing climate poses a significant risk to Vaughan's urban forest. Long-term changes in growing season temperature and precipitation may impact the range of species suitable for planting in the city. or could support conditions which could change the range or local life-cycle of forest pests and disease. Extreme weather will bring its own management challenges. Significant storm events will introduce greater tree risk, and can result in months of clean up when they occur, draining program capacity. The May 21, 2022 derecho storm saw 1,000 service calls and cleanup required in 800 locations across Vaughan. Recurring and intense drought can contribute to tree stress and decline, and can make trees more susceptible to other sources of stress.

Proactive maintenance, including tree pruning and a structural young tree program can improve urban forest resilience to extreme weather, reducing the operational burden of response while promoting climate adaptation and mitigation. Healthy and wellmanaged trees will be stronger, less likely to be damaged by winds, less susceptible to secondary sources of stress, and provide essential benefits for public safety and climate adaptation.

The urban forest also itself provides adaptation and mitigation services^{11,12}. Services such as stormwater absorption and urban heat island reduction can help manage some of the more severe impacts of climate change, while services such as carbon sequestration and energy reduction actively reduce the emissions originating from the City of Vaughan and the activities taking place within it.

Data and Monitoring

Vaughan is committed to maintaining high standards for public data, as evidenced by its recent receipt of three International Organization of Standardization (ISO) certifications from the World Council on City Data (WCCD). These certifications include a Platinum ISO 37120 certification for both 2020 and 2021, as well as the ISO 37122 Early Adopter Smart Cities certification. The WCCD is a global leader in standardized

FUTURE CLIMATE WILL BE...



WARMER

- Warmer average temperatures
- More hot days (above 30 °C)
- Milder winters
- More frequent and longer heat waves
- Longer, warmer growing seasons



WETTER

- Increased annual precipitation, especially in the winter
- Increased frequency of heavy precipitation events



WILDER

- Potential changes in frequency and intensity of extreme weather
- More freezing rain, hail
- More high wind gusts

THIS IS LIKELY TO LEAD TO ...



MORE ISSUES WITH PESTS AND INVASIVE SPECIES

Pests may reproduce more rapidly and more often.



MORE EXTREME WEATHER EVENTS

Heat, extreme precipitation, flooding, ice storms or other events may happen more often.

data that helps create smart, sustainable, resilient, and prosperous cities. Achieving Platinum certification is a significant accomplishment, as it represents the highest level of certification offered by the WCCD¹³.

Urban forest inventory datasets are crucial for evidence-based decision-making in urban forestry. A comprehensive street tree inventory is essential for scheduling proactive pruning, watering, and monitoring cycles, managing risk, and analyzing changes in the urban forest over time. Field plots in woodland areas provide valuable insights into long-term stand development. mortality, and recruitment, particularly given the effects of climate change.

Vaughan's street tree inventory last underwent a comprehensive update in 2016 and has not been maintained since. Additionally, the City does not have a formalized woodland monitoring program. Without current inventory and monitoring records to support proactive management and urban forest planning, the City cannot shift to a proactive management paradigm and will be unable to optimize the quality and life-cycles of its urban forest assets, nor to proactively manage tree risk.

Development Standards

In the 1970s, Vaughan was a community of only 15,000 people. 14 However, over the past 50 years, the population has grown to over 320.000 residents, with millions of visitors each year. Most of this growth has been characterized by low-density, suburban built forms, similar to other Ontario communities that experienced a housing boom.

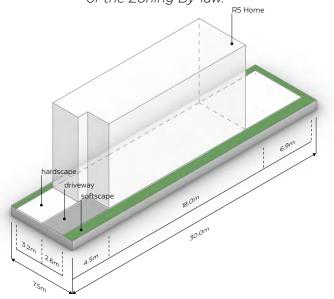
Moving forward, the development of intensification centres such as the Vaughan Metropolitan Centre (VMC) will consist of both intensification and greenfield development, both of which pose challenges for integrating the urban forest.



Intensification creates competition between trees and other critical infrastructure in limited public space, while greenfield development on small lots with minimal setbacks leaves little room for trees on both public and private property (Figure 3-1).

The core challenge in supporting continued growth is finding a balance between preserving or creating green space while accommodating higher-density development and affordable housing. While there is no single solution, the City must carefully consider the trade-offs in allowing developments that do not support the retention or replanting of trees that will be large at maturity. Once trees, or the space for them, are gone, it becomes expensive and difficult to reintroduce them.

Figure 3-1. Hypothetical built form of a lowdensity development within the City's R5 Zone aligned with the requirements of the Zoning By-law.



R5 Home

Hypothetical as-of-right built form.

Driveway Area: 14.5m² // 6% Hardscape Area: 53.3m² // 24% Softscape Area: 57.4m² // 25% Building Footprint: 99.5m² // 45%



Encroachment and Enforcement

Vaughan's street trees and city-owned public woodlands are municipal assets. When private uses encroach upon cityowned land, it can threaten or complicate the maintenance of these assets. Typically, encroachment on public trees falls into one of two categories: encroachment into boulevards or encroachment into woodland areas.

In Vaughan, encroachment into woodland areas commonly takes the form of unauthorized trails or the unauthorized expansion of private uses, such as yards, into public woodlands. Encroachment into woodlands can harm the natural qualities of the ecosystem and reduce the community benefits that are generated by natural ecosystems. Additionally, it can set a negative precedent that neighbouring landowners may use to guide their own landscaping decisions.

Similar to other cities, Vaughan permits some types of encroachment into the boulevard space adjacent to private properties. However, according to the City's Encroachment By-law (034-2017), encroachment that interferes with City operations or modifies or interferes with City infrastructure, including trees, is prohibited.

Some types of boulevard alterations. such as excessive mulching, hardscaping, constructing deep planters, and using semipermeable membranes over trees and roots. can harm tree health and reduce the lifespan of boulevard trees. Additionally, hardscaping can make it difficult for the City to replace trees without damaging the residentinstalled hardscape.

The City has various mechanisms in place to address encroachment issues, depending on the specific circumstances. However, it is preferred that private landowners adhere

to the City's policies and regulations on authorized forms of encroachment.

If you are unsure of the legal limit of your property line, please contact the City before starting any work.



hat Constitutes Encroachment?

Encroachment is any unauthorized incursion of private use into a public land or use. As it relates to the City's public trees and woodlands, encroachment most commonly takes place in boulevard spaces, and often takes the form of hardscaping and/or planters around trees, which can significantly reduce a tree's expected service life.



Part 4. Regulatory Context

The City of Vaughan's management of its urban forests is subject to a variety of legislation, regulations, policies, standards, and guidelines. (Figure 4-1). This section provides a primer on the legislative and regulatory materials that apply within the city.

Term of Council Service Excellence Strategic Plan (2022-2026)

The Strategic Plan outlines the City's vision, mission, and values, as well as strategic key activities for the coming term of council. Environmental sustainability is a priority in

the current strategic plan, with an emphasis on improving the stewardship of green infrastructure, supporting sustainability initiatives, and investing in climate resilience.

Guiding Policy and Plans

Planning policy establishes the broad types of use and activities that can be governed through specific regulations and standards, such as by-laws. Ontario's policy framework for urban development and intensification broadly allows for a growing population while protecting the province's critical

Figure 4-1. While Vaughan's urban forest spans a range of land uses, this document is scoped around the City's forested parks and intensively managed street trees.



environmental features, rural landscapes, and agri-food networks.

High-level policy direction is provided by documents such as the Provincial Policy Statement, Growth Plan for the Greater Golden Horseshoe, Oak Ridges Moraine Conservation Plan, and Greenbelt Plan. which are built on by the York Regional Official Plan and the City of Vaughan Official Plan.

The York Regional Official Plan addresses important matters, including provincially mandated growth, regional priorities, key opportunities and challenges, and places particular emphasis on forest protection and enhancement. This includes:

- Increasing woodland cover to 25 percent of York Region's total land area (3.4.25), and canopy cover to 40 percent (3.4.26):
- Policy requiring local municipalities to develop an Urban Forest Management Plan, together with York Region, which may include additional local woodlands for protection (3.4.29):
- Policy requiring local municipal official plans to include appropriate policies to prepare and enact tree-cutting by-laws in accordance with provisions in the Municipal Act (3.4.34);
- Policies requiring the development of a woodland compensation plan for the removal of woodlands not deemed significant (3.4.32);
- Integration with provincial mapping and policy; (3.4.4) and
- Several other policy outcomes related to a sustainable natural environment.

The City of Vaughan Official Plan sets out the City's vision and growth direction until 2031, with policies related to land use, transportation, infrastructure, environment, urban design, and community services. The urban forest's ecological, climate, and social values are recognized in the plan, with policies aimed at managing and enhancing this resource. Policies that are most relevant to urban forest management include:

- Requiring an urban forest inventory and forest management plan for forest resources in urban areas (3.3.3.5):
- Responding to climate change by growing the urban forest and undertaking carbon sequestration and storage audits to reduce "air emissions"/ greenhouse gas emissions (3.7.1.2);
- Improving the public realm through provision of street trees and landscaping (9.1.1.2);
- Providing a high-quality network of connected public green spaces, and a network of natural areas (9.1.1.7):
- Policies to establish urban greening targets (e.g., urban forest canopy) for Vaughan Metropolitan Centre and key development areas, streetscape improvement, and tree planting details in site plan control processes (10.1.1.4).

Associated Plans, Policies and Guidelines

The management of urban forests in the City of Vaughan is influenced by a substantial collection of plans, policies, and guidelines. These documents typically implement guiding policy documents like the Official Plan. Several of these documents and their relation to urban trees are outlined below.

The Asset Management Plan (Urban Forestry) aims to provide a financial and technical roadmap for managing the City's urban forest assets. This includes street

trees, park trees, woodlots, and open spaces. The recommendations cover tree/asset inventory, health condition assessments. maintenance approaches, levels of service frameworks, risk assessments, funding models, and training, communication, and knowledge sharing.

Green Directions Vaughan (GDV) was first approved by Council in 2009 as the City's community sustainability plan. It guides the community to a more sustainable future by addressing environmental, cultural, and economic values. In 2009, an updated GDV was adopted by Council and describes the City's environmental priorities and outlines a new set of sustainability actions. Actions specific to the urban forest and trees are focused on stormwater management (as part of infrastructure), provision of greenspace to support a growing population, and streetscape improvement. The City also approved a list of indicators to track progress on the implementation, which include greenspace and urban tree canopy.

The York Region Climate Change Action **Plan** charts a path for reduced emissions and prepares for York Region's future climate. The plan identifies goals and actions to achieve reduced emissions as well as to withstand and respond to current and future climate change impacts. Although the urban forest is not specifically mentioned, the Action Plan suggests actions to assess the vulnerability and ecosystem services of natural systems to inform adaptive planning.

Implementing By-laws and Policies

Several other implementing By-laws and standards influence urban forest management and are summarized below.

Zoning By-law: establishes minimum standards for landscape buffers. lot coverage, landscaped areas and building setbacks, which are major determinants of tree retention and replacement. Outstanding appeals mean the City is assessing new development applications on the basis of



conformity with two zoning By-laws (Bylaw 1-88, as amended and 001-2021, as amended).

City of Vaughan Tree Protection By-law (052-2018): applies to the City's urban area (with some exceptions) and includes provisions for public and private tree protection (>20 cm diameter breast height), replacement, and maintenance on public and private property. When a property owner wants to cut a tree, or a smallerscale development is planned (e.g., building permits, pools, accessory buildings etc.) the private tree By-law applies, and a permit is required.

Site Plan Control By-law (123-2013):

allows the City to evaluate the designs of buildings and sites, access, and landscaping (e.g., tree/vegetation size and type) prior

to development approval to ensure new development design is appropriate and safe. Encroachment By-law (034-2017): outlines rules to prevent any landscaping, vegetation, and natural or man-made objects from being located on the public boulevard or City parks or open spaces, prior to obtaining an encroachment permit. The By-law also applies to foliage extending into a Sight Triangle to be trimmed back to the property line, which may have implications to the planting and management decisions of private trees.

Tree Protection Protocol: identifies the procedure and standards required by the City to protect public and private trees through other development review processes, as enabled through provincial planning legislation. The protection protocol provides directions on evaluating



the impacts of development on trees, assessing tree permit applications, and tree preservation and management practices.

Sustainability Metrics Program: offers a set of tools to evaluate the sustainability performance of development proposals and encourage builders/developers to achieve a minimum level of performance. Metrics and requirements are set for urban tree canopy and shaded walkways/sidewalks. conservation of healthy mature trees on development sites, soil quantity and quality for new trees, and planting of native plants (trees, shrubs, etc.) to support pollinators.

York Region Forest Conservation By-law:

generally requires a permit for tree removal in woodlands and woodlots throughout the Region. Some activities/removals are exempt. The By-law does provide criteria for the sizes and tree densities that constitute a woodland or woodlot as used in the By-law. The Forest Conservation By-law does not protect individual trees outside woodland or woodlot features.

York Region Construction Design Guidelines and Standards: are a series of documents that provides guidance on street designs, including specific guidelines on street trees and horticultural design, such as tree species selection and soil requirement.

Ontario Regulation 166/06: enables the Toronto and Region Conservation Authority to regulate work within valley and stream corridors, wetlands and associated areas. and the Lake Ontario waterfront. Projects are required to obtain a permit prior to development and establish an inventory of tree species with over 10 cm DBH within the proposed development area.

Ontario Regulation 588/17: sets out requirements for municipal asset management planning to help municipalities better understand their infrastructure needs and inform infrastructure planning and investment decisions. In compliance with O.Reg 588/17, the City integrated some urban forest asset classes into its asset management planning process for the first time in 2023.

Recent Regulatory Changes of Note

Recent changes to the Planning Act and associated provincial policy, such as those under Bill 109, Bill 108, Bill 23, and more recently, Bill 97, have both significantly impacted planning and land use paradigms within the Province and have influenced the powers of municipalities, conservation authorities and upper-tier municipalities in regulating development processes. These changes have broadly impacted the amounts of land the City can require as parkland through new development, increased as-of-right density associated with certain types of use, have exempted some applications from the site plan approval processes and others from requirements for landscaping plans. Numerous significant changes to Provincial planning policy has have been brought into force; these are said to provide greater flexibility in the planning process at the local level. The implications of these moves to urban forest management are yet unclear. In response to the planning landscape in flux, the City will need new policies and regulations in place to continue to ensure the protection of and consideration for natural features in development processes.

Part 5. Peer City Comparison

Benchmarking Vaughan against other municipalities that share geographic. economic, social, and/or demographic similarities to the city helps to generate insights into how the City's program compares to that of its peers. In Table 5-1, Vaughan has been compared to six peer communities, five of which are located in south-central Ontario and share similarities to Vaughan in terms of: population, density. land area, and/or woodland communities.

The comparison is divided into four themes of urban forest management: planning, planting, management, and protection.

The information in Table 5-1 was compiled through a review of publicly accessible materials from the six peer communities. These materials included urban forest management reports, tree policy documents, tree protection by-laws, corporate budgets and municipal websites.

Table 5-1. City of Vaughan peer city comparison.

	Vaughan	Surrey	Oakville	Hamilton	Brampton	Burlington	London
Population (2021)	323,103	568,322	213,759	569,353	656,480	186,948	422,324
Pop density (people per km²)	1,186	1,798	1,538	509	2,469	1,004	1,004
Land area (km²)	272	316	139	1,118	266	186	420
			PLA	AN			
Canopy Cover (Year)	20% (2019)	32% (2014)	28% (2015)	21% (2018)	18% (2015)	30% (2018)	24% (2015)
No. Inventoried Public Trees	130,000	104,000	170,000	420,000	NA	71,000	135,000
ISA-Certified Arborists On Staff?	Yes	Yes	Yes	Yes	Yes	Yes	Yes
Operational Budget (\$ millions)	\$1.7	\$4.8	\$4.3	\$15.1 (Forestry & Hort.)	\$30.9 (Parks Maint. & Forestry)	\$3.7	\$15.8
Capital Tree Planting Budget (\$ 000's thousands)	\$1,000	Not reported	\$800	\$100	\$2,700	\$800	\$225
Approximate \$/ resident toward operating budget	\$5.38	\$8.45	\$20.11	\$26.52	\$47.06	\$19.78	\$37.41
PLANTING PLANTING							
Annual new public trees (Year)	2,000	4,475	Not reported	13,793 (2020)	±5,000-7,000 (Annually)	1,650 (2020)	±5,000 (Annually)
Regular woodland restoration/ planting events	No	Yes	Yes	No	No	No	Yes

	Vaughan	Surrey	Oakville	Hamilton	Brampton	Burlington	London	
MANAGE								
Street Tree inventory Completeness	Out of Date	Current	Current	Current	Update Underway	Current	Current	
Pruning Target	Reactive (22-Year)	5-Year	10-Year	7-Year	5 to 7-Year	7-Year	10-Year	
Management Strategy/Plan	In Dev.	Yes	Yes	Yes	Yes	Yes	Yes	
Formal Woodland Monitoring/ Management Program	No	No	Yes	No	No	No	Yes	
			PRO1	ECT				
Public Tree By- law	Yes	Yes	Yes	Public Trees Only	Yes	Yes	Yes	
Private Tree By- law	20cm DBH	20cm DBH	15cm DBH	None.	30cm DBH	20cm DBH	50cm DBH	
Tree Protection Guidelines Document	Yes	No	No	Yes	No	No	No	
Significant/ Heritage Tree clause	No	Yes	No		No	Yes	No	
PARTNER								
Formalized urban forest stewardship program(s) backed by municipal resources	No	Yes	Yes	No	Yes	No	Yes	
Opportunities for citizen science/monitoring	No	Third-party	Yes	No	No	No	No	
Reconciliation approach in parks and land management approach in parks and land management	Informal	Informal	Informal	Informal	Informal	Informal	Informal	

Part 6. Program Report Card



Vaughan's urban forestry program has been evaluated within an urban forest sustainability framework first proposed by Clark and Matheny (1998)¹⁵ and then updated by Leff in 2016.16 These frameworks define a set of performance indicators which work to establish the current and optimal

state of different element urban forest programs.


The criteria have been adapted to reflect local contexts. A full description of the criteria and indicators can be found under Appendix A.

PLAN				
Awareness of the urban forest as a community resource Relative tree canopy cover Clear and defensible urban forest canopy assessment and goals Interdepartmental and municipal agency cooperation in urban forest strategy implementation Municipality-wide urban forest management plan Municipal natural asset management Municipal biodiversity or woodland management strategy Municipal urban forestry program capacity Urban forest funding to implement a strategy	0			0 0 0 0 0 0
PARTNER				
Citizen involvement and neighbourhood action Involvement of large private land and institutional land holders Urban forest research Regional collaboration	0			
PROTECT				
Policy/regulations regulating the protection and replacement of private and City trees Policy/regulations for sensitive ecosystems, soils, or permeability through private development Internal protocols guide City tree or sensitive ecosystem protection ————————————————————————————————————	0	0	• • • • • • • • • • • • • • • • • • •	
GROW				
City tree planting and replacement program design, planning and implementation Development requirements to plant trees on private land Streetscape and servicing specifications and standards for planting trees — Equity in planting program delivery Forest restoration and native species planting Selection and procurement of stock Ecosystem services targeted in tree planting projects and landscaping		0	0 0 0	
MANAGE				
Tree inventory Natural areas inventory Maintenance of intensively managed trees Publicly owned tree species condition assessment Tree risk management Emergency response planning Pest and Disease management Species diversity Age diversity (size class distribution) Species suitability				
Waste biomass utilization Knowledge of trees on private property				

Next Steps

The Urban Forest Report Card is a performance baseline that can be re-assessed each time a new State of the Urban Forest Report is prepared. Recommendations considered for the Vaughan's Urban Forest Management Plan will aim to shift the City's urban forest management program towards good and optimal ratings.

This Report comes at the end of the first round of engagement on the UFMP. A second round of engagement is set to take place in June 2023, and will provide an opportunity for residents and the public an additional opportunity to engage on the UFMP and WMS project. Visit https://haveyoursay.vaughan.ca/urbanforest for the latest information.



Part 7. References

- 1 Statistics Canada. 2023. (table). Census Profile. 2021 Census of Population. Statistics Canada Catalogue no. 98-316-X2021001. Ottawa. Released March 29, 2023.
- 2 MacGregor-Fors, I., Escobar, F., Rueda-Hernández, R., Avendaño-Reyes, S., Baena, M. L., Bandala, V. M., Chacón-Zapata, S., Guillén-Servent, A., González-García, F., & Lorea-Hernández, F. (2016). City "green" contributions: The role of urban greenspaces as reservoirs for biodiversity. Forests, 7(7), 146.
- 3 Nowak, D. J., Greenfield, E. J., Hoehn, R. E., & Lapoint, E. (2013). Carbon storage and sequestration by trees in urban and community areas of the United States. Environmental Pollution, 178, 229-236. https://doi.org/10.1016/j.envpol.2013.03.019
- 4 Hamada, S., & Ohta, T. (2010). Seasonal variations in the cooling effect of urban green areas on surrounding urban areas. Urban Forestry & Urban Greening, 9(1), 15-24.
- 5 Mayor Bevilacqua & Members of Council. (2019). The City of Vaughan Climate Emergency Declaration (Council Communication No. 23; p. 2). City of Vaughan. https://www.vaughan.ca/sites/default/ files/COV%20Climate%20Emergency%20 Declaration%20Jun-4-2019.pdf?fileverison=1682720718535
- 6 York Region. (2021). State of the Forest May 2021 (p. 16) [Tech. Rep.]. Region of York.
- 7 Statistics Canada. (2016, November 16). 2016 Census of Population Dictionary: DA [Government]. Statistics Canada. https://www12.statcan.gc.ca/censusrecensement/2016/ref/dict/geo021-eng.cfm
- 8 City of Vaughan. (2020). City of Vaughan Official Plan (2010): Office of Consolidation (p. 334) [Official Plan]. City of Vaughan. https://www.vaughan.ca/sites/default/files/ VOP%20Volume%201%20-%20OPA%20 15%20Correction%20%2528July%204%20 2022%2529.pdf?file-verison=1682621718783

- 9 Shannon, C. E. (1948). A Mathematical Theory of Communication. Bell System Technical Journal, 27(3), 379-423. https://doi. org/10.1002/j.1538-7305.1948.tb01338.x
- 10 Wester M. C., Henson B. L., Crins W. J., Uhlig, P. W. C., Gray, P. A. The Ecosystems of Ontario, Part 2: Ecodistricts. Peterborough, ON: Ontario Ministry of Natural Resources and Forestry, Science and Research Branch; 2018 p. 474. Report No.: TR-26. Available from: https://files.ontario.ca.
- 11 Brandt, Leslie A., Gary R. Johnson, Eric A. North, Jack Faje, and Annamarie Rutledge. 'Vulnerability of Street Trees in Upper Midwest Cities to Climate Change'. Front. Ecol. Evol. 9 (September 2021): 721831. https://doi.org/10.3389/fevo.2021.721831.
- 12 Nowak, D. J., Greenfield, E. J., Hoehn, R. E., and Lapoint, E. "Carbon Storage and Sequestration by Trees in Urban and Community Areas of the United States." Environmental Pollution 178 (July 2013): 229-36. https://doi.org/10.1016/j. envpol.2013.03.019.
- 13 WCCD. 'Vaughan Achieves Platinum and Smart Cities Early Adopter Certifications from the World Council on City Data'. World Council on City Data, September 2022. https://news.dataforcities.org/2022/09/ vaughan-achieves-platinum-and-smart.html.
- Statistics Canada. 2023. (table). Census 14 Profile. 1971 Census of Population. Statistics Canada Catalogue no. CS92-706/1971-PDF. Ottawa. Released 1974.
- 15 Clark, J., & Matheny, N. (1998). A Model of Urban Forest Sustainability: Application to Cities in the United States. Arboriculture & Urban Forestry, 24(2), 112-120. https://doi. org/10.48044/jauf.1998.014
- Leff, M. (2016). The sustainable urban forest: 16 A step-by-step approach (p. 109) [Frwk]. U.S. Department of Agriculture, Forest Service, Northern Research Station, Philadelphia Urbn Field Station.

0

Part 8. Appendices

Appendix A: Urban Forestry 'Report Card'

The criteria and indicators table is based on the following sources:

- Davey Institute / USDA Forest Service: The Sustainable Urban Forest a Step-by-Step Approach (2016). Available online at www.itreetools.org/resources/content/Sustainable_Urban_Forest_Guide_14Nov2016.pdf
- Barron, S., Sheppard, S.R.J. and P.M. Condon: Urban Forest Indicators for Planning and Designing Future Forests (2016). Available online at: www.mdpi.com/1999-4907/7/9/208/htm
- Kenney, W.A., van Wassenaer, P.J.E. and A.L. Satel: Criteria and Indicators for Strategic Urban Forest Planning and Management (2011). Available online at: https://joa.isa-arbor.com/article_detail.asp?JournalID=1&VolumeID=37&IssueID=3&ArticleID=3192
- Clark, J.R., Matheny, N.P., Cross, G. and V. Wake: A model of Urban Forest Sustainability (1997). Available online at: fufc.org/soap/clark_sustainability_model.pdf

The Sustainable Forestry Initiative has released a draft of its upcoming certification standard for urban forests. Once adopted, this standard is expected to become widely adopted in North America and may be useful for future comparison or progress reporting:

• Sustainable Forestry Initiative: SFI Urban and Community Forest Sustainability Standard (2021). Available online at: https://www.forests.org/wp-content/uploads/SFI-Urban-and-Community-Forest-Sustainability-Standard-%E2%80%93-November-1-2021. pdf

Clear and defensible Urban forest urban forest cancely policy and practice goals are not defensible urban forest cancely policy and practice goals are not comprehensive goals municipality. Interceporation and several processor and municipal goals municipality wilde and at the goals municipality accumate and limited or not are goals informed by accumate and limited or not assessment of existing and potential canopy covering and goals for municipal goals municipal to departments and processor assessment of existing and protected and finited or not all relevant processor and conflicting an	ciactial tacmassasy	Ohiootivo		Indicators for Urban Forestry Performance	Forestry Performance	
and defensible Urban forest Forest canopy policy and practice goals. Forest canopy policy and practice goals. Forest canopy canopartice shrive by accurate, high-resolution assessment or or point-based or no repaint-based or no repaint-based or no repaint-based sampling of canopy urban free Canopy wide and at the neighbourhood or land use goals municipality by accurate, high-resolution assessments of existing and potential canopy cover. Ensure all relevant process of the partments and and conflicting among departments and apparencies cooperation agencies cooperation reast strategy related to urban forest urban forest urban forest management plan for public and property. Develop and process for the leading to potential conflicts and/or agencies and urban forest management plan for public and property. No plan Ensure all relevant canopy cover. Little cooperation and conflicting among departments and/or agencies and and urban forest trees. Common goals but Municipal limited or no goal setting. Common goals but Municipal limited or no goal setting. Common goals but Municipal limited or no goal setting. Common goals but Municipal and conflicting among departments and/or agencies and and urban forest trees. Develop and urban forest management plan for public and property. No plan Ensure all relevant and conflicting among departments and conflicts and conflict			Poor	Fair	Good	Optimal
forest canopy sment and is driven by comprehensive goals municipality- wide and at the comprehensive goals municipality- wide and at the goals municipality- wide and at the neighbourhood or land use goals municipal by accurate, high-resolution assessments of existing and potential canopy cover. Common goals but high-resolution assessments of existing and potential canopy cover. Common goals but high-resolution assessments of existing and potential canopy cover. Common goals but high-resolution assessments of existing and potential canopy cover. Common goals but high-resolution assessments of existing and potential canopy cover. Common goals but limited cooperation appendies and poportunities. Common goals but limited cooperation and/or agencies and and/or agencies and poportunities. Develop and urban forest management plan for public and private property. No plan. Existing plan limited in scope and implementation. Existing plan portunitied in scope and poportunities and/or agencies and/or agencies and/or agencies and/or agencies and/or agencies and and areach out to poor outcomes for trees. Existing plan limited or no goal setting. Common goals but limited cooperation and/or agencies and/or agencies and and areach out to poor outcomes for trees. Existing plan limited or no goal setting. Common goals but departments and/or agencies and or agencies potential conflicts and/or agencies and/or agencies and or agencies potential conflicts and/or agencies and or agencies potential conflicts and or agencies potential conflicts and or agencies potential conflicts and/or agencies and or agencies potential conflicts and or agencies and or agencies potential conflicts and or agencies potential conflicts and or agencies and or agencies and or agencies potential conflicts and or agencies potential conflicts and or agencies and or agencie	Clear and defensible	Urban forest	No assessment or	Low-resolution and/	Complete, detailed,	The City has a
sment and comprehensive goals municipality- wide and at the neighbourhood or land use scale informed by accurate, high-resolution assessment working and potential canopy cover. Ensure all relevant unicipal and conflicting and conflicting and potential to or existing and potential to or existe to advance goals to related to urban forest urban forest urban forest urban for public and private property. Develop and trees. No plan, Develop and for public and private property. Develop and private property. Samility- and limited or no goals but departments affected agencies occupants and and conflicting among departments affected agencies often leading to poor outcomes for trees. Develop and trees. No plan, Imited cooperation and limited or no goals but departments affected agencies operate and and urban forest implement a management plan informal but regular passis. Existing plan information and implemented for publicly owned forest resources, and private property. No plan, Imited cooperation and limited or no goals but departments affected agencies occupants and and urban forest implementation. Recent comprehensive property. Develop and private property. No plan, Imited on no goals but departments affected agencies occupants among departments affected agencies occupants and and urban forest potential conflicts and and private property. Recent for publicly owned forest resources, including trees managed intensively or individually) (or individually) (or individually) (or individually) areas).	urban forest canopy	policy and practice	goals.	or point-based	and spatially explicit,	complete, detailed,
goals municipality- wide and at the neighbourhood or land use or existing and potential canopy cover. Ensure all relevant agencies cooperate to advance goals to related to urban forest management plan for public and private property. Develop and private propertity and immited on population private propertity and immited	goals	comprehensive		cover using aerial	Urban Tree Canopy	high-resolution
neighbourhood or land use scale informed by accurate, high-resolution assessments of existing and potential canopy cover. Ensure all relevant municipal departments and agencies cooperate to advance goals to related to urban forest issues and opportunities. Develop and implementation. Develop and implementation. Develop and private property. Develop and private prop		goals municipality-		photographs or	(UTC) assessment	Urban Tree Canopy
or land use scale informed by accurate, high-resolution assessments of existing and potential canopy cover. Ensure all relevant municipal among departments and agencies cooperate to advance goals often leading to related to urban forest issues and opportunities. Develop and complement a implement a comprehensive urban forest management plan for public and private property. Develop and private property. Scale informed solution accomposals but municipal municipal implements and complements and composition and private property. Common goals but municipal departments affected agencies and mong departments and opportunities. Common goals but municipal departments and cooperation affected agencies and managers recognize potential conflicts mixed outcomes for potential conflicts management plan informal but regular basis. Existing plan comprehensive plan developed and implemented for publicly owned forest resources, including trees in natural areas).		neighbourhood		and limited or no	data (such as LiDAR)	accompanied by
by accurate, high-resolution assessments of existing and potential canopy cover. Ensure all relevant municipal among departments and agencies cooperate to advance goals to advance goals to advance goals poor outcomes for related to urban forest issues and opportunities. Develop and implement a comprehensive urban forest management plan for public and private property. Develop and private property. No plan. Existing plan immited cooperation departments affected agencies and managed extensive poor outcomes for trees. Existing plan immited in scope and implemented for public and private property. Ensure all relevant municipal imited cooperation departments affected agencies and managed extensive poor outcomes for trees. Existing plan immited in scope and implemented for publicly owned forest resources, including trees managed extensively (or individually) and those managed extensively, as a population (e.g., trees in natural areas).		scale informed		S S S S S S S S S S S S S S S S S S S	goal setting.	set of goals, all
assessments of existing and potential canopy cover. Ensure all relevant municipal among departments and agencies cooperate to advance goals to advance goals for related to urban forest issues and opportunities. Develop and implement a comprehensive urban for public and private property. No plan. Existing plan implementation. Recent management plan for public and private property. Existing plan implementation. Recent managed intensive urban for public and private property. Existing plan implementation. Existing pl		high-resolution				to drive urban forest
potential canopy cover. Ensure all relevant municipal departments and agencies cooperate to advance goals to advance goals for related to urban opportunities. Develop and implement a comprehensive urban forest property. Develop and private property. Develop and implementation. Develop and private property. Develop and implementation. Develop and implement		assessments of existing and				policy and practice
Ensure all relevant municipal departments and departments and agencies cooperate to advance goals to advance goals offen leading to related to urban forest issues and comprehensive urban for public and private property. Ensure all relevant municipal and conflicting among departments and conflicting among departments and coperation affected agencies and and/or agencies and managers recognize potential conflicts and reach out to each other on an informal but regular basis. Existing plan implementation. Existing plan implementation. Existing plan implementation. Recent comprehensive plan developed and implemented for publicly owned for public and those managed extensively, as a population (e.g., trees in natural areas).		potential canopy				wide and at
Ensure all relevant municipal departments and conflicting among departments agencies cooperate to advance goals related to urban forest issues and comprehensive urban for public and private property. Ensure all relevant municipal and conflicting among departments and copportunities. Develop and implement a comprehensive urban forest property. Develop and private property. Existing plan implementation. Existing plan implemented for publicly owned forest resources, including trees in natural areas).		cover.				neighbourhood or
Ensure all relevant municipal departments and departments and agencies cooperation departments and agencies cooperate to advance goals to advance goals or related to urban forest issues and comprehensive urban forest management plan for public and private property. Ensure all relevant mand conflicting among departments and urban forest to advance goals often leading to poor outcomes for trees. Develop and implement a comprehensive urban forest management plan for public and private property. Existing plan limited in scope and private property. Existing plan limited in scope and private property. Existing plan limited in scope and plan developed and implementation. Existing plan limited in scope and for publicly owned for publicly owned for sest resources, including trees managed extensively, as a population (e.g., trees in natural areas).						level.
departments and among departments and agencies cooperate to advance goals to advance goals opportunities. Develop and implement a comprehensive urban for public and private property. Develop and for public and private property. Develop and implement a comprehensive urban for set management plan for public and private property. Develop and implementation. Develop and implementation. Existing plan implementation. Accomprehensive plan developed and implemented for publicly owned forest resources, including trees managed extensively, as a population (e.g., trees in natural areas).	Interdepartmental and municipal	Ensure all relevant municipal	Little cooperation and conflicting	Common goals but limited cooperation	Municipal departments,	Formal interdepartmental
to advance goals related to urban for elated to urban opportunities. Develop and implement a comprehensive urban for public and private property. Developand implement plan for sest management plan private property. Developand implementation. Develop and implementation. Develop and implementation. Develop and implementation. Existing plan informal but regular comprehensive plan developed and for public and private property. Existing plan implementation. Existing plan informal but regular comprehensive plan developed for publicly owned for publicly owned for publicly owned extensively, as a population (e.g., trees in natural areas).	agency cooperation on urban	departments and agencies cooperate	among departments and/or agencies	<pre>among departments and/or agencies and</pre>	affected agencies and urban forest	working agreements or protocols for all
forest issues and opportunities. Develop and implement a comprehensive urban forest management plan for public and private property. Existing plan limited in scope and implementation. Implementation. and implemented for publicy owned for individually) and those managed extensively, as a population (e.g., trees in natural areas).	forest strategy implementation	to advance goals related to urban	often leading to poor outcomes for	mixed outcomes for trees.	managers recognize potential conflicts	projects that could impact municipal
Develop and implement a comprehensive urban forest management plan for public and private property. Develop and implementation. Existing plan comprehensive plan implementation. Imited in scope and implementation. plan developed and implemented for publicly owned for publicly owned for publicly owned including trees managed intensively (or individually) and those managed extensively, as a population (e.g., trees in natural areas).		forest issues and opportunities.	trees.		and reach out to each other on an	trees.
Develop and implement a comprehensive urban forest management plan for public and private property. Recent implementation. Implementation. Implementation. Implementation. Implementation. Implemented for publicly owned forest resources, including trees managed intensively (or individually) and those managed extensively, as a population (e.g., trees in natural areas).					informal but regular basis.	
comprehensive urban forest management plan for public and private property. private property. managed intensively (or individually) and those managed extensively, as a population (e.g., trees in natural areas).	Municipality- wide urban forest	Develop and implement a	No plan.	ω	Recent comprehensive	Strategic, multi- tiered plan with
for publicly owned forest resources, including trees managed intensively (or individually) and those managed extensively, as a population (e.g., trees in natural areas).	management plan	urban forest		implementation.	and implemented	management
including trees managed intensively (or individually) and those managed extensively, as a population (e.g., trees in natural areas).		for public and			forest resources,	developed and
9 9 0		private property.			managed intensively	public and private
extensively, as a population (e.g., trees in natural areas).					(or individually)	resources.
trees in natural areas).					extensively, as a	
					trees in natural	

· •			Indicators for Urban I	Forestry Performance	
Assessment Criteria	Objective	Poor	Fair	Good	Optimal
		Plan	ne		
Awareness of the	The urban forest is	General ambivalence	Trees are widely	Trees are widely	Urban forest
urban forest as a	recognized as vital	or negative attitudes	acknowledged	acknowledged	recognized as vital
community resource	to the community's	about trees, which	as providing	as providing	to the community's
	environmental,	are perceived as	environmental,	environmental,	environmental,
	social, and economic	neutral at best or	social, and economic	social, and economic	social, and economic
	well-being.	as the source of	services but are not	services and urban	well-being.
		problems. Actions	widely integrated in	forest objectives are	Widespread public
		harmful to trees may	corporate strategies	integrated into other	and political support
		be taken deliberately.	and policies.	corporate strategies	and advocacy for
				and policies.	trees, resulting in
					strong policies and
					plans that advance
					the viability and
					sustainability of the
					entire urban forest.
Relative tree canopy	Achieve desired	The existing canopy	The existing canopy	The existing canopy	The existing canopy
cover	degree of tree cover,	cover for entire	is 50 percent-75	is >75 percent-100	is >75 percent-100
	based on potential	municipality is	percent of desired.	percent of desired.	percent of desired
	or according to	<50 percent of the			- at the individual
	goals set for entire	desired canopy.			neighborhood level
	municipality and for				as well as overall
	each neighbourhood				municipality.

			Indicators for Urban I	Indicators for Urban Forestry Performance	
Assessment Criteria	Objective	Poor	Fair	Good	Optimal
		Par	Partner		
Citizen involvement and neighbourhood action Involvement of large private land and institutional land holders (e.g., schools)	Citizens and groups participate and collaborate at the neighbourhood level with the municipality and/or its partnering NGOs in urban forest management activities to advance municipality-wide plans. Large private landholders to embrace and advance city-wide urban forest goals and objectives by implementing specific resource	Little or no citizen involvement or neighborhood action. Large private landholders are generally uninformed about urban forest issues and opportunities.	Community groups are active and willing to partner in urban forest management, but involvement and opportunities are ad hoc. Landholders manage their tree resource but are not engaged in meeting municipality-wide urban forest goals.	Several active neighborhood groups engaged across the community, with actions coordinated or led by municipality and/or its partnering NGOs. Landholders develop comprehensive tree management plans (including funding strategies) that advance municipality-wide urban forest goals.	Proactive outreach and coordination efforts by the City and NGO partners result in widespread citizen involvement and collaboration among active neighbourhood groups engaged in urban forest management. As described in "Good" rating, plus active community engagement and access to the property's forest resource.
Involvement of large private land and institutional land holders (e.g., schools)	Large private landholders to embrace and advance city-wide urban forest goals and objectives by implementing specific resource management plans.	Large private landholders are generally uninformed about urban forest issues and opportunities.	Landholders manage their tree resource but are not engaged in meeting municipality-wide urban forest goals.	Landholders develop comprehensive tree management plans (including funding strategies) that advance municipality-wide urban forest goals.	As described in "Good" rating, plus active community engagement and access to the property's forest resource.
Urban forest research	Research is active and ongoing towards improving our understanding of the urban forest resource, the benefits it produces, and the impacts of planning, policy, design and management initiatives.	No urban forest research.	Isolated academic research occurs in the municipality's urban forest.	The municipality supports and has input on academic research occurring in its urban forest and knowledge transfer occurs.	The urban forest is a living laboratory - in collaboration with public, private, NGO and academic institutions - integrating research and innovation into managing urban forest health, distribution, and abundance.

)		Indicators for Urban Forestry Performance	orestry Performance	
Assessment Criteria	Objective	Poor	Fair	Good	Optimal
	Integrate green	No recognition of	Local government	Green infrastructure	Green infrastructure
management	assets into the	or human-made	value of green	partially or fully	inventoried and
(municipal asset	elements that	infrastructure but	inventoried and	included in an
	management system	provide ecological	does not yet have	some assets are	asset management
	to support valuing	and hydrological	information to	included in an	system and on
	and accounting for	functions (green	include them in an	asset management	the consolidated
	the City's financial	2000	system.	intent to ultimately	of the municipality.
	planning to build climate resilient			capture all assets in the consolidated	
	infrastructure.			financial statements of the municipality.	
Municipal-wide	Acquire and	No or very limited	Area specific	Municipal-wide	Biodiversity strategy
or woodland management	owned natural areas in pursuit of	stewardship of natural areas.	plans focused on management.	or natural areas	effect to manage, restore and existing
strategy	meeting municipal- wide biodiversity		restoration, and protection of natural	management, restoration, and	and acquire future natural areas
	and woodland management goals.		areas.	protection of the existing natural areas	network throughout the municipality.
Municipal Irban	Maintain sufficient	Team severely	Team limited by	Team able to	Team able to
forestry program	well-trained	limited by lack of	lack of staff and/or	implement many	implement all of the
capacity	personnel and	personnel and/or	access to adequate	of the goals and	goals and objectives
	whether in-house or	equipment. Unable	implement new	the urban forest	management plan.
	or volunteer services	maintenance, let	(C)	מומטת ותוכות כומו .	
	- to implement municipality-	alone implement new goals.			
	wide urban forest management plan.				
Urban forest funding	Maintain adequate	Little or no	Dedicated funding	Dedicated funding	Sustained funding to
strategy	implement the urban		implement the urban	implement the urban	urban forest strategy
			maintain new assets as they are added to	maintain new assets as they are added to	assets as they are added to the
			the inventory.	the inventory.	inventory.

		Grow	G		
Utilities employ best management practices, recognize potential municipal conflicts, and consistently reach out to urban forest managers and vice versa.	Utilities employ best management practices, recognize potential municipal conflicts, and reach out to urban forest managers on an ad hoc basis – and vice versa.	Utilities inconsistently employ best management practices, rarely recognizing potential municipal conflicts or reaching out to urban forest managers and vice versa.	Utilities take actions impacting urban forest with no municipal coordination or consideration of the urban forest resource.	All 3rd party utilities employ best management practices and cooperate with the City to advance goals and objectives related to urban forest issues and opportunities.	Cooperation with utilities on protection (and pruning) of City trees
Advocacy for tree protection requirements, engagement with City staff on improving processes and standards, and generally consistent quality of information and services provided to high professional standards.	General understanding or support for tree protection requirements and generally consistent quality of information and services provided.	General understanding or support for tree protection requirements but large variation in the quality of information and services provided.	Limited understanding or support for tree protection requirements.	Consulting arborists and tree care companies understand city-wide urban forest goals and objectives and adhere to high professional standards.	Standards of tree protection and tree care observed during development or by local arborists and tree care companies
Established protocols for City tree or ecosystem protection for capital design and construction activities are consistently followed and outcomes are successful.	Established protocols for City tree or ecosystem protection for capital design and construction activities but outcomes are inconsistent or sometimes unachievable.	Informal and inconsistent processes followed for City tree or ecosystem protection for capital design and construction activities.	No protocols guiding City tree or ecosystem protection for capital design and construction activities.	Ensure all relevant municipal departments follow consistent tree or ecosystem protection protocols for capital design and construction activities.	Internal protocols guide City tree or sensitive ecosystem protection
Optimal	Forestry Performance Good	Indicators for Urban I	Poor	Objective	Assessment Criteria

			Indicators for Urban Forestry Performance	orestry Performance	
Assessment Criteria	Objective	Poor	Fair	Good	Optimal
Regional collaboration	There is cooperation and interaction on urban forest plans among neighbouring	Municipalities have no interaction with each other or the broader region	Some neighboring municipalities and regional agencies share similar policies	Some urban forest planning and cooperation across municipalities and	Widespread regional cooperation resulting in development and
	municipalities within the region, and/ or within regional agencies.	tor planning or coordination on urban forestry.	and plans related to trees and urban forest.	regional agencies.	regional urban forest strategy.
		Protect	ect		
Policy or regulations regulating the protection and	Secure the benefits derived from trees on public and private	No or very limited tree protection policy.	Policies in place to protect public trees and employ industry	Policies in place to protect public and private trees with	Urban forest strategy and integrated
replacement of private and City trees	land by enforcement of municipality-wide policies and practices including tree protection.	,	best management practice.	enforcement but lack integration with other municipal policy to enable effective tree retention.	municipal-wide policies that guide the protection of trees on public and private land, and ensure they are consistently applied and enforced.
Policy or regulations for conservation of sensitive ecosystems, soils, or permeability on private property through development	Secure the benefits derived from environmentally sensitive areas by enforcement of municipality-wide policies in pursuit of meeting biodiversity and connectivity goals.	No or very limited protection of natural features.	Policies in place to protect natural features and areas, whether privately or publicly owned, but no or otherwise very limited enforcement success.	Policies in place to protect natural features and areas, whether privately or publicly owned, and which have effective enforcement processes, but which lack integration with other municipal policies to enable effective tree retention.	Biodiversity strategy or equivalent integrated with the broad municipal policy direction(s) to guide natural features and areas protection and to ensure regulations are consistently applied.

	-		Indicators for Urban	Indicators for Urban Forestry Performance	
Assessment Criteria	Objective	Poor	Fair	Good	Optimal
Streetscape	Ensure all publicly	No or very few	Specifications	Specifications and	All trees planted
and servicing	owned trees	specifications	and standards for	standards exist and	are in sites with
and standards for	conditions that	growing sites.	but are inadequate	meet urban forest	and quantity, and
planting trees	meet requirements		to meet urban forest	goals but are not	with sufficient
	maximize current		Car.	alwayo aci lievec.	to achieve their
	and future tree				genetic potential
	benefits.				and life expectancy,
					maximum ecosystem
					services.
Equity in planting	Ensure that the	Tree planting	Planting and	Planting and	Equitable planting
(forests are made	not determined	attention to	neighborhoods with	neighbourhood level
	available to all,	equitably by canopy	low canopy	low canopy and a	are guided by strong
	greatest need of tree	benefits.	areas.	benefits.	in identified low-
	benefits.				canopy/high-need areas.
Forest restoration	Encourage the	Voluntary use of	The use of	Policies require	Policies require
and native species	appreciation of	native suitable	cilmate suitable	the use of climate	the use of climate
\(\frac{1}{2}\)	native vegetation	on publicly and	encouraged on a	species and	species and
	by the community	privately-owned	site-appropriate	management of	management of
	and ensure native	lands.	basis in public	invasive species on	invasive species on
	species are widely		development	hasis in public	a site-appropriate
	native biodiversity		projects.	and private land	and private land
	and connectivity.			development	development
				projects but are not	projects and through
				integrated across all	tree By-law.
				connectivity analysis	

•	-		Indicators for Urban I	Indicators for Urban Forestry Performance	
Assessment Criteria	Objective	Poor	Fair	Good	Optimal
City tree planting	Comprehensive	Tree replacement	Some tree planting	Tree replacement	Tree planting and
and replacement	and effective tree	and establishment is	and replacement	and establishment	replacement is
program design,	selection, planting	ad hoc.	occurs, but with	is directed by	guided by strategic
planning and	and establishment		limited overall	needs derived from	priorities and is
implementation	program that is		municipality-	an opportunities	planned out to
	driven by canopy		wide planning	assessment and	make progress
	cover goals and		and insufficient to	species selection	towards targets
	other considerations		meet replacement	is guided by	set for canopy
	according to the		requirements.	site conditions,	cover, diversity, tree
	OFMP.			tree health and	health and climate
				climate adaptation	adaptation within
					strategy
Development	Ensure that new	Landscaping	Developments are	Developments are	Developments
requirements to	trees are required	requirements do not	generally required to	required to provide	are required to
plant trees on	in landscaping for	address trees on	provide replacement	replacement trees	provide a minimum
private land	new development	private land.	but the outcomes	or, where space	density of trees per
	or, where space		are often in conflict	is not adequate	unit measure or,
	is lacking, there		with public trees and	according to soil	where space is not
	is an equivalent		other infrastructure	volume available,	adequate according
	contribution to tree		due to space	provide cash-in-	to soil volume
	planting in the public		limitations and	lieu for equivalent	available, provide
	realm.		not connected to	tree planting on	adequate cash-in-
			meeting canopy	public land. The	lieu for equivalent
			cover targets.	requirement is	tree planting
				not connected to	on public land.
				meeting canopy	Planting density
				cover targets.	is determined
					based on meeting
					a municipal-wide
					canopy cover target.

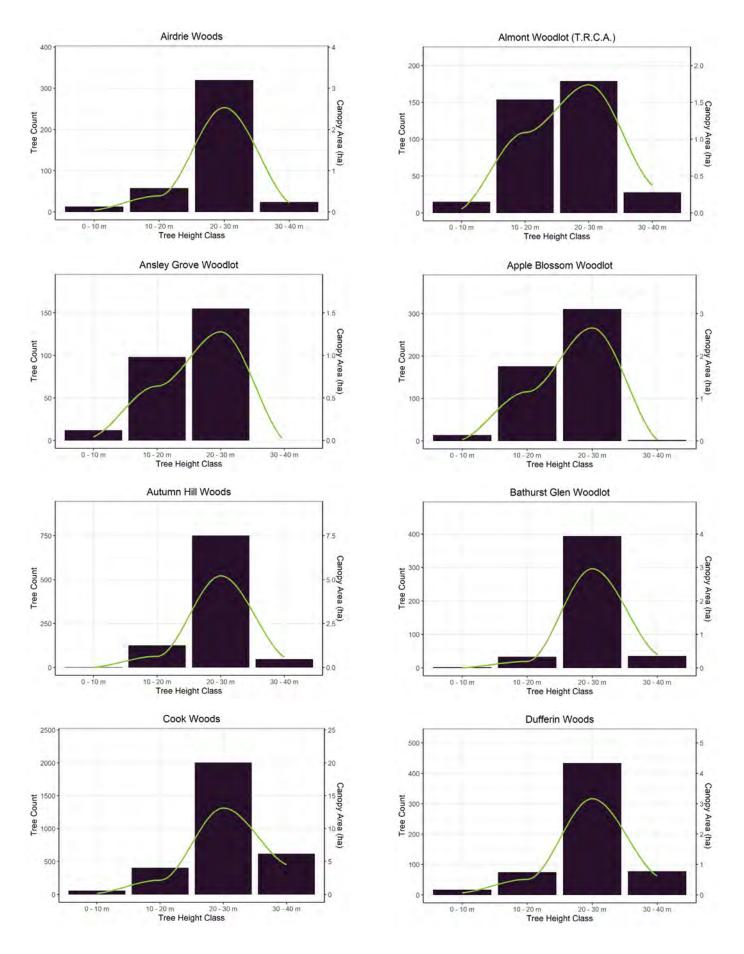
			Indicators for Urban I	Indicators for Urban Forestry Performance	
Assessment Criteria	Objective	Poor	Fair	Good	Optimal
Natural areas inventory	A current and comprehensive	No municipal inventory of natural	Natural areas inventoried in GIS	Natural areas inventoried in GIS	Natural areas inventoried in GIS
	inventory of sensitive and modified natural ecosystems and their quality mapped to Provincial standards to provide standardized ecological information to support decision-making.	areas.	but not recently updated and attribute information not to a standard that can support decision-making.	and with standard and complete attribute information to support decisionmaking but not updated in the last 5 years.	and with standard and complete attribute information to support decisionmaking and updated in the last 5 years.
Maintenance of intensively managed trees	Maintain all publicly owned intensively managed trees for optimal health and condition in order to extend longevity and maximize current and future benefits.	Intensively managed trees are maintained on a request/reactive basis.	Intensively managed trees are maintained on a request/ reactive basis. Limited systematic (block) pruning and/ or immature trees are structurally pruned.	All intensively managed trees are systematically maintained on a cycle determined by workload and resource limitations. All immature trees are structurally pruned.	All mature intensively managed trees are maintained on an optimal pruning cycle. All immature trees are structurally pruned.
Publicly owned tree species condition assessment	Current and detailed understanding of condition and risk potential of all publicly owned trees that are managed intensively (or individually).	Condition of urban forest is unknown.	Sample-based tree inventory indicating tree condition and risk level.	Complete tree inventory that includes detailed tree condition ratings.	Complete tree inventory that is GIS-based and includes detailed tree condition as well as risk ratings.

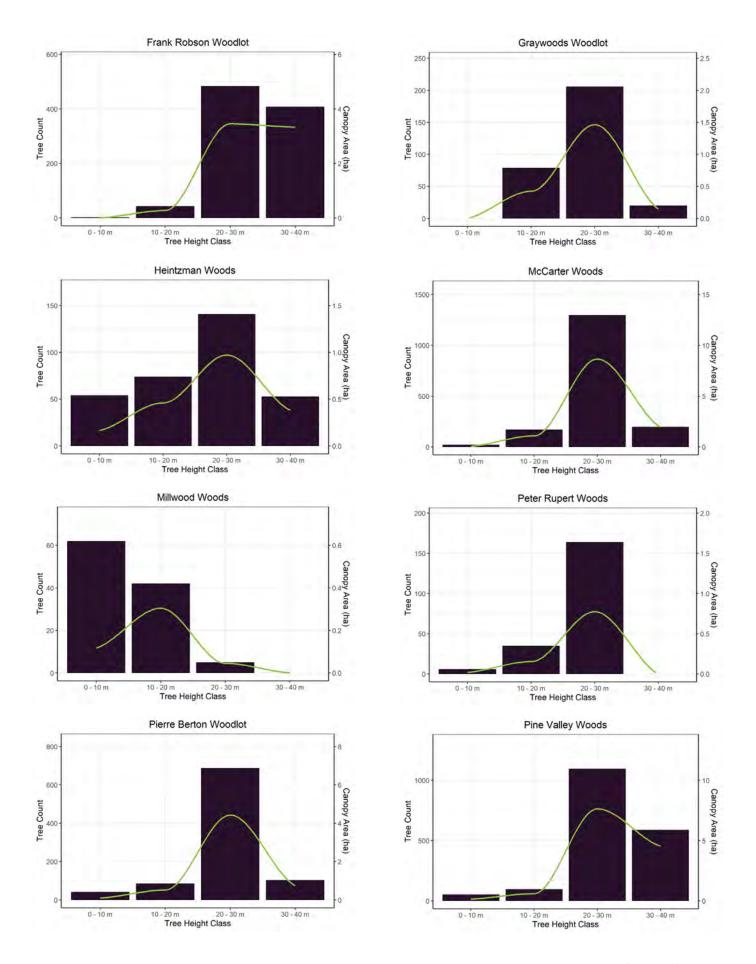
>			Indicators for Urban Forestry Performance	Forestry Performance	
Assessment Criteria	Objective	Poor	Fair	Good	Optimal
Selection and	Diversity targets and	Species selection	Species selection	Species selection is	Species selection is
procurement of	climate adaptation/	is not guided by	is guided by	guided by targets	guided by targets
stock in cooperation	mitigation objectives	diversity targets or	diversity and	for diversity and	for diversity and
with nursery industry	guide tree species	climate adaptation/	climate adaptation/	climate adaptation/	climate adaptation/
	selection and	mitigation	mitigation but	mitigation and	mitigation and
	nurseries proactively	objectives.	required stock is	required stock	required stock is
	grow stock based		rarely available	or acceptable	secured ahead
	on municipal		from nurseries	substitutes are	of the planned
	requirements.		substitutes reduce	from nurseries.	contract or in-house
			diversity.		nurseries.
Ecosystem services	Incorporate	Ecosystem services	Ecosystem services,	Guidelines in place	Ecosystem services
planting projects	objectives into	planting projects	interception,	and landscape	for the urban forest
and landscaping	public and private	or intentionally	occasionally	designs on public	and policy requires
	tree planting	designed into	incorporated into	and private land	planting project
	improve urban	landscapes.	planting projects	ecosystem services.	designs on public
	tree health and		and landscape		and private land
	sequestration,				meeting targets.
	stormwater				
	management and				
		Manage	age		
Tree inventory	A current and	No inventory or	Partial inventory of	Complete inventory	The municipal
	comprehensive inventory of	spatially indiscreet inventory.	publicly-owned trees in GIS.	of street trees and intensively managed	tree inventory is complete, is GIS-
	intensively managed	,		park trees in GIS	based, supported
	trees to guide			but inconsistently	by mapping, and
	management,			updated.	is continuously
	including data such				updated to record
	species mix, tree				and tree condition.
	condition and risk				
	assessillerit.				

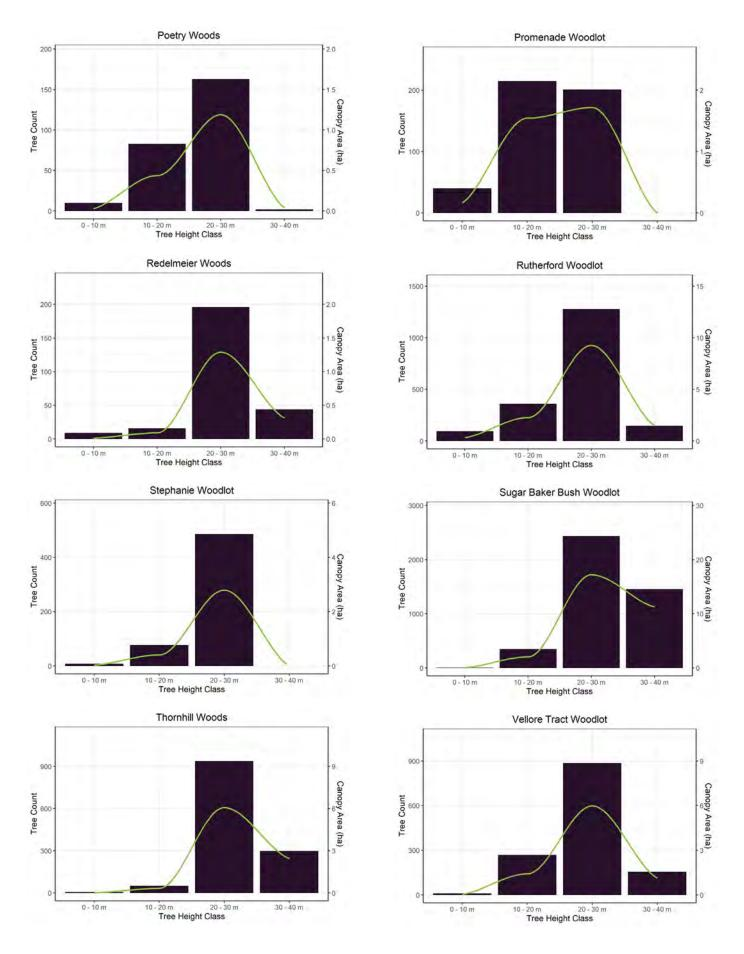
			Indicators for Urban	Urban Forestry Performance	
Assessment Criteria	Objective	Poor	Fair	Good	Optimal
Age diversity (size class distribution)	Provide for ideal age distribution for all "intensively"	Even-age distribution, or highly skewed	Some uneven distribution, but most of the tree	Total tree population across municipality approaches an ideal	Total population approaches that ideal distribution
	managed trees - municipality- wide as well as at neighbourhood level.	toward a single age class (maturity stage) across entire population, or tree age distribution is unclear due to inventory gaps.	population falls into a single age class.	age distribution of 40 percent immature, 30 percent semimature, 20 percent mature, and 10 percent old.	municipality-wide as well as at the neighborhood level.
Species suitability	Establish a planted tree population suited to the urban environment and adapted to the overall region.	Fewer than 50 percent of planted trees are from species considered suitable for the area, or species suitability is unclear due to inventory gaps.	>50 percent-75 percent of planted trees are from species suitable for the area.	More than 75 percent of planted trees are suitable for the area.	Virtually all planted trees are suitable for the area.
Waste biomass utilization	A closed system diverts all urban wood and green waste through reuse and recycling.	Wood waste from the urban forest is not utilized.	Wood waste from the urban forest is utilized as mulch or biofuel.	Wood waste from the urban forest is utilized as mulch or biofuel and sometimes high value pieces are milled and stored for later use or sold on to local value-added industries.	Low value wood waste from the urban forest is utilized as mulch or biofuel and all high value pieces are milled and stored for later use or sold on to local value-added industries.
Knowledge of trees on private property	Understand the extent, location, and general condition of privately-owned trees.	No information about privately owned trees.	Aerial, point-based or low-resolution assessment of tree canopy on private property, capturing broad extent.	Detailed Urban Tree Canopy analysis of the urban forest on private land, including extent and location, integrated into a municipalitywide GIS system.	The City has an i-Tree Eco analysis of private trees as well as detailed Urban Tree Canopy analysis of the entire urban forest integrated into a municipalitywide GIS system.

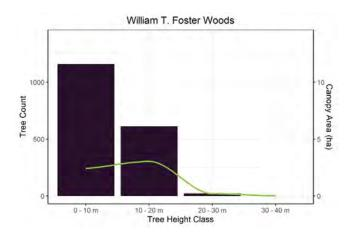
A)		Indicators for Urban F	Urban Forestry Performance	
Assessment Criteria	Objective	Poor	Fair	Good	Optimal
Tree risk	Comprehensive tree	No coordinated tree	Some areas	Priority areas	A comprehensive
management	risk management	risk assessment or	Within the city are	or the city are	risk management
	program fully	risk management	prioritized for risk	inspected on a	program is in place,
	according to ANSI	is on a reactive basis	management. Little	and operational	defined schodules
	Risk Assessment"	Olly.	available to develop	budgets are in place	and operational
	standards, and		a more proactive	for responding	standards and
	supporting industry		inspection program.	to and managing	budgets in place
	best management			tree risks within	for responding
	practices.			an appropriate	to and managing
					an appropriate
Emergency response	A response plan	Response plan not	Response plan is	Response plan	A comprehensive
planning	guides call-out	documented or not	documented and	includes call-out	response plan
	resources available		procedures, roles	and responsibilities,	response drill occurs
	up response for		but lacks details to	prioritizing tree	
	extreme weather		prioritize hazards	nazards and	
	and earthquake.		and clean-up.	removing debris is in place.	
Pest and Disease	An Integrated	No integrated	No or otherwise	An integrated pest	A comprehensive
Management	Pest Management (IPM) plan quides	pest management plan and no pest	outdated integrated pest management	management plan is in place and	pest management program is in place.
	treatment responses	management.	plan and reactive	implemented.	with detection,
	potential pest,		ספאר דומוומאפווופו ר.		rapid response and
	disease and invasive				IPM practiced.
	species threats to the urban forest.				
Species diversity	Establish a	Five or fewer	No single species	No single species	At least as
	genetically diverse	species dominate	represents more	represents more	diverse as "Good"
	the municipality	nonulation across	of the total tree	total tree population:	municipality-wide
	as well as at the	municipality, or	population; no	no genus more than	- and at least as
	neighbourhood scale	species proportions	genus more than	10 percent; and no family more than 15	diverse as "fair"
		inventory gaps.	family more than 30	percent.	neighborhood level.

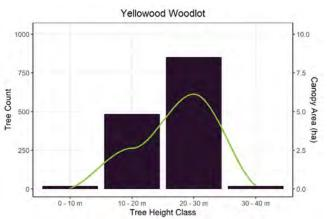
Appendix B: Woodlot Height-Area Frequency Plots

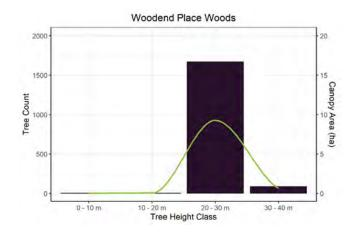












Appendix C: Version History

Version 1.0: June 2023

• original publication.

Version 1.2: September 2023

Changes:

- pg.4 Correction dollar value (\$) for C Sequestered annually in trees (t).
- pg.4 Correction dollar value (\$) for C stored in trees (t).
- pg.4 Correction software reference.

