

PUBLIC MEETING

255 BASS PRO MILLS DRIVE JANUARY 23, 2024













PROCESS TO DATE



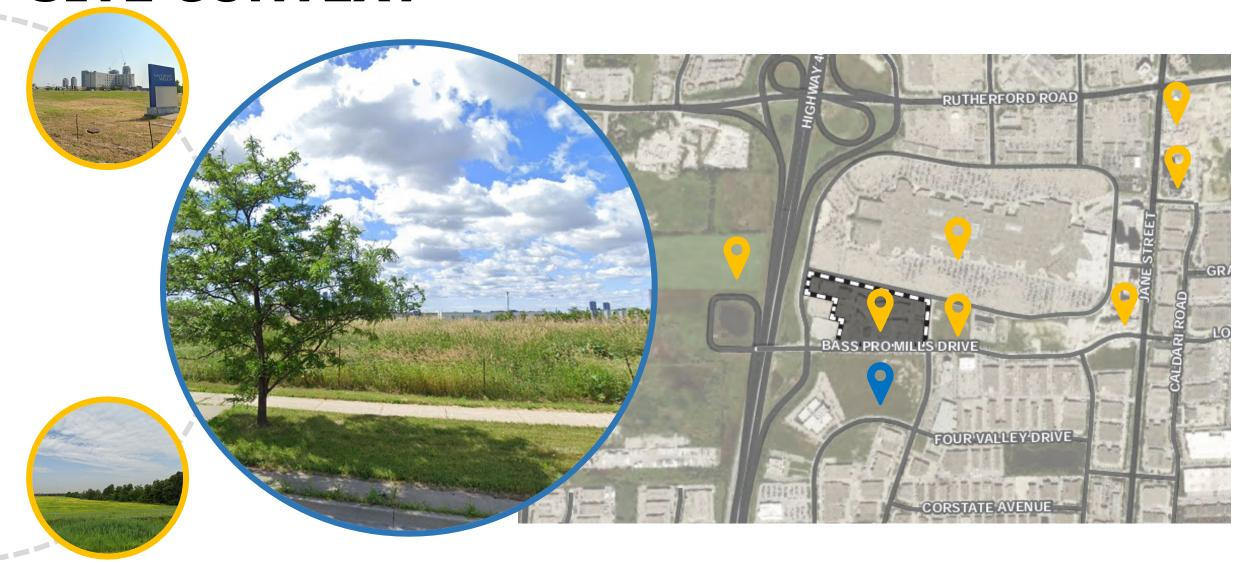


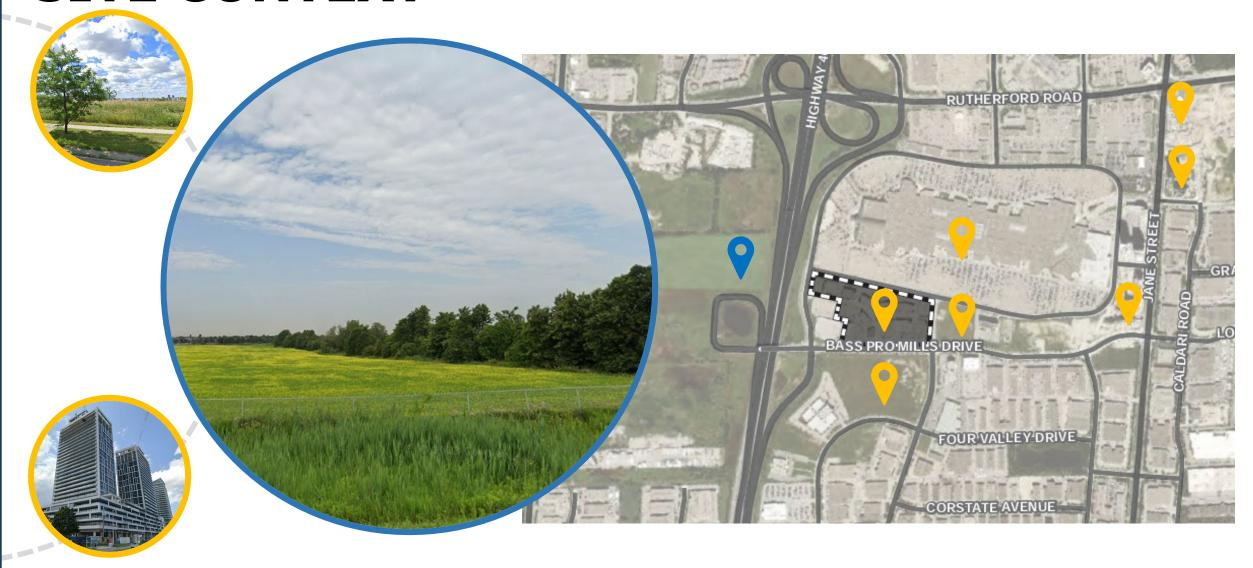












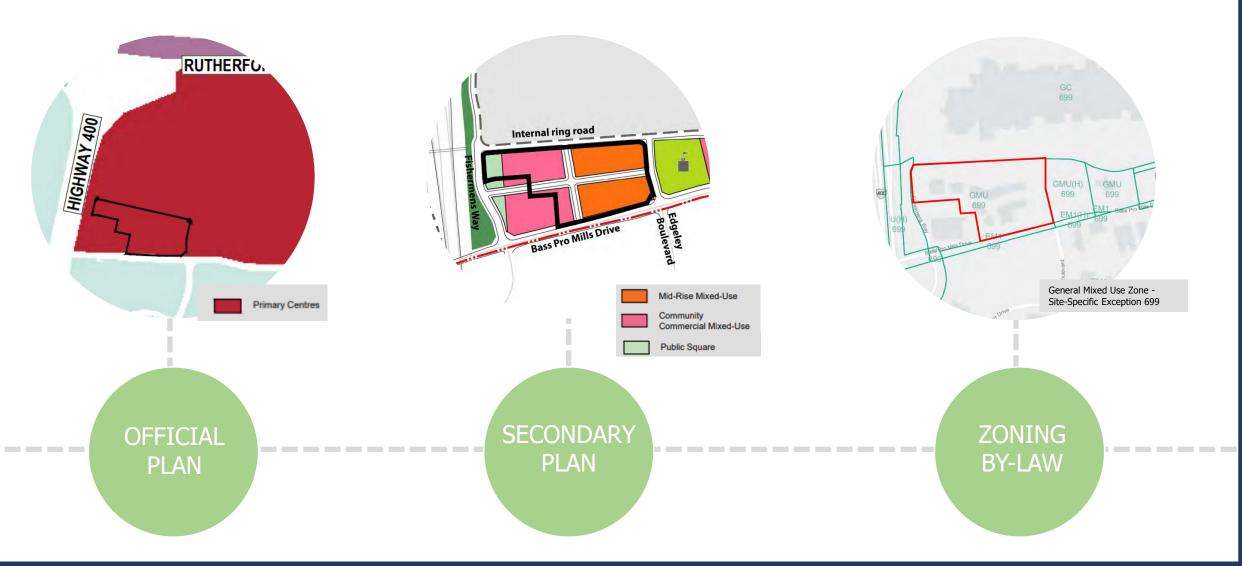




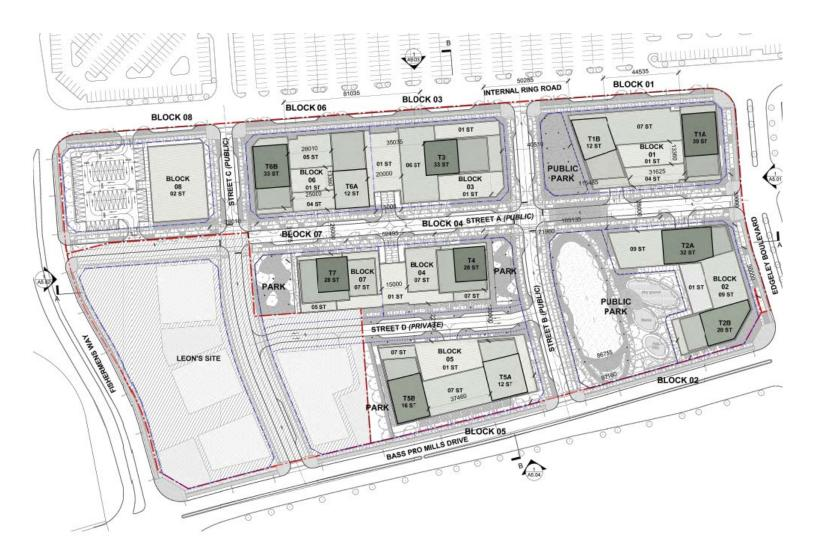




POLICY & REGULATORY CONTEXT



MASTER PLAN



Site Statistics Summary:

- 2.5 million sq. ft. of GFA
- 8 development blocks
- Heights ranging from 2 storeys to 39 storeys
- 2,966 residential units
- 11,942 sq. m. or outdoor amenity
- 3,368 sq. m. of indoor amenity
- 3,072 sq. m. of office space
- 4,689 sq. m. of retail space
- 7,502 sq. m. of open space in public parkland and POPS

MASTER PLAN



RENDERINGS





RENDERINGS





BLOCK PLAN



Block Plan Summary:

- 3.1 million sq. ft. of GFA
- 10 development blocks
- Heights ranging from 2 storeys to 39 storeys
- 3,211 residential units
- 14,782 sq. m. of office space
- 5,192 sq. m. of retail space
- 9,253 sq. m. of open space in public parkland and POPS

THANK YOU













