

Location Map

LOCATION:

Part Lot 14, Concession 3

APPLICANT:

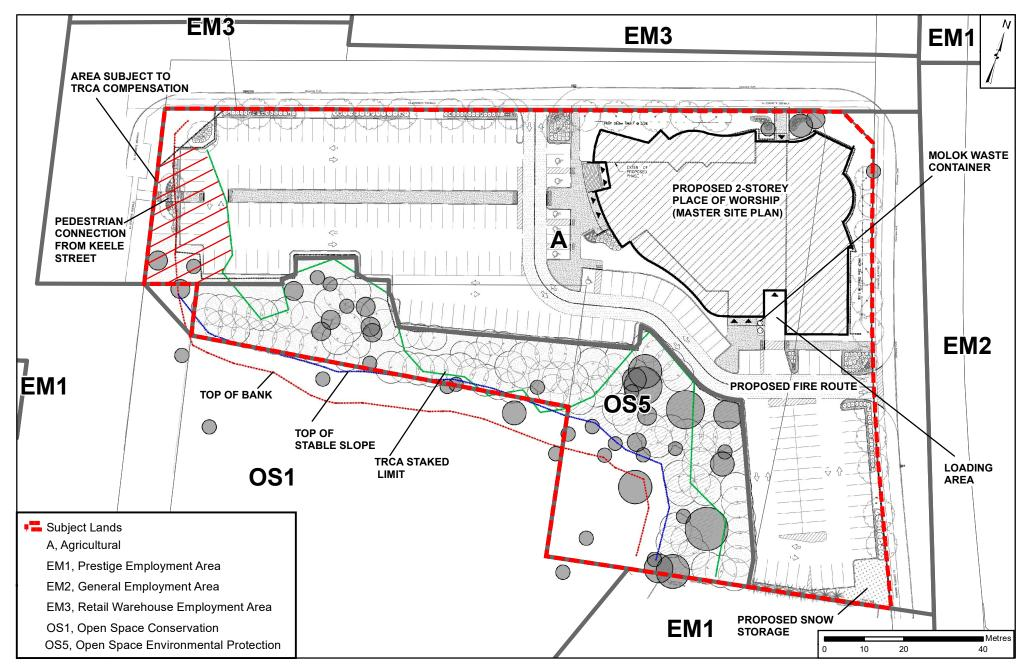
Rivers of Life Fellowship Association



Attachment

Z.17.039, DA.16.061

DATE: April 2, 2019



Master Site Plan and Proposed Zoning

LOCATION:

Part Lot 14, Concession 3

APPLICANT:

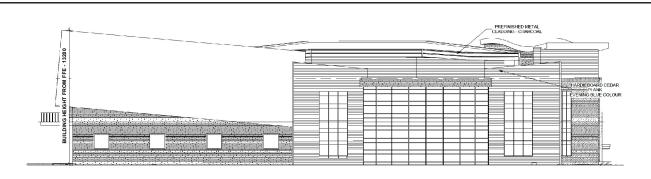
Rivers of Life Fellowship Association



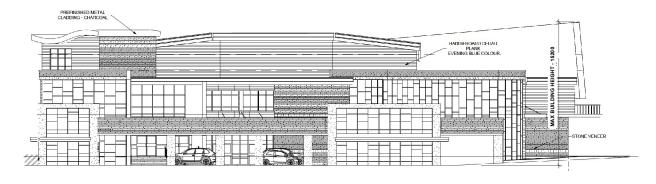
Attachment

Z.17.039, DA.16.061

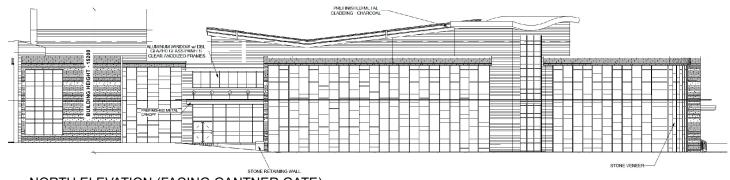
April 2, 2019



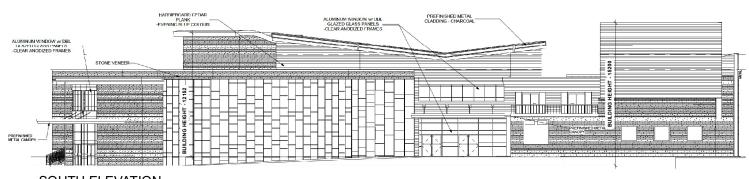
EAST ELEVATION (FACING JACOB KEFFER PARKWAY)



WEST ELEVATION (FACING KEELE STREET)



NORTH ELEVATION (FACING GANTNER GATE)



SOUTH ELEVATION

Not to Scale

Building Elevations - Full Build Out

LOCATION:

Part Lot 14, Concession 3

APPLICANT:

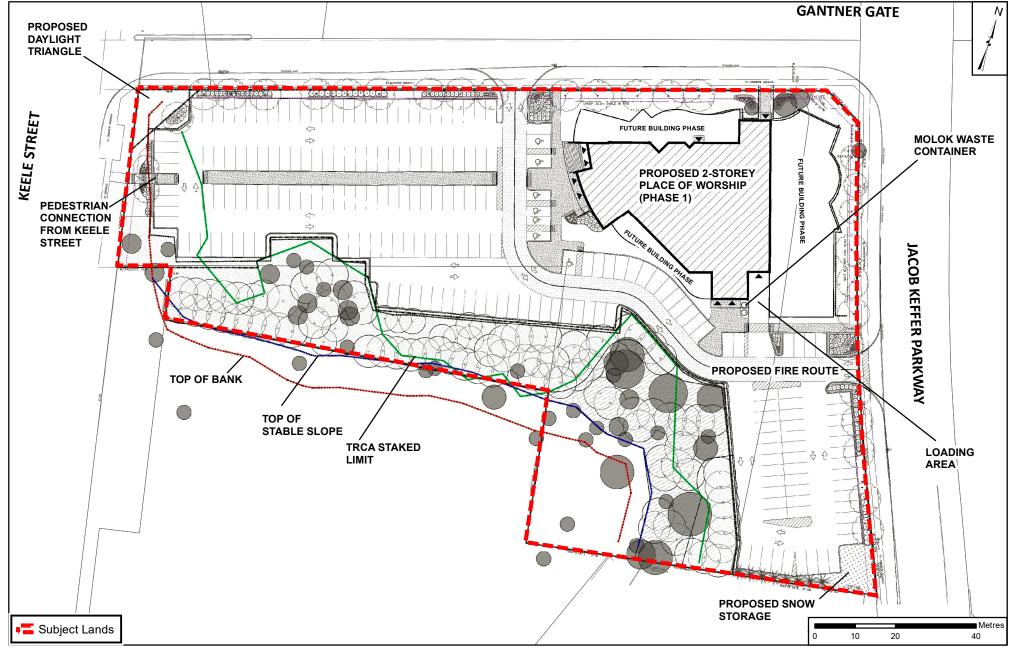
Rivers of Life Fellowship Association



Attachment

Z.17.039, DA.16.061

DATE: April 2, 2019



Site Plan - Phase 1

LOCATION:

Part Lot 14, Concession 3

APPLICANT:

Rivers of Life Fellowship Association

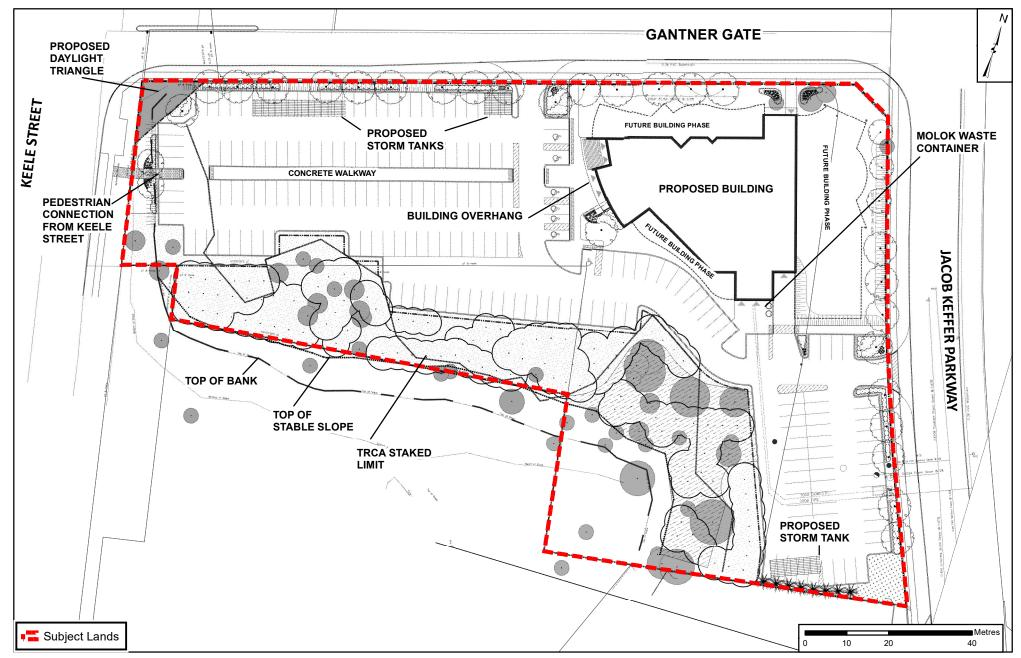


Attachment

FILES:

Z.17.039, DA.16.061 DATE:

April 2, 2019



Landscape Plan - Phase 1

LOCATION:

Part Lot 14, Concession 3

APPLICANT:


Rivers of Life Fellowship Association

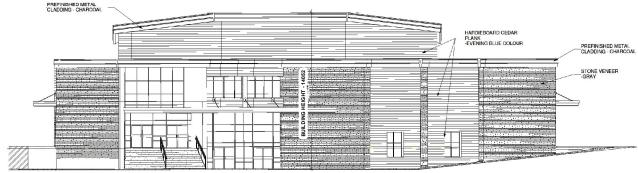


Attachment

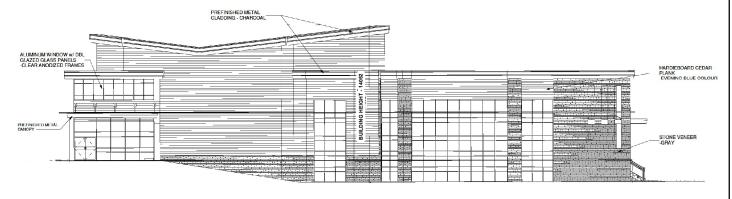
FILES: Z.17.039, DA.16.061

April 2, 2019

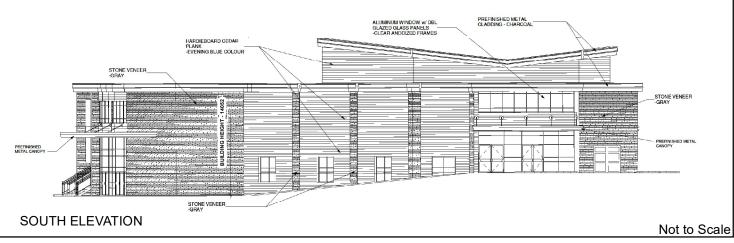




WEST ELEVATION (FACING KEELE STREET)



NORTH ELEVATION (FACING GANTNER GATE)



Building Elevations - Phase 1

LOCATION:

Part Lot 14, Concession 3

APPLICANT:

Rivers of Life Fellowship Association



Attachment

FILES: Z.17.039, DA.16.061

DATE: April 2, 2019