CITY OF VAUGHAN

EXTRACT FROM COUNCIL MEETING MINUTES OF SEPTEMBER 26, 2023

Item 14, Report No. 37, of the Committee of the Whole, which was adopted without amendment by the Council of the City of Vaughan on September 26, 2023.

14. VMC 7800 JANE STREET PUBLIC ART PLAN UPDATE

The Committee of the Whole recommends approval of the recommendation contained in the following report of the City Manager, dated September 19, 2023:

Recommendations

1. That this report be received for information.



Committee of the Whole (2) Report

DATE: Tuesday, September 19, 2023 **WARD(S):** 4

TITLE: VMC 7800 JANE STREET PUBLIC ART PLAN UPDATE

FROM:

Nick Spensieri, City Manager

ACTION: FOR INFORMATION

Purpose

To provide an update on the status of the 7800 Jane Street Inc. Public Art Plan to develop Public Art on private land located at the north-west corner of Jane Street and Highway 7 in the Vaughan Metropolitan Centre ("VMC"), following Council approval of the Site Development Application File DA.20.041 on June 28, 2022.

Report Highlights

- Vaughan leverages Public Art as a creative placemaking catalyst to reflect the City's unique identity and economic vitality at the VMC by delivering signature, high-profile expressions of contemporary art.
- Recommendations 16 and 19 of the VMC Culture and Public Art Framework are to support the urban design objectives for the VMC, enhance the pedestrian experience, to create memorable environments and enhance wayfinding, and to establish a strong place identity that embodies the values and aspirations of the VMC; and further, as a Site 10 priority, all private developments within the VMC in publicly accessible spaces are appropriate for Public Art consideration.
- As part of their Section 37 Density Bonusing Agreement and contribution to the City for the additional density and building height, the Owner has provided the City with a \$2,185,000 Letter of Credit towards public art and developed a Public Art Plan that includes a gateway installation along Highway 7 and Jane Street.

Report Highlights continued

- The 7800 Jane Street Inc. Public Art Plan details the vision and process for realizing a meaningful, multilayered, and accessible Public Art program of contemporary art expression installed harmoniously in three key onsite locations to animate the urban design context and advance creative placemaking at the VMC.
- The natural forms of Edgeley Pond and Park and the Black Creek, the precolonial histories of Indigenous Peoples, the early days of agriculture and industry, and the post-war boom in population growth and diversity present several potential concepts for artists to explore in developing art concepts.
- The Public Art Plan includes a mentorship opportunity to be offered to an emerging artist to facilitate learning in the process of Public Art planning, competition, fabrication, and coordination under the guidance of the Public Art consultant team.
- On May 25, 2023, the VMC 7800 Jane Street Inc. Public Art Plan was
 presented to the Vaughan Design Review Panel, which serves as the City's
 Public Art Advisory Committee providing input on site and artist
 commissioning processes; and the Panel endorsed the direction of the Plan
 and its alignment with the vision of the VMC Secondary Plan which informs
 the provision of "public art as an important element of the VMC's public realm,
 adding culture, beauty and interest to streetscapes (Policy 4.4.8, VMC
 Secondary Plan).

Recommendations

1. That this report be received for information.

Background

Vaughan leverages Public Art as a creative placemaking catalyst to reflect the City's unique identity and economic vitality at the VMC by delivering signature, high-profile, expressions of contemporary art.

Vaughan is a creative urban city committed to integrating art into its public realm – a city where Public Art is accessible to all people and valued as a powerful placemaking catalyst for animating neighborhoods and districts. The role and value of Public Art as a vital vehicle for transforming the VMC through the creative use of art and design strategies recurs as a fundamental theme in several Council-endorsed documents, including the VMC Secondary Plan, VMC Streetscape and Open Space Plan, VMC Urban Design Guidelines, Vaughan City-Wide Public Art Program and VMC Culture and Public Art Framework.

On June 7, 2016, Item 6, Report No. 26, of the Committee of the Whole (Working Session), was adopted without amendment by Council, which included recommendations that staff work with the development community to integrate Public Art into development proposals where possible or appropriate; and that staff pursue and seek partnerships for integrating Public Art installations in the VMC's Mobility Hub vicinity as viable placemaking opportunities.

As part of their Section 37 Density Bonusing Agreement and contribution to the City for the additional density and building height, the Owner provided the City with a \$2,185,000 Letter of Credit towards on-site Public Art and developed a Public Art Plan that includes a gateway installation at Highway 7 and Jane Street.

In accordance with the VMC Culture and Public Art Framework and Vaughan City-Wide Public Art Program, the Owner developed a comprehensive Public Art Plan outlining the framework for the commissioning of the art and its locational strategy. Upon finalizing the Public Art Plan, the Owner will enter into a Public Art Agreement to detail the commissioning process and installation of the on-site Public Art installations, including a landmark gateway feature at the corner of Highway 7 and Jane Street. The Owner will own and maintain the Public Art.

Recognizing the catalytic role Public Art plays in placemaking, the Owner's Public Art Plan proposes a multilayered series of Public Art components designed to complement the development site in the heart of the new downtown and advance placemaking aspirations for the VMC by animating the uniqueness of the existing urban design context. The Plan outlines commissioning three separate artists/artist teams for three respective sites to achieve cohesive but distinct contemporary public art expressions, including a landmark sculptural installation focus at the corner of Jane St. and Highway 7. The form and scale of the future artworks will create a harmonious expression of contemporary art in prominent, highly visible, publicly accessible locations that serve as impactful features of the development.

The Public Art Plan envisions artists drawing upon a variety of sources for inspiration in developing their concept for the site. The natural forms of Edgeley Pond and Park and the Black Creek, the pre-colonial histories of Indigenous Peoples (where appropriate and with the necessary permissions), the early days of agriculture and industry, and the post-war boom in population growth and diversity present several potential concepts for artists to explore.

The Public Art commissioning and artist selection process will involve a twostage invitational competition in keeping with best practices and in alignment with the Vaughan City-Wide Public Art Program.

The Owner commissioned Ben Mills, Public Art Management to develop the Public Art Plan and oversee its implementation. The art commissioning process will employ a two-stage invitational Public Art competition to select artists. Stage one will involve the circulation of an open and invitational call for professional credentials to assist the consultant and Owner team in advancing a shortlist of artists to create art concepts (with special attention made towards engaging BIPOC artists and community/arts organizations working with these various communities). Stage two will task the finalists with developing detailed art concepts in response to a contextual artist brief. A balanced five-member adjudication panel comprising a member of the Owner team and the outside art expertise of a pool of relevant artists, curators, educators, and art administrators will select the preferred concept for the commission.

Conforming to the guiding principles identified in the Vaughan City-Wide Public Art Program and the recommendations outlined in the VMC Culture and Public Art Framework, the 7800 Jane Street Inc. Public Art Plan is subject to ongoing evaluation by Staff and the Vaughan Design Review Panel for its appropriateness for display in the public realm. City Staff will continue to liaise with the Owner team and their Public Art consultant to facilitate the execution of their Public Art Plan.

The Public Art Plan includes a mentorship opportunity to be offered to an emerging artist to facilitate learning in the process of Public Art planning, competition, fabrication, and coordination under the guidance of the Public Art consultant team.

The mentored artist will be selected by the Public Art consultant and Owner team through an Open and Invitational Call for Credentials, providing an opportunity for less-experienced artists, with specific consideration afforded to artists who live and work in Ontario. An honorarium of \$25,000.00 will be paid to the mentored artist, drawn from the Public Art contribution.

Public Art Project Schedule:

- May 18, 2023 7800 Jane Street Public Art Plan draft submitted to City of Vaughan
- May 25, 2023 Design Review Panel Presentation and Assessment
- July 14, 2023 Final Public Art Plan Submission
- September 19, 2023 Committee of the Whole (2) Report
- TBD Public Art Agreement (aligned with development planning trigger)

- TBD Artist Competition Commences (based on construction commencement)
- TBD Artist Selection
- TBD Artwork Fabrication
- TBD Artwork Installation (Substantial Completion-Building Construction)

Previous Reports/Authority

Vaughan City-Wide Public Art Program (June 2016)

Vaughan Metropolitan Centre Culture and Public Art Framework (November 2015)

Extract from the Council Meeting of June 28 2022 for OP.20.003 and Z.20.008 and 19T-20V002 and DA.20.041 (Item 16, Report No. 30 of the Committee of the Whole)

Analysis and Options

Realizing the vision of the VMC Culture and Public Art Framework contributes to Vaughan's identity and the VMC's sense of place.

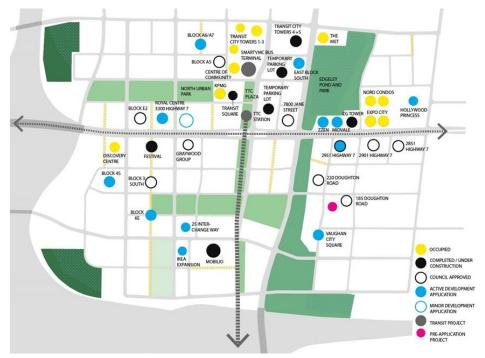
The realization of the VMC's vision as a vibrant downtown with exciting activities, social capital, and cultural events is predicated on collective efforts in creating a sense of 'place'. Culture and Public Art initiatives contribute to that sense of place, by creating memories and experiences that draw people to use and frequent the VMC on a 24/7 basis versus just passing through the space.

Public Art plays many roles in the urban context. As outlined in the City-Wide Public Art Program, some of its key roles include:

- <u>Placemaking</u> creating and enhancing public spaces that promote people's health, happiness, and well-being
- Gateway Marker entrance feature signifying a boundary, assists with wayfinding
- <u>Landmark</u> easily recognized feature aiding placemaking and orientation
- Local Focal Point a centre for activity or attention
- Wayfinding visuals used to convey location and directions
- <u>Interpretation</u> a work of art that illuminates the character or history of its context
- Functional Element a work of art that also serves a utilitarian purpose
- Activation and Animation a work of art that energizes a space, can be interacted with and/or can move independently

Aligned with the VMC Culture and Public Art Framework recommendation of prioritizing artistic gateways for placemaking purposes, three unique locational

opportunities have been identified for installing Public Art in the prominent development site located on the northwest corner of Jane Street and Highway 7.



7800 Jane Street Development Site in Context



7800 Jane Street Development Site in Context

The Public Art Plan proposes three potential art zones based on several factors to complement the City's guiding principles for siting Public Art:

- High visibility
- Public accessibility
- High pedestrian traffic
- Sufficient space for impactful public art installations
- Locations are within private property
- Will not impede pedestrian traffic along Jane Street
- Create way-finding opportunities at important intersections across the site
- Equitably distribute public art throughout the site in publicly accessible areas
- Highlight major transit routes within the VMC

The three art proposed locations provide unique, prominent site opportunities for up to three separate artists/artist teams to integrate their Public Art concepts:

- 1) A landmark public art installation at the corner of Jane St. and Highway 7 to serve as the primary art location where a larger portion of the public art budget will be expended given it is the most prominent and active location on the development site. A singular large-scale sculptural work of art or a series of sculptural works is being considered for the corner as the "front door" and "welcoming beacon" to the overall development.
- 2) A "bookend" complementary public art installation to the north at the intersection of Jane Street and Apple Mill Road. This secondary location also provides an opportunity for contemporary sculptural or integrated installations of significant scale and visibility to be commissioned. Other potential artistic interventions in this area may also include permeable panels, canopy features, seating features, artist-designed way-finding elements, paving or landscape elements, and artwork integrated into the built form.
- 3) The pedestrian galleria space located along the center of the site, allowing access to the retail spaces and other site amenities presents an opportunity for an immersive experience. This location will not allow for a substantial sculptural installation of any sort due to pedestrian/public accessibility. Artwork in the galleria space may take the form of artist-designed lighting, integrated sculptural interventions, 2D artwork, artist-designed building features, artist-designed paving, artist-designed functional elements, and other forms of expression.



The Design Review Panel assessed the Public Art Plan's overall vision and objectives for achieving successful public art expression and viewer experiences through the proposed strategy of integrating three distinct public art installations.

The Vaughan Design Review Panel is supportive of the direction adopted for this Public Art Plan uniquely anchored by its three-tiered program of Public Art installations. The Panel shared insightful feedback for the Owner team's consideration focusing on the hierarchical prioritization and relevance of each of the three locations, highlighting the merits of assigning location one as the primary installation site in terms of development context, prominent scale, and distribution of budget as the gateway Public Art feature. The Owner team respectfully incorporated the Design Review Panel's constructive recommendations by finessing the final version of their Public Art Plan to reflect the Panel's suggested priorities.

The Vaughan City-Wide Public Art Program is supported by the vision of the VMC Secondary Plan which informs the provision of "public art as an important element of the VMC's public realm, adding culture, beauty and interest to streetscapes (Policy 4.4.8, VMC Secondary Plan). Recommendations 16 and 19 of the VMC Culture and Public Art Framework are to support the urban design objectives for the VMC, enhance the pedestrian experience, to create memorable environments and enhance wayfinding, and to establish a strong place identity that embodies the values and aspirations of the VMC; and as a Site 10 priority, all private developments within the VMC in publicly accessible spaces are appropriate for Public Art consideration.

This Public Art Plan contributes to public awareness of the role and value of Public Art and Vaughan's City-Wide Public Art Program in creative placemaking and City building as a catalyst for shaping the City's authentic urban character and economic vitality in a key priority location for Public Art in the VMC. It reinforces the expansive movement of Public Art now populating downtown Vaughan, designed to captivate the interest of a diverse viewing audience travelling through the public realm of the VMC at the same time as featuring signature Public Art opportunities for emerging and established Vaughan and GTA artists.

Financial Impact

The Vaughan City-Wide Public Art Program provides the framework for acquiring public art from development projects through Section 37 policies, deriving community benefits for the City that would otherwise be unachievable through property taxation. There are no economic impacts resulting from this report, as this project is fully offset by Section 37 funding and owned and maintained by the Owner. A \$2,185,000 Letter of Credit has been posted to secure the works.

Operational Impact

Public Art Plans are administered under the auspices of the broader Vaughan City-Wide Public Art Program. Public Art projects located at the VMC must align with the priorities established by the VMC Culture and Public Art Framework.

Advising the Owner team and facilitating their submission of a comprehensive Public Art Plan for 7800 Jane Street Inc for endorsement by the Design Review Panel involved extensive cross-departmental consultation between Economic Development and VMC Planning and Urban Design staff. City staff will oversee the Owner Team's implementation of the Public Art Plan to ensure it conforms to the guiding principles identified in the Vaughan City-Wide Public Art Program and the recommendations outlined in the VMC Culture and Public Art Framework.

Broader Regional Impacts/Considerations

The Region's policy for Economic Vitality recognizes culture as an important element in making the Region a place to work, live and play. Vibrant and healthy communities will attract and retain a skilled labour force.

The policies for An Urbanizing Region direct Regional Centres to recognize the importance of creating a sense of place and high-quality open spaces "that include Item"

5 Page 7 of 8 meeting places and urban squares that incorporate art, culture and heritage" (s. 5.3.7).

The Region also sets the requirements for Regional Centre secondary plans to include policies addressing the need for Public Art to be incorporated into major Regional and City buildings and to encourage the inclusion of public art in significant private sector developments.

Conclusion

The 7800 Jane Street Inc. Public Art Plan for implementing a signature program of Public Art expression located at the prominent VMC development site at the northwest corner of Jane Street and Highway 7 aligns with the principles identified in the Vaughan City-Wide Public Art Program and the recommendations outlined in the VMC Culture and Public Art Framework. It respects the urban design objectives for the VMC, to enhance the pedestrian experience, create memorable environments, enhance wayfinding, and establish a strong place identity that embodies the values and aspirations of the VMC. Supported by staff and the Vaughan Design Review Panel, the Plan complements the 7800 Jane Street development site and advances creative placemaking aspirations for the VMC by proposing the infusion of an ambitious program of contemporary works of art to animate and distinguish the urban design context.

Conforming to the guiding principles identified in the Vaughan City-Wide Public Art Program and the recommendations outlined in the VMC Culture and Public Art Framework, the 7800 Jane Street Inc. Public Art Plan is subject to ongoing evaluation by staff and the recommendations of the Vaughan Design Review Panel for its appropriateness for display in the public realm. City staff will continue to liaise with the Owner team and Public Art consultant to facilitate the execution of their Public Art Plan.

For more information, please contact: Sharon Gaum-Kuchar, Senior Art Curator, ext. 8088

Attachments

1. 7800 Jane Street Public Art Plan

Prepared by

Sharon Gaum-Kuchar, Senior Art Curator, ext. 8088 Gaston Soucy, Senior Manager, Planning and Urban Design, ext. 8266

Approved by

Nick Spensieri, City Manager

7800 Jane Street Public Art Plan

PROJECT NAME | 7800 JANE STREET
CITY OF VAUGHAN: DRP MEETING | MAY 25, 2023
DEVELOPER | 7800 JANE STREET INC
ARCHITECT | BDP QUADRANGLE
LANDSCAPE ARCHITECT | MBTW
CONSULTANT | BEN MILLS, PUBLIC ART MANAGEMENT

Table of Contents:

Table of Contents:	1
Indigenous Land Acknowledgment:	2
Project Description:	2
Public Art Requirement Reference:	6
Public Art Objectives and Goals:	
SITE IN CONTEXT	
ALIGNING WITH VMC CULTURE AND PUBLIC ART FRAMEWORK:	0
SITE IN CONTEXT DESCRIPTION:	
HISTORY OF THE AREA:	
PUBLIC ART OPPORTUNITIES AND SITE POTENTIAL:	
SITE PLAN:	3
SITE PLAN WITH PROPOSED PUBLIC ART LOCATIONS:	
Public Art Location 1: Highway 7 and Jane St.	5
Public Art Location 1 Description:	8
Public Art Location 2: Apple Mill Rd. Corner	9
Public Art Location 2 Description:	12
Public Art Location 3: Galleria	13
Public Art Location 3 Description:	15
BUDGET:	16
ARTIST SELECTION PROCESS:	17
MENTORSHIP OPPORTUNITY:	
Public Relations and Communication Strategy:	18
Jury:	18
Tentative Schedule:	20
APPENDIX A:	21

Indigenous Land Acknowledgment:

We respectfully acknowledge that the City of Vaughan is situated in the Territory and Treaty 13 lands of the Mississaugas of the Credit First Nation. We also recognize the traditional territory of the Huron-Wendat and the Haudenosaunee. The City of Vaughan is currently home to many First Nations, Métis and Inuit people today. We are grateful to have the opportunity to work and live in this territory.

Project Description:

7800 Jane Street Inc. (the Owner) is in the planning stages of developing 7800 Jane Street, a landmark new development in the heart of the Vaughan Metropolitan Centre in the City of Vaughan. The project, located on the northwest corner of Jane Street and Highway 7 is bounded by Apple Mill Road to the north and Jane Street/Edgely Pond and Park immediately to the east and will be a marquee mixed-use development designed by BDP Quadrangle with MBTW providing landscape design services.

The development will be comprised of two high-rise residential towers, 50 and 60 storeys respectively, along with a 17 storey midrise office tower connected by a 6 storey podium that is bisected by a grand pedestrian retail galleria mid-block running east-west. The project includes generous pedestrian clearways and ample open space along Jane St. and features spacious tree-lined boulevard planters extending along Highway 7 and Apple Mill Road. Both corners of the site act as bookends for the project and will allow for pedestrian flow in addition to being excellent future sites for potential public art interventions.

The mid-block pedestrian galleria will connect Jane St. to the newly built road to the west and will provide retail opportunities at grade within this space. Architectural lighting and design elements will enhance the space for users as well as provide a shortcut for commuters on route to the transit hub at the VMC.

The project aims to commence construction in 2024 and the public art would be installed by the end of construction.



Figure 1: Artist's Rendering Aerial View of 7800 Jane St Development

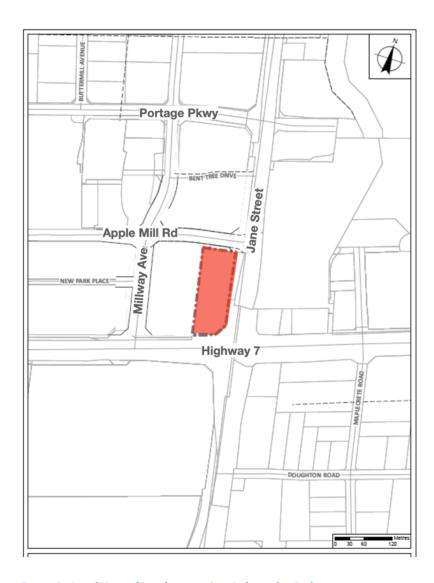


Figure 2: Aerial View of Development Site, Indicated in Red



Figure 3: Rendering from Local Road Frontage of 7800 Jane Street

Public Art Requirement Reference:

The following is an excerpt from the executed Section 37 Agreement between the Owner and the City of Vaughan: Section 4.3 (a):

"Prior to the issuance of the first below-grade Building Permit, the Owner shall file with the City the Letter of Credit. The amount of TWO MILLION ONE HUNDRED AND EIGHTY-FIVE THOUSAND DOLLARS (\$2,185,000.00) from the Letter of Credit shall be applied towards the Public Art Contribution, as security against the Owner's obligation to deliver the Public Art in accordance with this Agreement and the Public Art Agreement (to be entered into amongst the parties), to the City's satisfaction."

The Owner will follow the approved process outlined in the City-Wide Public Art Program as well as the VMC Cultural and Public Art Framework Final Report in the planning and implementation of the public art for the project.

Public Art Objectives and Goals:

- Commission a landmark public art installation at the corner of Jane St. and Highway 7.
- Commission a "bookend", complementary public art installation to the north at Jane St. and Apple Mill Rd.
- Enhance the pedestrian galleria space through the integration of public art.
- Provide a meaningful mentorship opportunity for an emerging artist from BIPOC community in Ontario.
- Consider the influence of Edgely Pond and Park and the Black Creek in the development of the public art.
- Optimize the use of privately owned and publicly accessible spaces to enhance the surrounding public realm in an accessible and creative way.
- Take into consideration the history of the area.
- Take into consideration the natural and native habitat of the area.
- Establish benchmarks for future public art projects in Vaughan.
- Ensure that the public art is durable and low maintenance

Site in Context

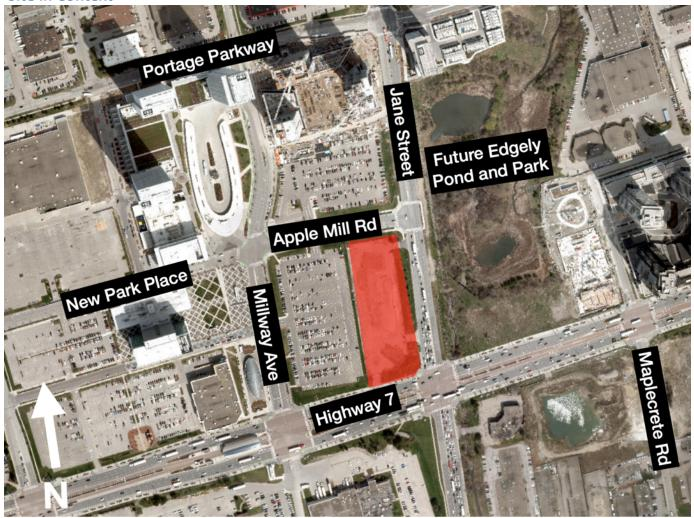


Figure 4: Site in Context, Development Site Noted in Red

Aligning with VMC Culture and Public Art Framework:

The future public art for the development will make a significant contribution to the City of Vaughan and be a benchmark for the VMC. In terms of the goals of the public art and as it relates to the strategic directions outlined in the VMC Culture and Public Art Framework, we believe that the public art at 7800 Jane St will achieve all four. Those goals are: 1) design and build great public and private space, 2) attract creative people and jobs, 3) create memorable experiences, and 4) build a recognizable VMC identity. The design of the development is exemplary and incorporates spaces that will be well-suited to public art expressions, and will attract creative people to live and work there. We also hope to create memorable experiences through the public art that will bring a distinct identity to the development and act as landmarks within the VMC area.



Site in Context Description:

The site is located between Highway 7 and Apple Mill Rd on Jane St with the future Edgely Pond and Park immediately adjacent to the east in the heart of the VMC and with the VMC Transit District to the south. Numerous developments are built or underway in the area and this burgeoning neighbourhood will soon be home to thousands of new residents. The Vaughan Metropolitan Centre Subway Station is immediately to the west of the site, providing convenient transit for future residents and people working in the area. The Expo 5 Condos are being developed to the east while the Transit City development is located to the north.

History of the Area:

The area now known as the City of Vaughan has been occupied by a number of Indigenous First Nations over the centuries and is now situated in the lands of the Mississaugas of the Credit First Nation. Evidence of human existence in the area dates back over 10,000 years, as the area falls within the Carrying Place Trail, a well-used trade route used by First Nations to connect Lake Ontario to Lake Simcoe. Having been used for trade since at least 1500, the "Humber Portage" was also a way for travellers to avoid navigating the unpredictable Humber River. Originally named "Cobechenonk", an Indigenous term of the Anishinaabe which means "leave the canoes and go back", it was later renamed by then-Lieutenant-Governor John Graves Simcoe after the Humber estuary in England.

By this time the area had been established by two prominent Iroquoian villages along the Humber River and the Black Creek. These communities served as trading posts for travellers along the trail as well as from the St Lawrence and the Mississippi Rivers. By the latter part of the century, small scale agricultural crops of tobacco, beans, squash, and corn, to name a few began to take hold and more permanent villages were established.

By the time of first contact with European settlers in the 17th century, many of the First Nations in the area began moving north towards Lake Simcoe and Georgian Bay, it is believed. Ultimately, this led to the spread of diseases such as smallpox and measles which devastated these communities. Further conflicts arose and battles were fought during the middle part of the 1600's and the area was evidently largely abandoned aside from sporadic settlements of French fur traders and allied Iroquois settlers. By the 1700's the area was again populated by Algonkian, Ojibwa, and Mississauga hunters and trappers from the north. By 1758 a large tract of land was sold by the Mississaugas to the British government followed by what is known as the Toronto Purchase in 1787.

Around 1800, the area around what is now Jane St. and Highway 7 became a rural farming community known as Edgeley. Many of these settlers came from Pennsylvania and brought with them various skills needed in a frontier-like settlement. They also brought with them apple seeds which they planted in the area along with other fruit trees and crops.

With the boom of industry and population growth in the middle part of the 20th century, the area became home to a diverse population of immigrants from parts of Europe and Asia. Currently there are over 100 languages spoken in the City of Vaughan.

Public Art Opportunities and Site Potential:

The three public art zones are noted in the site plan above in pink. These areas each provide unique opportunities for the artists to address and integrate their public art concepts into their sites. The selection of these locations has been based on a number of factors, including:

- High visibility
- Public accessibility
- High pedestrian traffic
- Sufficient space for impactful public art installations
- Locations are within private property (therefore not the responsibility of the City)
- Will not impede pedestrian traffic along Jane St.
- · Create way-finding opportunities at important intersections across the site
- Equitably distribute public art throughout the site in publicly accessible areas
- Highlight major transit routes within the VMC
- Complements and reinforces goals of the VMC Cultural Framework Study and Public Art Policy, 2015

As noted above, these locations are within the Owner's property and will not be the responsibility of the City. The sites will be highly active in terms of pedestrian traffic and vehicular traffic and will be visible from many directions. These art locations will also help reinforce and be highly complementary to the goals of the VMC Cultural Framework Study and Public Art Policy (2015) as well as the City-Wide Public Art Program for the City of Vaughan.

The intention is to commission three separate artists/artist teams for the three respective sites.

The artists will have the opportunity to work with the design architect and landscape architect to integrate their artworks within their respective locations in order to achieve cohesive but distinct contemporary public art expressions. The form and scale of the future artworks will be appropriate for the development in order to create a harmonious expression, blending art and design, while delivering a new series of landmarks in the City of Vaughan.

The Owner would like to emphasize that these locations provide highly visible, publicly-accessible sites for public art, which will feature prominently for the overall development and will also act as highly-visible expression of contemporary art for the community. These locations are accessible to all, either physically and/or visually, and will be highly-impactful features of the development.

Site Plan:



Figure 5: Site Plan of 7800 Jane Street

Site Plan with Proposed Public Art Locations:



Figure 6: Site Plan with Art Locations Noted in Pink and Numbered in Green

Public Art Location 1: Highway 7 and Jane St.



Figure 7: Close up View of Art Location 1 in Plan




Figure 8: Rendered View of Location 1 Looking Northwest



Figure 9: Rendered View of Location 1 Looking Northeast

Public Art Location 1 Description:

The corner of Jane St. and Highway 7 allows for a landmark sculptural public art expression as it sits at a major intersection in the heart of the VMC and will act as a beacon for the development. This area will be highly active both visually and physically with building and retail signage, advertising, architectural design features in addition to vehicular and pedestrian traffic past the area constantly. Because of this, and because this is largely the "front door" to the overall development, the public art should feature prominently amongst all this activity. This location will be the primary art location where a larger portion of the public art budget will be expended as it is the most prominent and active location on the development site.

A singular large scale sculptural work of art or a series of sculptural works may highlight this space and be a welcoming beacon for the development, however other forms and media other than sculpture may be considered for this site.

Artists may draw upon a variety of sources for inspiration in developing their concept for the site. Whether it's the natural forms of Edgely Pond and Park and the Black Creek, the pre-colonial histories of Indigenous Peoples (where appropriate and with the necessary permissions), the early days of agriculture and industry, or the post war boom in population growth and diversity, the artists will have a lot to draw upon in the development of their concepts. A precedent example of our approach to this site can be found in Appendix A.

Public Art Location 2: Apple Mill Rd. Corner



Figure 10: Close up View of Location 2 in Plan



Figure 11: View of Location 2 from Edgely Pond and Park Looking West




Figure 12: View of Location 2 Looking Southwest

Public Art Location 2 Description:

This location also allows for a sculptural expression of public art at the corner of Jane St. and Apple Mill Road. While not as prominent an intersection as Location 1, this site will create a "bookend" opportunity for an artist to address. Whether it is a sculptural intervention or potentially an integrated work of public art, there are a variety of ways to address this location in a creative and thoughtful way. The goal is to commission a great work of contemporary art that works in terms of scale and visibility as well as durability and maintainability. This location will be viewed as the secondary art location. While a very active and prominent location, it is less so than Location 1 therefore a smaller portion of the budget will be expended here.

Other potential artistic interventions may include, but are not limited to:

- Permeable, artist designed panels which do not hinder sightlines or block views or create hiding spots
- Canopy features designed by an artist
- Seating features designed by an artist
- Artist-designed way-finding elements
- Paving or landscape elements designed by an artist
- Artwork integrated into the built form of the project

There are a multitude of opportunities for the artist to consider for this site and inspiration may be drawn from a variety of sources, which will be provided in the finalist candidate brief for the artists, in addition to their own research on the surrounding area. A precedent example of our approach to this site can be found in Appendix A.

Public Art Location 3: Galleria




Figure 13: Close up of Location 3 in Plan



Figure 14: Rendered view of Location 3 and Galleria

Public Art Location 3 Description:

The pedestrian galleria space will allow for an immersive public art opportunity for an artist to address. This location likely will not allow for a substantial sculptural installation of any sort due to the pedestrian/public accessibility and to allow for access to the retail spaces, in addition to seating and other site amenities. However, this site does allow for an artist to work with the architecture and design team to incorporate an integrated art program within the space in order to bask the visitors to this space with a series of artistic interventions. The artwork may take the form of, but not limited to:

- Artist-designed lighting
- Integrated sculptural interventions
- Two-dimensional artwork integrations
- Artist designed building features
- Artist-designed paving
- Artist designed functional elements
- Others forms of expression

Seasonality may also be incorporated into the programming of the public art for this location, depending on the medium of the artwork. In the terms of reference/competition brief for this location, the Owner will note their desire to have evolving seasonal elements/relationships to increase the dynamism of the space and create intrigue for the community. A precedent example of our approach to this site can be found in Appendix A. As this location is the least prominent in terms of visibility and activity, in comparison to Locations 1 and 2, as well as restrictive in terms of opportunities, this location will utilize the smallest portion of the art budget.

Budget:

Total Public Art Budget:	\$2,185,000
Administration Allowance, including Competition Administration through selection of Art¹:	10%
Public Art Design, Supply, Fabrication, Installation, including Construction Coordination, Site Preparation, and Contingency ² :	80%
Maintenance Endowment:	10%

¹ Including: preparation of Public Art Plan, presentation to PAC, planning and administration of call to artists, assistance in short listing final candidates, preparation of Finalist Brief, artist concept fees, jury honoraria, management of technical reviews, management of jury sessions, assistance in preparation of artist agreements, post completion conferences with Owner and any other stakeholders, in addition to other activities. Any unspent funds will be deployed towards Public Art Design, Supply, Fabrication, Installation, including Construction Coordination, Site Preparation, and Contingency.

²Including: Architectural, electrical and structural engineering fees for review of designs and provision of stamped drawings, assistance in preparation and issuance of fabrication tenders for art if requested by artist(s), site preparation including provision of structural supports or foundations for artwork, electrical supply and hook-up, ESA inspections and/or other elements directly required to implement the artwork on site (as required).

Artist Selection Process:

A two-stage Invitational public art competition is proposed for this project and summarized below.

Stage One: Open and Invitational Request for Credentials (RFQ)

The RFQ will be prepared and circulated on newswire and social media services (such as Akimbo or EFlux) inviting professional artists to submit their CV and images of past work in order to be considered for the project. Special attention will be made towards engaging BIPOC artists and community/arts organizations which work with these various communities. These RFQ submissions will be reviewed and assessed by the art consultant and Owner team in order to determine a shortlist of artists who will be paid an honorarium to create artwork concepts for consideration. This stage will also help build excitement regarding the future public art for the site and to help inform the public well in advance of it's arrival.

Stage Two: Finalist Brief and Competition

A finalist brief will be prepared and sent to the shortlist of artists selected. Up to date architectural information, available 3D files, renderings, detailed neighbourhood context and history of the surrounding area, among other information, will be included in this brief in order to best assist the artists in their concept development. The artists will then prepare detailed concepts for which they will be paid an honorarium. Submissions will then be reviewed by Owner team and jury in order to determine a preferred concept and award the commission.

The winning artist will be individually contracted by the Owner to develop the public art and to work with the project consulting team (developer, project managers, consulting engineers and art consultant). The mentorship candidate will also take part in the Jury session as an observer in order to gain a better understanding of the public art selection process. Once the awarded artists are under contract, a press release will be issued to act as the next stage of public relations for the project and help inform the public and generate more excitement.

Mentorship Opportunity:

A mentorship opportunity will also be offered for an emerging BIPOC artist to take part in learning the public art planning, competition, fabrication, and coordination process. This artist will be mentored by the public art consultant team and will take part in educational sessions with them as well as certain project-oriented meetings to gain a better grasp of the

various steps taken in realizing a public art installation. The mentored artist will be chosen by the public art consultant and Owner team based on applications received from an Open and Invitational Call for Credentials, where we will note this opportunity for less-experienced artists. Specific consideration will be taken for artists who live and work in Ontario. An honorarium of \$25,000.00 will be paid to the mentored artist and will be drawn from the public art contribution.

Public Relations and Communication Strategy:

Throughout the public art competition process the Owner will make periodic announcements/press releases regarding the progress of the public art for 7800 Jane St. First, when the RFC is posted online to solicit applications from artists will be the first step in this program and will help build enthusiasm for the project as well as inform the public that public art will be a part of the site. Second, when the public art jury have awarded the winning artists and all of them are under contract with the Owner, another press release will be issued, informing the community of who will be creating artworks for the project along with some information about the respective artists and how they developed their concepts. Third, in advance of the installations of the artworks for the three locations, another press release (or press releases, depending on the timing of each installation) will be issued showing the artistic concepts for the respective sites. The reason we delay the unveiling of the artists concepts is in the event of potential changes/adjustments to the respective artworks from when they are selected to when they are actually fabricated and ready to install. It is also to build excitement for the artworks and not reveal too much information "too early" in case changes or engineering adjustments are required and to be as accurate as possible. Lastly, the Owner intends to host an unveiling event upon project completion where there will be opportunities to promote the artwork as well as the positive impacts they have in growing the public art collection of the City of Vaughan and the VMC.

Jury:

The jury will be comprised of five (5) members, drawn from the following pool of candidates, which will include at least one Owner representative:

- Brandon Vickerd, Artist and Professor at York University
- Sarah Milroy, arts Writer and Chief Curator at McMichael Canadian Art Collection
- Gaetane Verna, Former Director of The Power Plant Contemporary Art Gallery
- Julia Dault, Artist
- Jane Hutchinson, RBC Art Collection
- Chief Lady Bird, Artist

- Yasin Osman, Artist
- · Asad Reza, Curator and Arts Writer
- Rebecca Baird, Artist
- Community Representative
- One Owner representative

The jury will be comprised of a majority of outside Art Experts, with at least one member being an Artist, one member that either lives or works in the Ward, and one member of the Owner/Development team. The outside Art Experts will be each paid an honorarium of \$500.00 for their time in taking part in the jury session.

The outside artist/art expert jurors will make up the majority of the jury composition in relation to the Owner. These jurors will be chosen based on availability as well their level of interest in taking part in the jury process for the project, and will be selected by the Art Consultant and Owner team.

These candidates were chosen based on a number of reasons, including but not limited to: their location, knowledge of the surrounding area, knowledge of contemporary art, their work in the GTA, their artistic practice, and in their experience in working on public art projects. Jurors with no public art experience have also been included in order to introduce them to the public art jurying process and train up the next generation.

Tentative Schedule:

DRP Presentation: May 25, 2023

Community Council:

City Council:

Committee of the Whole 2:

Based on approvals

Based on approvals

September 19, 2023

Public Art Agreement: TBD (aligned with relevant development planning trigger)

Competition Commences: TBD, based on construction commencement

Artist Selection: TBD
Artwork Fabrication: TBD
Completion: TBD

Appendix A:




Figure 15: Location 1 Precedent Example. Dream House by Phaophanit & Oboussier @ ICE Condos, Toronto




Figure 16: Location 2 Precedent Example. Don't Hate the Player by Niall McClelland, Toronto

