ATTACHMENT NO. 1

CONDITIONS OF APPROVAL

DRAFT PLAN OF SUBDIVISION FILE 19T-17V013 ("THE PLAN") NULOOK DEVELOPMENT INC. ("THE OWNER") PART OF LOT 27, CONCESSION 3, CITY OF VAUGHAN

THE CONDITIONS OF THE COUNCIL OF THE CITY OF VAUGHAN (THE "CITY")
THAT SHALL BE SATISFIED PRIOR TO THE RELEASE FOR REGISTRATION OF
DRAFT PLAN OF SUBDIVISION FILE 19T-17V013 ("THE PLAN"), ARE AS
FOLLOWS:

The Owner shall satisfy the following conditions:

- 1. The Conditions of Approval of the City of Vaughan as set out on Attachment No. 1a).
- 2. The Conditions of Approval of York Region as set out on Attachment No. 1b) and dated February 12, 2018.
- 3. The Conditions of Approval of the Toronto and Region Conservation Authority ("TRCA") as set out on Attachment No. 1c) and dated July 25, 2018.
- 4. The Conditions of Approval of Alectra Utilities Corporation (formerly "Power Stream") as set out on Attachment No. 1d) and dated November 27, 2017.
- 5. The Conditions of Approval of Enbridge as set out on Attachment No. 1e) and dated November 27, 2017.
- 6. The Conditions of Approval of Bell Canada as set out on Attachment No. 1f) and dated November 24, 2017.

Clearances

- 1. The City shall advise that the Conditions on Attachment No. 1a) have been satisfied and the clearance letter shall include a brief statement detailing how each condition has been met.
- York Region shall advise that the Conditions on Attachment No. 1b) have been satisfied and the clearance letter shall include a brief statement detailing how each condition has been met.
- The Toronto and Region Conservation Authority shall advise that the Conditions on Attachment No. 1c) have been satisfied and the clearance letter shall include a brief statement detailing how each condition has been met.

- Alectra Utilities Corporation shall advise that the Conditions on Attachment No.
 1d) have been satisfied and the clearance letter shall include a brief statement detailing how each condition has been met.
- 5. Enbridge shall advise that the Conditions on Attachment No. 1e) have been satisfied and the clearance letter shall include a brief statement detailing how each condition has been met.
- 6. Bell Canada shall advise that the Conditions on Attachment No. 1f) have been satisfied and the clearance letter shall include a brief statement detailing how each condition has been met.

ATTACHMENT NO. 1a)

CONDITIONS OF DRAFT PLAN APPROVAL

DRAFT PLAN OF SUBDIVISION FILE 19T-17V013 ("THE PLAN")
NULOOK DEVELOPMENT INC. ("THE OWNER")
PART OF LOT 27, CONCESSION 3, CITY OF VAUGHAN (THE "CITY")

CONDITIONS OF APPROVAL

- 1. The Plan shall relate to the Draft Plan of Subdivision, prepared by Humphries Planning Group Inc., Drawing Number A1, dated May 4, 2018.
- 2. The lands within this Plan shall be appropriately zoned by a Zoning By-law which has come into effect in accordance with the provisions of the *Planning Act*.
- 3. The Owner shall pay any and all outstanding application fees to the Development Planning Department, in accordance with the in-effect Tariff of Fees By-law.
- 4. The Owner shall enter into a subdivision agreement with the City of Vaughan to satisfy all conditions, financial or otherwise of the City, with regard to such matters as the City may consider necessary, including payments of development levies, the provisions of roads and municipal services, landscaping and fencing. The said agreement shall be registered against the lands to which it applies.
- 5. The road allowance included within the Plan shall be dedicated as public highways without monetary consideration and free of all encumbrances.
- 6. The road allowance included within the Plan shall be named to the satisfaction of the City and the Regional Planning Department.
- 7. The road allowance included in the Plan shall be designed in accordance with the City's standards for road and intersection design, temporary turning circles, daylighting triangles, and 0.3 metre reserves. The pattern of the road and the layout of lots and blocks shall be designed to correspond and coincide with the pattern and layout of abutting developments.
- 8. Any dead ends or open sides of road allowances created by the Plan of subdivision shall be terminated in 0.3 metre reserves, to be conveyed to the City without monetary consideration and free of all encumbrances, to be held by the City until required for future road allowances or development of adjacent lands.
- 9. The Owner shall agree in the subdivision agreement that construction access shall be provided only in a location approved by the City and the Region of York.

- 10. Prior to final approval of the Plan, the Owner shall provide easements as may be required for utility, drainage or construction purposes shall be granted to the appropriate authority(ies), free of all charge and encumbrance.
- 11. Prior to final approval, a soils report prepared at the Owner's expense shall be submitted to the City for review and approval. The Owner shall agree in the subdivision agreement to carry out, or cause to carry out, the recommendations including pavement design structure for ideal and non-ideal conditions to the satisfaction of the City.
- 12. Prior to the initiation of grading, and prior to the registration of the Plan or any phase thereof, the Owner shall submit to the City for review and approval the following:

A detailed engineering report that describes the storm drainage system for the proposed development within this draft plan, which report shall include:

- a) plans illustrating how this drainage system will tie into surrounding drainage systems, and indicating whether it is part of an overall drainage scheme, how external flows will be accommodated, and the design capacity of the receiving system;
- b) the location and description of all outlets and other facilities;
- c) storm water management techniques which may be required to control minor or major flows; and
- d) proposed methods of controlling or minimizing erosion and siltation onsite and in downstream areas during and after construction.

The Owner shall agree in the subdivision agreement to carry out, or cause to carry out, the recommendations set out in any and all of the aforementioned reports to the satisfaction of the City.

- 13. The Owner shall agree in the subdivision agreement that no Building Permits will be applied for or issued until the City is satisfied that adequate road access, municipal water supply, sanitary sewers, and storm drainage facilities are available to service the proposed development.
- 14. Prior to final approval of the Plan, the Owner shall pay its proportionate share of the cost any external municipal services, temporary and/or permanent built or proposed, that have been designed and oversized by others to accommodate the development of the Plan, including but not limited to:

- a) contribution to the storm pond and services in the Mackenzie Ridge Subdivision File 19T-03V11; and
- b) services in Block 12, to the satisfaction of the City.
- 15. Prior to final approval of the Plan, the Owner shall make the necessary arrangements at the expense of the Owner for the relocation of any utilities required by the development of the Plan to the satisfaction of the City.
- 16. The Owner shall agree in the subdivision agreement to design, purchase material and install a streetlighting system in the Plan in accordance with City Standards and specifications. This Plan shall be provided with decorative streetlighting to the satisfaction of the City.
- 17. The Owner shall agree that all Lots or Blocks to be left vacant shall be graded, seeded, maintained and signed to prohibit dumping and trespassing.
- 18. The Owner shall agree in the subdivision agreement to maintain adequate chlorine residuals in the watermains within the Plan after successful testing and connection to the potable municipal water system and continue until such time as determined by the City or until assumption of the Plan. In order to maintain adequate chlorine residuals, the Owner will be required to retain a licensed water operator to flush the water system and sample for chlorine residuals on a regular basis determined by the City. The Owner shall be responsible for the costs associated with these activities including the metered consumption of water used in the program.
- 19. The Owner shall cause the following warning clauses to be included in a schedule to all offers of purchase and sale, or lease for all lots/blocks within the entire Plan:
 - a) "Purchasers and/or tenants are advised that the planting of trees on City boulevards in front of residential units is a requirement of the City and a conceptual location Plan is included in the subdivision agreement. While every attempt will be made to plant trees as shown, the City reserves the right to relocate or delete any boulevard tree without further notice.
 - The City has not imposed an amount of a tree fee or any other fee, which may be charged as a condition of purchase for the planting of trees. Any tree fee paid by purchasers for boulevard trees does not guarantee that a tree will be planted on the boulevard in front or on the side of the residential dwelling."
 - b) "Purchasers and/or tenants are advised that proper grading of all lots in conformity with the Subdivision Grading Plans is a requirement of this subdivision agreement.

The City has taken a Letter of Credit from the Owner (Subdivision Developer) for the security to ensure all municipal services including, but not limited to lot grading, are constructed to the satisfaction of the City. Direct cash deposit from the Purchasers to the City and/or Owner, for lot grading purposes, is NOT a requirement of this subdivision agreement. The City of Vaughan does not control the return of such deposits and purchasers/tenants must direct inquiries regarding this return to their vendor/landlord."

- c) "Purchasers and/or tenants are hereby put on notice that the Telecommunications Act and the Canadian Radio and Telecommunication Commission ("CRTC") authorize telephone and telecommunication facilities and services to be provided by telecommunication carriers other than traditional carriers for such services and that purchasers and tenants are advised to satisfy themselves that such carriers servicing the lands provide sufficient service and facilities to meet their needs."
- d) "Purchasers and/or tenants are advised that driveway widths and curb cut widths are governed by City of Vaughan Zoning By-Law 1-88, as amended, as follows:
 - i) The maximum width of a driveway shall be 6 m measured at the street curb, provided circular driveways shall have a maximum combined width of 9 m measured at the street curb.
 - ii) Driveway in either front or exterior side yards shall be constructed in accordance with the following requirements:

Lot Frontage	Maximum Width
_	of Driveway
6.0 - 6.99 m ¹	3.5 m
7.0 - 8.99 m ¹	3.75 m
9.0-11.99 m ¹	6.0 m
12.0 m and	6.0 m
greater ²	

¹The Lot Frontage for Lots between 6.0 – 11.99m shall be comprised of a Minimum of 33% Landscaped Front or Exterior side yard and a minimum sixty percent (60%) of the Minimum Landscaped Front or Exterior side yard shall be soft landscaping in accordance with Paragraph 4.1.2.

²The Lot Frontage for Lots 12.0m and greater shall be comprised of a Minimum of 50% Landscaped Front or Exterior side yard and a minimum sixty percent (60%) of the Minimum Landscaped Front or

Exterior side yard shall be soft landscaping in accordance with Paragraph 4.1.2."

- e) "Purchasers and/or tenants are advised that despite the inclusion of noise control features within both the development area and the individual building units, noise levels, including from construction activities, may be of concern and occasionally interfere with some activities of the building occupants."
- f) "Purchasers and/or tenants are advised that fencing and/or noise attenuation features along the lot lines of Lots and Blocks abutting public lands, including public highway, laneway, walkway or other similar public space, is a requirement of this subdivision agreement and that all required fencing and barriers shall be constructed with all fencing materials, including foundations, completely on private lands and totally clear of any 0.3m reserve, as shown on the Construction Drawings."
- g) "Purchasers and/or tenants are advised that fencing along the lot lines of Lots and Blocks abutting public lands is a requirement of this subdivision agreement and that all required fencing, noise attenuation feature and barriers shall be constructed with all fencing materials, including foundations, completely on private lands and totally clear of any 0.3 metre reserve, as shown on the Construction Drawings.

The City has taken a Letter of Credit from the Owner (Subdivision Developer) for the security to ensure all fencing including, but not limited to privacy fencing, chain link fencing and acoustic fencing, are constructed to the satisfaction of the City. Direct cash deposit from the Purchasers to the City and/or Owner, for fencing, is NOT a requirement of this subdivision agreement.

The maintenance of the noise attenuation feature or fencing shall not be the responsibility of the City, or the Region of York and shall be maintained by the Owner until assumption of the services of the Plan. Thereafter, the maintenance of the noise attenuation feature or fencing shall be the sole responsibility of the lot Owner. Landscaping provided on Regional Road right-of-ways by the Owner or the City for aesthetic purposes shall be approved by the Region and maintained by the City with the exception of the usual grass maintenance."

h) "Purchasers and/or tenants are advised that this plan of subdivision is designed to include rear lot catchbasins. The rear lot catchbasin is designed to receive and carry only clean stormwater. It is the home Owner's responsibility to maintain the rear lot catchbasin in proper working condition by ensuring that the grate is kept clear of ice, leaves and other debris that would prevent stormwater from entering the catchbasin. The

rear lot catchbasins are shown on the Construction Drawings and the location is subject to change without notice."

i) "Purchasers and/or tenants are advised that the Owner (Subdivision Developer) has made a contribution towards recycling containers for each residential unit as a requirement of this subdivision agreement. The City has taken this contribution from the Owner to off-set the cost for the recycling containers, therefore, direct cash deposit from the Purchasers to the Owner for recycling containers purposes is not a requirement of the City of Vaughan. The intent of this initiative is to encourage the home Purchasers to participate in the City's waste diversion programs and obtain their recycling containers from the Joint Operation Centre (JOC), 2800 Rutherford Road, Vaughan, Ontario, L4K 2N9, (905) 832-8562; the JOC is located on the north side of Rutherford Road just west of Melville Avenue."

Any additional warning clause as noted in the subdivision agreement shall be included in all Offers of Purchase and Sale or Lease for all Lots and/or Blocks within the Plan to the satisfaction of the City.

- 20. The Owner shall cause the following to be displayed on the interior wall of the sales office, information approved by the City, prior to offering any units for sale, to be monitored periodically by the City, and no Building Permit shall be issued for a sales office or model home, or a residential unit until such information is approved by the City of Vaughan:
 - the Neighbourhood Plan for the broader area, showing surrounding land uses, arterials/highways, railways and hydro lines etc.;
 - the location of street utilities, community mailboxes, entrance features, fencing and noise attenuation features, together with the sidewalk plan approved in conjunction with draft plan approval;
 - the location of parks, open space, stormwater management facilities and trails;
 - the location of institutional uses, including schools, places of worship, community facilities;
 - the location and type of commercial sites;
 - colour-coded residential for townhouses
 - the following notes in BOLD CAPITAL TYPE on the map:

"For further information, on proposed and existing land uses, please call or visit the City of Vaughan Planning Department, at 2141 Major Mackenzie Drive, (905) 832-8585."

"For detailed grading information, please call the developer's engineering consultant, (name) at ".

"This map is based on information available as of (date of map), and may be revised or updated without notification to purchasers."

[In such circumstances, the Owner is responsible for updating the map and forwarding it to the City for verification.]

- 21. Where the Owner proposes to proceed with the construction of a model home(s) prior to registration of the Plan, the Owner shall enter into an agreement with the City, setting out the conditions, and shall fulfill relevant conditions of that agreement prior to issuance of a Building Permit.
- 22. The Owner shall prepare a noise report at the Owner's expense and shall be submitted to the City for review and approval. The Owner shall agree in the subdivision agreement to carry out, or cause to carry out, the noise consultant recommendations in the report to the satisfaction of the City.
- 23. The Owner shall agree in the subdivision agreement to convey any lands and/or easements, free of all costs and encumbrances, to the City that are necessary to construct the municipal services for the Plan, which may include any required easements and/or additional lands within and/or external to the Draft Plan, to the satisfaction of the City.
- 24. The Owner acknowledges that the final engineering design(s) may result in minor variations to the Plan (e.g. in the configuration of road allowances and lotting, number of lots etc.), which may be reflected in the final Plan to the satisfaction of the City.
- 25. The Owner shall agree in the subdivision agreement to convey Block 11 to the City for the walkway purpose free of all costs and encumbrances, to the satisfaction of the City.
- 26. The Owner shall agree in the subdivision agreement to convey Block 12 to York Region for 0.3m reserve free of all costs and encumbrances, to the satisfaction of the City.
- 27. Prior to final approval of the Plan, a Water Supply Analysis Report shall be submitted to the satisfaction of the City which shall include a comprehensive water network analysis of the water distribution system and shall demonstrate that adequate water supply for the fire flow demands is available for the Plan.
- 28. Prior to final approval of the Plan and/or commencement of construction within the Plan, the Owner shall submit a detailed hydrogeological impact study for the review and approval of the City that identifies, if any, local wells that may be influenced by construction and, if necessary, outline a monitoring program to be undertaken before, during and after construction of the subdivision.

- 29. Prior to final approval of the Plan, and/or conveyance of land, and/or any initiation of grading or construction, the Owner shall implement the following to the satisfaction of the City:
 - a) Submit a Phase One Environmental Site Assessment ("ESA") report and, if required and as applicable, a Phase Two ESA, Remedial Action Plan ("RAP"), Phase Three ESA report in accordance with Ontario Regulation ("O. Reg.") 153/04 (as amended) for the lands within the Plan. The sampling and analysis plan prepared as part of the Phase Two ESA, Phase Three ESA, and RAP shall be developed in consultation with the City, implemented, and completed to the satisfaction of the City.
 - b) Should a change to a more sensitive land use as defined under O. Reg. 153/04 (as amended) or remediation of any portions of lands within the Plan be required to meet the applicable Standards set out in the Ministry of the Environment, Conservation and Parks ("MOECP") document "Soil, Ground Water and Sediment Standards for Use under Part XV.1 of the Environmental Protection Act" (as amended), submit a complete copy of the satisfactory registration of the Record(s) of Site Condition ("RSCs") filed on the Environmental Site Registry including the acknowledgement letter from the MOECC, covering all the lands within the Plan.
 - c) Submit a signed and stamped certificate letter prepared by the Owner's Environmental Qualified Person/Professional stating that they covenant and agree that all lands within the Plan and any lands and easements external to the Plan to be dedicated to the City and the Region were remediated in accordance with O. Reg. 153/04 (as amended) and the accepted RAP (if applicable), are suitable for the intended land use, and meet the applicable Standards set out in the MOECP document "Soil, Ground Water and Sediment Standards for Use under Part XV.1 of the Environmental Protection Act" (as amended).
 - d) Reimburse the City for the cost of the peer review of the ESA reports and RAP, as may be applicable.
- 30. For park/open space block(s) that are being conveyed to the City, prior to final approval of the Plan, and/or conveyance, and/or release of applicable portion of the Municipal Services Letter of Credit, the Owner shall implement the following to the satisfaction of the City:
 - a) Submit a Phase Two Environmental Site Assessment (ESA) report in accordance with Ontario Regulation ("O. Reg.") 153/04 (as amended) assessing all park/open space block(s) in the Plan for contaminants of concern to the satisfaction of the City. On-site sampling of the park/open space block(s) shall be conducted only after the City has certified the rough grading of the park/open space block(s), but prior to the placement

- of topsoil and landscaping. The sampling and analysis plan prepared as part of the Phase Two ESA shall be developed in consultation with the City, implemented, and completed to the satisfaction of the City.
- b) Should remediation of any portions of the park/open space block(s) within the Plan be required to meet the applicable Standards set out in the Ministry of the Environment, Conservation and Parks ("MOECP") document "Soil, Ground Water and Sediment Standards for Use under Part XV.1 of the Environmental Protection Act" (as amended), submit a Remedial Action Plan ("RAP") and a complete copy of the satisfactory registration of the Record(s) of Site Condition ("RSCs") filed on the Environmental Site Registry including the acknowledgement letter from the MOECC, covering the remediated park/open space block(s) within the Plan.
- c) Submit a signed and stamped certificate letter prepared by the Owner's Environmental Qualified Person/Professional (QP) stating that they covenant and agree that the park/open space block(s) to be dedicated to the City were remediated in accordance with O. Reg. 153/04 (as amended) and the accepted RAP (if applicable), are suitable for the intended land use, and meet the applicable Standards set out in the MOECP document "Soil, Ground Water and Sediment Standards for Use under Part XV.1 of the Environmental Protection Act" (as amended).
- d) Reimburse the City for the cost of the peer review of the ESA reports and RAP, as may be applicable.
- 31. The Owner shall agree in the subdivision agreement to include following warning statements, in wording satisfactory to the City, in all agreements of Purchase and Sale/or tenants within the Plan:
 - a) landfill:
 - "Purchasers and/or tenants are advised that the City of Toronto owned and operated a landfill within 4 kilometres of the property and the facility is now closed and will be redeveloped into a passive park."
 - b) Oak Ridges Moraine:

"Purchasers and/or tenants are advised that the Plan lies within the boundary of the Oak Ridges Moraine as defined through the Oak Ridges Moraine Conservation Plan, April 22, 2002."

- 32. Prior to final approval of the Plan, the City and Region of York shall confirm that adequate water supply and sewage treatment capacity are available and have been allocated to accommodate the Plan.
- 33. Prior to initiation of grading or stripping of topsoil and prior to final approval of the Plan, the Owner shall prepare and implement a detailed erosion and sedimentation control plan(s) addressing all phases of the construction of the municipal services and house building program including stabilization methods, topsoil storage locations and control measures to the satisfaction of the City. The Owner shall prepare the erosion and sediment control plan(s) for each stage of construction (pre-stripping/earthworks, pre-servicing, post-servicing) in accordance with the TRCA Erosion and Sediment Control Guidelines for Urban Construction, dated December 2006 and implement a monitoring and reporting program to the satisfaction of the City.
- 34. Prior to the initiation of the grading or striping of top soil and final approval, the Owner shall submit a top soil storage Plan detailing the location, size, slopes stabilization methods and time period, for the review and approval by the City. Top soil storage shall be limited to the amount required for final grading, with the excess removed from the site, and shall not occur on the either park or school blocks.
- 35. Prior to final approval, the Owner shall not remove any vegetation or topsoil or start any grading of the lands, without a fill permit issued by the City, and a development agreement, if necessary.
- 36. The Owner shall agree in the subdivision agreement to decommission any existing wells and driveways on the Plan in accordance with all applicable provincial legislation and guidelines and to the satisfaction the City.
- 37. The Owner shall pay all cost associated with the release of the City easements on Blocks 33 to 36 inclusive, on 65M-3821, registered as YR-648046 to the satisfaction of the City.
- 38. The Owner shall receive permission to enter from the Owners of Lots 16 to 19 inclusive, to enter into Blocks 33 to 36 inclusive, on 65M-3821 to decommission the temporary turning circle to the satisfaction of the City.
- 39. Prior to the City releasing Instrument No. YR-648046 (easement for temporary turning circle purposes) against Blocks 33, 34, 35 and 36, a section 118 restriction shall be registered against each of Lots 16, 17, 18 and 19 together with each of Blocks 33, 34, 35 and 36, respectively.
- 40. The Owner shall remove the existing cul-de-sac on Mapledown Way external to the Plan and reinstate the road as per the approved construction drawings and to

the satisfaction of the City. The front yards and driveways shall be re-established to match the existing conditions and materials.

- 41. The Owner shall agree in the subdivision agreement to conduct a preconstruction survey which shall include, but not be limited to, an inventory of the existing municipal right-of-way of Mapledown Way. The Owner shall provide a copy of this pre-construction survey to the City prior to commencement of construction. All driveways, fences, trees, and any other private properties damaged during construction to be replaced/reinstated to original conditions or better at the Owner's expense, to the satisfaction of the City.
- 42. Prior to final approval, the owner shall provide a detailed tree preservation study to the satisfaction of the City. The study shall include an inventory of all existing trees, assessment of significant trees to be preserved and proposed methods of tree preservation based on the arborist report recommendations.
 - i) In addition, the study shall quantify the value of the tree replacements using the Urban Design Tree Replacement Valuation outlined in the City's Tree Protection Protocol;
 - ii) The Owner shall not remove trees without written approval by the City;
 - iii) The Owner shall enter into a tree protection agreement which will form a condition of the draft plan approval.
- 43. Prior to the landscape plan review by Urban Design staff, a fee shall be provided by the owner to the Development Planning Department in accordance with the ineffect Tariff of Fees for Vaughan Planning Applications Landscape Plan Review.
 - i) This fee will include staff's review and approval of proposed streetscaping/ landscaping within the development (including but not limited to urban design guidelines, landscape master plan, architectural design guidelines, perfect submission landscape architectural drawings, stormwater management pond planting plans, natural feature edge restoration/ management plans), and tree inventory/preservation/removals plans.
 - ii) In addition, a fee will be applied for each subsequent inspection for the start of the guaranteed maintenance period and assumption of the development by the City.
- 44. Prior to final approval, the Owner shall prepare an urban design brief. The document shall address but not be limited to the following issues:
 - Architectural design guidelines.

- Landscape master plan; co-ordination of the urban design/streetscape elements including fencing treatments and street tree planting. Also, the appropriate community edge treatment along Dufferin Street.
- 45. The Owner shall agree in the subdivision agreement to erect an appropriate fence barrier along the eastern limits of residential Lots 4 and 5 that abut landscape buffer Blocks 9, 10 and 11, to the satisfaction of the City.
- 46. The Owner shall agree in the subdivision agreement to erect permanent wood fence treatments for flanking residential lots; to be co-ordinated with the environmental noise report and architectural design guidelines.
- 47. The Owner shall convey landscape buffer Blocks 9 and 10 to the City free of all cost and encumbrances.
- 48. The Owner shall pay to Vaughan by way of certified cheque, cash-in-lieu of the dedication of parkland equivalent to 5% or 1 ha per 500 units of the value of the subject lands, prior to the issuance of a Building Permit, in accordance with the *Planning Act* and the City's cash-in-lieu Policy. The Owner shall submit an appraisal of the subject lands, in accordance with Section 42 of the *Planning Act*, prepared by an accredited appraiser for approval by the Vaughan Legal Department, Real Estate Division, and the approved appraisal shall form the basis of the cash-in-lieu payment.
- 49. Should archaeological resources be found on the property during development activities (construction, topsoil removal etc.), all work must cease and both the Ontario Ministry of Tourism, Culture and Sport and the City of Vaughan's Development Planning and Heritage staff shall be notified immediately.
- 50. In the event that human remains are encountered during construction activities, the proponent must immediately cease all construction activities. The proponent shall contact the York Regional Police Department, the Regional Coroner and the Registrar of the Cemeteries Regulation Unit of the Ministry of Consumer and Business Services.

ATTACHMENT NO. 1b)



Corporate Services

File No.: 19T-17V13

Regional File No.: SUBP.17.V.0046

Refer To: Justin Wong

February 12, 2018

Mr. Mauro Peverini Director of Development Planning City of Vaughan 2141 Major Mackenzie Drive Vaughan, ON L6A 1T1

Attention: Margaret Holyday, M.C.I.P., R.P.P.

Re: Draft Plan of Subdivision 19T-17V13 (SUBP.17.V.0046)

11000 Dufferin Street Part of Lot 27, Concession 3 (Nulook Development Inc.)

City of Vaughan

York Region has now completed its review of the above noted draft plan of subdivision prepared by Humphries Planning Group Inc., Drawing No. A1, dated September 23, 2017. The proposed development is located on lands municipally known as 11000 Dufferin Street, south of Kirby Road and on the west side of Dufferin Street, in the City of Vaughan. The draft plan of subdivision will facilitate the development of 8 single detached units and blocks for a road widening, 0.3m reserve and a street, within a .99 ha site.

Transit

Regional Transit staff advises the applicant to coordinate with City of Vaughan to provide sidewalk facilities connecting from Mapledown Way to Dufferin Street.

Sanitary Sewage and Water Supply

Residential development in the City of Vaughan requires servicing capacity allocation prior to final approval. If the City of Vaughan does not grant this development allocation from the existing capacity assignments to date, then the development may require additional Regional infrastructure based on conditions of future capacity assignment, which may include:

- Duffin Creek WPCP Outfall Modification 2021 pending the outcome of the Class EA currently underway.
- Other projects as may be identified in future studies.

The timing of the above infrastructure is the current estimate and may change as each infrastructure project progresses and is provided for information purposes only

Based on the documentation submitted, it is our understanding that the wastewater and water servicing will be connecting to City of Vaughan wastewater and water infrastructure in the existing Mapledown Way right-of-way. There is no Regional wastewater or water infrastructure in the vicinity of the proposed development.

Should there be any change in the proposed servicing scheme, the Owner shall forward the revised engineering plans to the Region for review and record.

Summary

York Region has no objection to draft plan approval of the plan of subdivision subject to the attached Schedule of Conditions. We request a copy of the notice of decision, draft approved plan, and the conditions of draft approval should the plan be approved.

Should you have any questions regarding the above or the attached conditions please contact Justin Wong, Planner, at extension 71577 or through electronic mail at <u>justin.wong@york.ca</u>.

Yours truly,

Duncan MacAskill, M.C.I.P., R.P.P. Manager, Development Planning

JW/

Attachment (1)

Schedule of Conditions

YORK-#8173481-v1-19T-17V13 - Regional Condition Letter

Schedule of Conditions 19T-17V13 (SUBP.17.V.0046) 11000 Dufferin Street Part of Lot 27, Concession 3 (Nulook Development Inc.) City of Vaughan

Re: Humphries Planning Group Inc., Drawing No. A1, dated September 23, 2017

Conditions to be Included in the Subdivision Agreement

- 1. The Owner shall save harmless the City of Vaughan and York Region from any claim or action as a result of water or sanitary sewer service not being available when anticipated.
- 2. The Owner shall agree in wording satisfactory to Development Engineering, to implement the noise attenuation features as recommended by the noise study and to the satisfaction of Development Engineering.
- 3. The Owner shall agree in wording satisfactory to Development Engineering, that where berm, noise wall, window and/or oversized forced air mechanical systems are required, these features shall be certified by a professional engineer to have been installed as specified by the approved Noise Study and in conformance with the Ministry of Environment guidelines and the York Region Noise Policy.
- 4. The following warning clause shall be included with respect to the lots or blocks affected:
 - "Purchasers are advised that despite the inclusion of noise attenuation features within the development area and within the individual building units, noise levels will continue to increase, occasionally interfering with some activities of the building's occupants".
- 5. Where noise attenuation features will abut a York Region right-of-way, the Owner shall agree in wording satisfactory to York Region's Development Engineering, as follows:
 - a) That no part of any noise attenuation feature shall be constructed on or within the York Region right-of-way;
 - b) That noise fences adjacent to York Region roads may be constructed on the private side of the 0.3 metre reserve and may be a maximum 2.5 metres in height, subject to the area municipality's concurrence;
 - c) That maintenance of the noise barriers and fences bordering on York Region right-ofways shall not be the responsibility of York Region.
- 6. The Owner shall agree in wording satisfactory to Development Engineering, to be responsible to decommission any existing wells on the owner's lands in accordance with all

- applicable provincial legislation and guidelines and to the satisfaction of the area municipality.
- 7. The Owner shall agree in wording satisfactory to Development Engineering, prior to the development approval of lots 4 and 5, that access to lots 4 and 5 shall be via Mapledown Way (the internal road network) and direct access to Dufferin Street will not be permitted.
- 8. The Owner shall agree in wording satisfactory to Development Engineering that the Owner will be responsible for determining the location of all utility plants within York Region right-of-way and for the cost of relocating, replacing, repairing and restoring any appurtenances damaged during construction of the proposed site works. The Owner must review, or ensure that any consultants retained by the Owner, review, at an early stage, the applicable authority's minimum vertical clearances for aerial cable systems and their minimum spacing and cover requirements. The Owner shall be entirely responsible for making any adjustments or relocations, if necessary, prior to the commencement of any construction.

Conditions to be Satisfied Prior to Final Approval

- The road allowances included within the draft plan of subdivision shall be named to the satisfaction of the City of Vaughan and York Region.
- 10. York Region shall confirm that adequate water supply and sewage capacity are available and have been allocated by the City of Vaughan for the development proposed within this draft plan of subdivision or any phase thereof. Registration of the plan of subdivision shall occur in phases based on the availability of water supply and sewage servicing allocation.
- 11. The Owner shall provide an electronic set of the final engineering drawings showing the watermains and sewers for the proposed development to the Community Planning and Development Services Division and the Infrastructure Asset Management branch for record.
- 12. The owner shall provide for a direct shared cycling/pedestrian connections to Dufferin Street (paved shoulder) from Mapledown Way to support public transit and active transportation.
- 13. Concurrent with the submission of the subdivision servicing application (MOE) to the area municipality, the Owner shall provide a set of engineering drawings, for any works to be constructed on or adjacent to the York Region road, to Development Engineering, Attention: Manager, Development Engineering, that includes the following drawings:
 - a) Plan and Profile for the York Region road and intersections;
 - b) Grading and Servicing;
 - c) Intersection/Road Improvements, including the recommendations of the Traffic Report;
 - d) Construction Access Design;
 - e) Utility and underground services Location Plans;
 - f) Traffic Control/Management Plans;
 - g) Erosion and Siltation Control Plans;
 - h) Landscaping Plans, including tree preservation, relocation and removals;
 - i) Requirements of York Region Transit/Viva.

- 14. The Owner shall submit a detailed Development Charge Credit Application to York Region, if applicable, to claim any works proposed within the York Region Right-of-Way. Only those works located in their ultimate location based on the next planning upgrade for this Right-of-Way will be considered eligible for credit, and any work done prior to submission without prior approval will not be eligible for credit.
- 15. The Owner shall provide drawings for the proposed servicing of the site to be reviewed by the Engineering Department of the area municipality. Three (3) sets of engineering drawings (stamped and signed by a professional engineer), and MOE forms together with any supporting information shall be submitted to Development Engineering, Attention: Mrs. Eva Pulnicki, P.Eng.
- 16. The Owner shall demonstrate, to the satisfaction of Development Engineering, that all existing driveway(s) along the Regional road frontage of this subdivision will be removed as part of the subdivision work, at no cost to York Region.
- 17. The Owner shall engage the services of a consultant to prepare and submit for review and approval, a noise study to the satisfaction of Development Engineering recommending noise attenuation features.
- 18. The Owner shall agree that the following lands will be conveyed to York Region for public highway purposes, free of all costs and encumbrances, to the satisfaction of York Region Solicitor:
 - a) A widening across the full frontage of the site where it abuts Dufferin Street of sufficient width to provide a minimum of 18 metres from the centreline of construction of Dufferin Street, and
 - b) A 0.3 metre reserve across the full frontage of the site, adjacent to the above noted widening, where it abuts Dufferin Street and adjacent to the above noted widening.
- 19. The Owner shall provide a solicitor's certificate of title in a form satisfactory to York Region Solicitor, at no cost to York Region with respect to the conveyance of the above noted lands to York Region.
- 20. The Region requires the Owner submit a Phase One Environmental Site Assessment ("ESA") in general accordance with the requirements of the Environmental Protection Act and O. Reg. 153/04 Records of Site Condition, as amended ("O. Reg. 153/04"). The Phase One ESA must be for the Owner's property that is the subject of the application and include the lands to be conveyed to the Region (the "Conveyance Lands"). The Phase One ESA cannot be more than two (2) years old at: (a) the date of submission to the Region; and (b) the date title to the Conveyance Lands is transferred to the Region. If the originally submitted Phase One ESA is or would be more than two (2) years old at the actual date title of the Conveyance Lands is transferred to the Region, the Phase One ESA will need to be either updated or a new Phase One ESA submitted by the Owner. Any update or new Phase One ESA must be prepared to the satisfaction of the Region and in general accordance with the

requirements of O. Reg. 153/04. The Region, at its discretion, may require further study, investigation, assessment, delineation and preparation of reports to determine whether any action is required regardless of the findings or conclusions of the submitted Phase One ESA. The further study, investigation, assessment, delineation and subsequent reports or documentation must be prepared to the satisfaction of the Region and in general accordance with the requirements of O. Reg. 153/04. Reliance on the Phase One ESA and any subsequent reports or documentation must be provided to the Region in the Region's standard format and/or contain terms and conditions satisfactory to the Region.

The Region requires a certified written statement from the Owner that, as of the date title to the Conveyance Lands is transferred to the Region: (i) there are no contaminants of concern, within the meaning of O. Reg. 153/04, which are present at, in, on, or under the property, or emanating or migrating from the property to the Conveyance Lands at levels that exceed the MOECC full depth site condition standards applicable to the property; (ii) no pollutant, waste of any nature, hazardous substance, toxic substance, dangerous goods, or other substance or material defined or regulated under applicable environmental laws is present at, in, on or under the Conveyance Lands; and (iii) there are no underground or aboveground tanks, related piping, equipment and appurtenances located at, in, on or under the Conveyance Lands.

The Owner shall be responsible for all costs associated with the preparation and delivery of the Phase One ESA, any subsequent environmental work, reports or other documentation, reliance and the Owner's certified written statement.

- 21. The Owner shall demonstrate, to the satisfaction of Development Engineering, that all local underground services will be installed within the area of the development lands and not within York Region's road allowance. If a buffer or easement is needed to accommodate the local services adjacent to York Region's Right of Way, then the Owner shall provide a satisfactory buffer or easement to the Area Municipality, at no cost to the Region.
- 22. The Owner shall advise all potential purchasers of the future introduction of transit services adjacent to this development. This includes potential transit routes, bus stops and shelter locations. This shall be achieved through distribution of information/marketing materials (YRT/Viva route maps, future plan maps & providing YRT/Viva website contact information) at sales offices and appropriate notification clauses in purchase agreements. The Owner/consultant is to contact YRT/Viva Contact Centre (tel. 1-866-668-3978) for route maps and the future plan maps. Future YRT/Viva transit services are planned to operate in the vicinity of Dufferin Street.
- 23. The Owner shall submit engineering plans for York Region's approval that identify on the plans the Transit requirements.
- 24. The Owner shall provide a copy of the Subdivision Agreement to the Regional Corporate Services Department, outlining all requirements of the Corporate Services Department.

- 25. The Owner shall enter into an agreement with York Region, agreeing to satisfy all conditions, financial and otherwise, of the Regional Corporation; Regional Development Charges are payable in accordance with Regional Development Charges By-law in effect at the time that Regional development charges, or any part thereof, are payable.
- 26. The Regional Corporate Services Department shall advise that Conditions 1 to 25 inclusive, have been satisfied.

July 25, 2018 CFN 58950

BY E-MAIL ONLY (margaret.holyday@vaughan.ca)

Ms. Margaret Holyday Planner Development Planning Department City of Vaughan 2141 Major Mackenzie Drive Vaughan, Ontario L6A 1T1

Dear Ms. Holyday:

Re: Draft Plan of Subdivision Application 19T-17V013

Zoning By-law Amendment Application Z.17.038
Part Lot 27, Con. 3; Part 4, Registered Plan 65R-23814

11000 Dufferin Street City of Vaughan

Nulook Developments (Agent: Mark McConville, Humphries Planning Group Inc.)

Further to our previous comment letter dated January 11, 2018, this letter acknowledges receipt of the above noted applications in the City of Vaughan, received by the Toronto and Region Conservation Authority on June 11, 2018. Toronto and Region Conservation Authority (TRCA) staff has reviewed the above noted application, and as per the "Living City Policies for Planning and Development within the Watersheds of the TRCA" (LCP), provides the following comments as part of TRCA's commenting role under the *Planning Act*, the Authority's delegated responsibility of representing the provincial interest on natural hazards encompassed by Section 3.1 of the *Provincial Policy Statement, 2014*; TRCA's Regulatory Authority under Ontario Regulation 166/06, *Development, Interference with Wetlands and Alterations to Shorelines and Watercourses*; and our Memorandum of Understanding (MOU) with the Region of York, wherein we provide technical environmental advice.

For a list of materials received by TRCA staff please refer to Appendix I.

Application Specific Comments

Based on a review of noted circulation materials the majority of TRCA's previous comments regarding the water balance requirements of the Source Protection Plan have been adequately addressed. The only remaining comment, which can be addressed through detailed design, has been noted in Appendix III of this letter.

Recommendations

Based on the above, TRCA staff have no objection to the approval of Draft Plan of Subdivision 19T-17V013 subject to the conditions for draft approval that have been provided in Appendix II of this letter. Should any revisions to Draft Plan of Subdivision Application 19T-17V013 be proposed now or in the future, TRCA staff asks to be given the opportunity to amend our conditions and comments accordingly.

Fee

TRCA thanks the application for the submission of the applicable planning review fee.

<u>Clearance</u>

At the time of requesting clearance of TRCA conditions of draft plan approval, we ask that the applicant submit their request in writing to TRCA offices a minimum of 90 days in advance of expected registration. Additional time may be required in cases where open space lands are to be dedicated into public ownership, and/or O.Reg. 166/06 permits are required from TRCA (i.e., SWM ponds/detailed infrastructure works). We ask that the applicant consider these requirements and take into consideration the required timelines prior to the submission of draft plan clearance requests.

We trust these comments are of assistance. Should you have any questions, please contact me at extension 5743 or at sbohan@trca.on.ca.

Sincerely,

Stephen Bohan

Planner, York Region West

Planning and Development

cc: Mark McConville, Humphries Planning Group Inc.: markm@humphriesplanning.com

Appendix I: Materials Reviewed by TRCA

- Town and Agency Comments, prepared by applicant, dated February 16, 2017;
- Planning Brief, prepared by Humphries Planning Group Inc., dated May 2018;
- Functional Servicing Report, prepared by Schaeffers Consulting Engineers, revised dated May 2018
- Site Plan, prepared by Hunt Design Associated Inc., no date;
- Drawing No. A1, Draft Plan of Subdivision 19T-17V013, prepared by Humphies Planning Group Inc., dated May 4, 2018;
- Drawing No. TA-1, Storm Tributary Area Plan, prepared by Schaeffers Consulting Engineers, dated May 2018;
- Drawing No. TA-2, Storm Tributary Area Plan, prepared by Schaeffers Consulting Engineers, dated May 2018;
- Drawing No. GR-1, Grading Plan, prepared by Schaeffers Consulting Engineers, dated May 2018;
- Drawing No. SEC-1, Sections 1 & 2 and Typical Lot Servicing Details, prepared by Schaeffers Consulting Engineers, dated May 2018;
- Drawing No. SC-1, Erosion and Sediment Control Plan (Topsoil Stripping and Grading Works), prepared by Schaeffers Consulting Engineers, dated May 2018;
- Drawing No. SC-2, Erosion and Sediment Control Details, prepared by Schaeffers Consulting Engineers, dated May 2018;
- Drawing No. D-1, City of Vaughan and Ontario Provincial Standard Drawings, prepared by Schaeffers Consulting Engineers, dated May 2018.

Appendix II: TRCA's Conditions of Draft Plan Approval

TRCA staff recommends that the following conditions by included in the approval of Draft Plan of Subdivision 19T-17V013:

- 1. That the Owner agrees in the subdivision agreement, in wording acceptable to TRCA:
 - To carry out, or cause to be carried out, to the satisfaction of TRCA, the recommendations
 of the reports/strategies and details of the plans referenced in TRCA's conditions of draft
 plan approval (Conditions 1 through 4 inclusive in TRCA's letter dated July 25, 2018);
 - ii. To install and maintain all stormwater management structures operating and in good repair during the construction period, in a manner satisfactory to TRCA;
 - iii. That the Owner place an appropriate warning clause in the respective agreement of purchase and sale for each unit where an infiltration trench is located; that grading and/or erection of any structures (sheds, decks, pools, gazebos, patio paving) is prohibited due to infrastructure required to meet Low Impact Development (LID) objectives and sustainable community design.
- That a restrictive covenant; restricting grading and/or erection of any structures (*i.e.*, pools, decks, sheds) including hard surfacing over areas where the infiltration galleries are proposed to provide infiltration (see Functional Service Report, prepared by Schaeffers Consulting Engineers, revised dated May 2018)
- 3. That this draft plan of subdivision be subject to red-line revision(s) in order to meet the requirements of TRCA's conditions of draft plan approval (Conditions 1 through 4 inclusive in TRCA's letter dated July 25, 2018), if necessary, to the satisfaction of TRCA.
- 4. That the Owner provide a copy of the fully executed subdivision agreement to TRCA, when available, in order to expedite the clearance of conditions of draft plan approval.

Appendix III - Detailed Design Comment

1. The infiltration rate used for the design of the infiltration trenches must be obtained through in-situ testing and factored in accordance with Appendix C2 of the TRCA SWM Criteria (2012).

ATTACHMENT NO. 1d)



Date: November 27th, 2017

Attention: Margaret Holyday

RE: Request for Comments

File No.: 19T-17V013, Z.17.038

Applicant: Gary Tiz, Nulook Developments Inc.

Location 11000 Duffering Street, Dufferin Street and Teston Rd.

ATTACHMENT NO. 1d)





COMMENTS:

	We have reviewed the Proposal and have no comments or objections to its approval.
X	We have reviewed the proposal and have no objections to its approval, subject to the following comments (attached below).
	We are unable to respond within the allotted time for the following reasons (attached) you can expect our comments by
	We have reviewed the proposal and have the following concerns (attached below)
	We have reviewed the proposal and our previous comments to the Town/City, dated, are still valid.

Alectra Utilities (formerly PowerStream) has received and reviewed the submitted plan proposal. This review, however, does not imply any approval of the project or plan.

The owner, or his agent, for this plan is required to contact Alectra to discuss all aspects of the above project. Alectra will require site plan drawings, draft m-plans, legal plans, architectural design drawings, electrical consultant's drawings, number of units/lots in the subdivision/development and type of the subdivision/development (i.e., single family residential, town homes, condominium town homes, industrial etc.), square footage of the buildings, the required voltage, amperage and building loads, along with the completed and signed Subdivision Application Information Form (SAIF). Alectra will then use this information to determine the type of available service in the area to supply this project and determine the design fee for the subdivision or development.

Once Alectra has received the design fee and requested information, Alectra will prepare the hydro design, obtain the owner's /developer's approval of the design and obtain the required approvals from the local municipality and prepare the cost of the electrical distribution system (EDS) installation.

Alectra will provide the owner/developer with an "Offer to Connect" (OTC) agreement which will specify all the details and the responsibilities of each party.

The information on the SAIF must be as accurate as possible to reduce unnecessary customer costs, and to provide a realistic in-service date. The information from the SAIF is also used to allocate/order materials, to assign a technician to the project, and to place the project in the appropriate queue.

All proposed buildings, billboards, signs, and other structures associated with the development must maintain minimum clearances to the existing overhead or underground electrical distribution system as specified by the Ontario Electrical Safety Code and the Occupational Health and Safety Act.

If there are any existing components of Alectra's electrical distribution system on the proposed project site, they will have to be relocated by Alectra at the Developer's cost. Any conflicts due to driveway locations or clearances to the existing overhead or underground distribution system will have to be relocated by Alectra at the Developer's cost.

We trust this information is adequate for your files.

Regards,

Mr. Tony D'Onofrio

Supervisor, Subdivisions & New Services *Phone*: 1-877-963-6900 ext. 24419

Fax: 905-532-4401

E-mail: tony.donofrio@alectrautilities.com

Subdivision Application Information Form is available by calling 1-877-963-6900 ext. 31297

ATTACHMENT NO. 1e)



Enbridge Gas Distribution 500 Consumers Road North York, Ontario M2J 1P8 Canada

November 27, 2017

Margaret Holyday Planner City of Vaughan Development Planning Division 2141 Major Mackenzie Drive Vaughan, ON L6A 1T1

Dear Margaret Holyday,

Re: Draft Plan of Subdivision & Zoning By-Law Amendment

Gary Tiz, Nulook Developments Inc.

11000 Dufferin Street City of Vaughan

File No.: 19T-17V013 & Z-17-038

Enbridge Gas Distribution does not object to the proposed application(s).

This response does not constitute a pipe locate or clearance for construction.

The applicant shall contact Enbridge Gas Distribution's Customer Connections department by emailing <u>SalesArea30@enbridge.com</u> for service and meter installation details and to ensure all gas piping is installed prior to the commencement of site landscaping (including, but not limited to: tree planting, silva cells, and/or soil trenches) and/or asphalt paving.

If the gas main needs to be relocated as a result of changes in the alignment or grade of the future road allowances or for temporary gas pipe installations pertaining to phase construction, all costs are the responsibility of the applicant.

In the event that easement(s) are required to service this development, the applicant will provide the easement(s) to Enbridge Gas Distribution at no cost.

ATTACHMENT NO. 1e)

Enbridge Gas Distribution reserves the right to amend or remove development conditions.

Sincerely,

Alice Coleman

Municipal Planning Coordinator Long Range Distribution Planning

ENBRIDGE GAS DISTRIBUTION

TEL: 416-495-5386

MunicipalPlanning@enbridge.com

500 Consumers Rd, North York, ON, M2J 1P8

alie Coleman

<u>enbridgegas.com</u> <u>Integrity. Safety. Respect.</u>

AC/jh

ATTACHMENT NO. 1f)

From: circulations@wsp.com
To: <u>Holyday, Margaret</u>

Subject: ZBLA, Draft Plan of Subdivision - 11000 Dufferin St, Vaughan - File No. Z.17.038 & 19T-17V013

Date: Friday, November 24, 2017 9:05:33 AM

2017-11-24

Margaret Holyday

Vaughan

, ,

Attention: Margaret Holyday

Re: ZBLA, Draft Plan of Subdivision - 11000 Dufferin St, Vaughan - File No. Z.17.038 & 19T-17V013; Your File No. Z.17.038,19T-17V013

Our File No. 80475

Dear Sir/Madam.

We have reviewed the circulation regarding the above noted application.

The following paragraph is to be included as a condition of approval:

"The Owner shall indicate in the Agreement, in words satisfactory to Bell Canada, that it will grant to Bell Canada any easements that may be required, which may include a blanket easement, for communication/telecommunication infrastructure. In the event of any conflict with existing Bell Canada facilities or easements, the Owner shall be responsible for the relocation of such facilities or easements".

We hereby advise the Developer to contact Bell Canada during detailed design to confirm the provision of communication/telecommunication infrastructure needed to service the development.

As you may be aware, Bell Canada is Ontario's principal telecommunications infrastructure provider, developing and maintaining an essential public service. It is incumbent upon the Municipality and the Developer to ensure that the development is serviced with communication/telecommunication infrastructure. In fact, the 2014 Provincial Policy Statement (PPS) requires the development of coordinated, efficient and cost-effective infrastructure, including telecommunications systems (Section 1.6.1).

The Developer is hereby advised that prior to commencing any work, the Developer must confirm that sufficient wire-line communication/telecommunication infrastructure is available. In the event that such infrastructure is unavailable, the Developer shall be required to pay for the connection to and/or extension of the existing communication/telecommunication infrastructure.

If the Developer elects not to pay for the above noted connection, then the Developer will be

ATTACHMENT NO. 1g)

required to demonstrate to the satisfaction of the Municipality that sufficient alternative communication/telecommunication will be provided to enable, at a minimum, the effective delivery of communication/telecommunication services for emergency management services (i.e., 911 Emergency Services).

MMM (a WSP company) operates Bell Canada's development tracking system, which includes the intake and processing of municipal circulations. Please note, however, that **all responses to circulations and other requests, such as requests for clearance, come directly from Bell Canada, and not from MMM.** MMM is not responsible for the provision of comments or other responses.

Should you have any questions, please contact the undersigned.

Yours truly,

Meaghan Palynchuk Manager, Municipal Relations Access Network Provisioning, Ontario

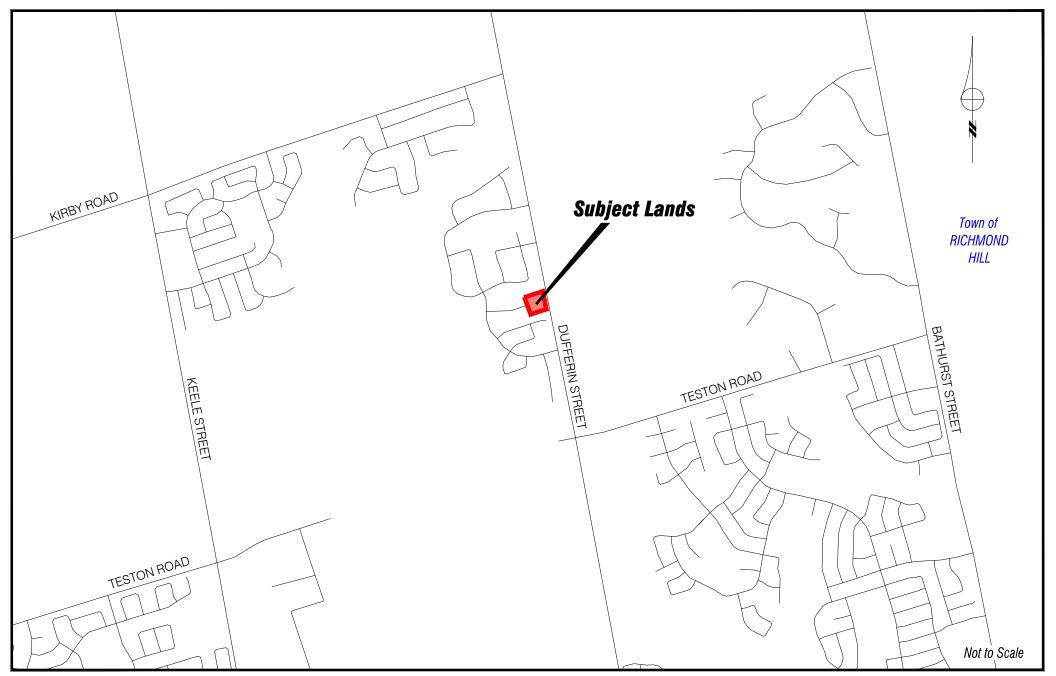
Phone: 905-540-7254 Mobile: 289-527-3953

Email: Meaghan.Palynchuk@bell.ca

NOTICE: This communication and any attachments ("this message") may contain information which is privileged, confidential, proprietary or otherwise subject to restricted disclosure under applicable law. This message is for the sole use of the intended recipient(s). Any unauthorized use, disclosure, viewing, copying, alteration, dissemination or distribution of, or reliance on, this message is strictly prohibited. If you have received this message in error, or you are not an authorized or intended recipient, please notify the sender immediately by replying to this message, delete this message and all copies from your e-mail system and destroy any printed copies. You are receiving this communication because you are listed as a current WSP contact. Should you have any questions regarding WSP's electronic communications policy, please consult our Anti-Spam Commitment at www.wsp.com/casl. For any concern or if you believe you should not be receiving this message, please forward this message to caslcompliance@wsp.com so that we can promptly address your request. Note that not all messages sent by WSP qualify as commercial electronic messages.

AVIS : Ce message, incluant tout fichier l'accompagnant (« le message »), peut contenir des renseignements ou de l'information privilégiés, confidentiels, propriétaires ou à divulgation restreinte en vertu de la loi. Ce message est destiné à l'usage exclusif du/des destinataire(s) voulu(s). Toute utilisation non permise, divulgation, lecture, reproduction, modification, diffusion ou distribution est interdite. Si vous avez reçu ce message par erreur, ou que vous n'êtes pas un destinataire autorisé ou voulu, veuillez en aviser l'expéditeur immédiatement et détruire le message et toute copie électronique ou imprimée. Vous recevez cette communication car vous faites partie des contacts de WSP. Si vous avez des questions concernant la politique de communications électroniques de WSP, veuillez consulter notre Engagement anti-pourriel au www.wsp.com/lcap. Pour toute question ou si vous croyez que vous ne devriez pas recevoir ce message, prière de le transférer au comformitelcap@wsp.com afin que nous puissions rapidement traiter votre demande. Notez que ce ne sont pas tous les messages transmis par WSP qui constituent des messages electroniques commerciaux.

-LAEmHhHzdJzBITWfa4Hgs7pbKI



Context Location Map

LOCATION:

Part of Lot 28, Concession 3

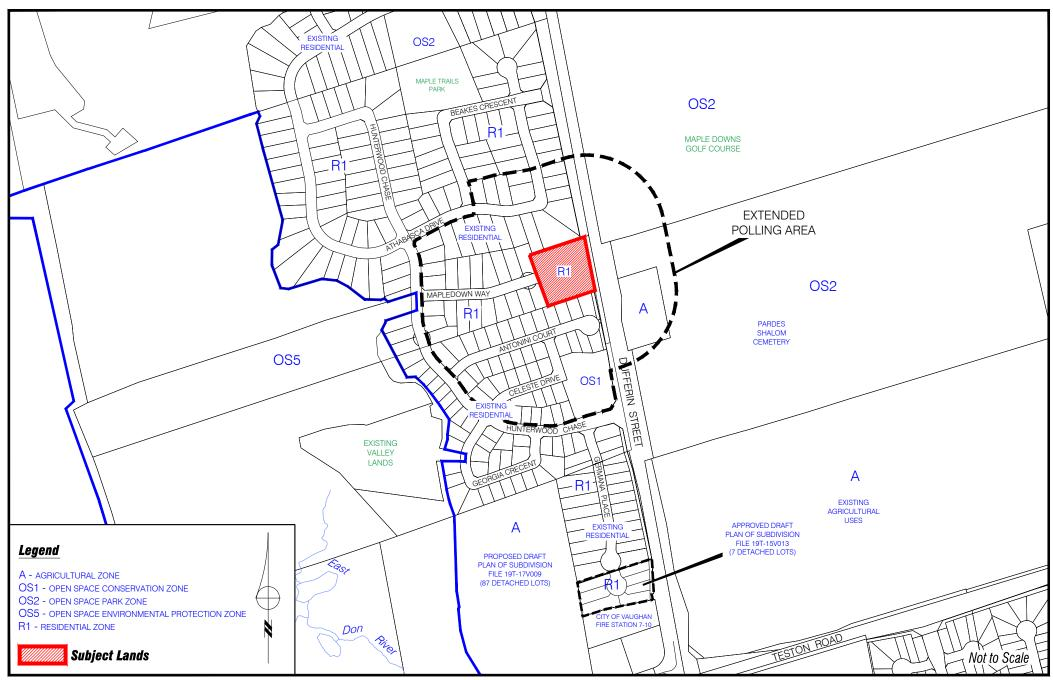
APPLICANT:

Nulook Developments Inc.



Attachment

FILES: Z.17.038 & 19T-17V013 DATE: September 17, 2018



Location Map

LOCATION:

Part of Lot 28, Concession 3

APPLICANT:

Nulook Developments Inc.

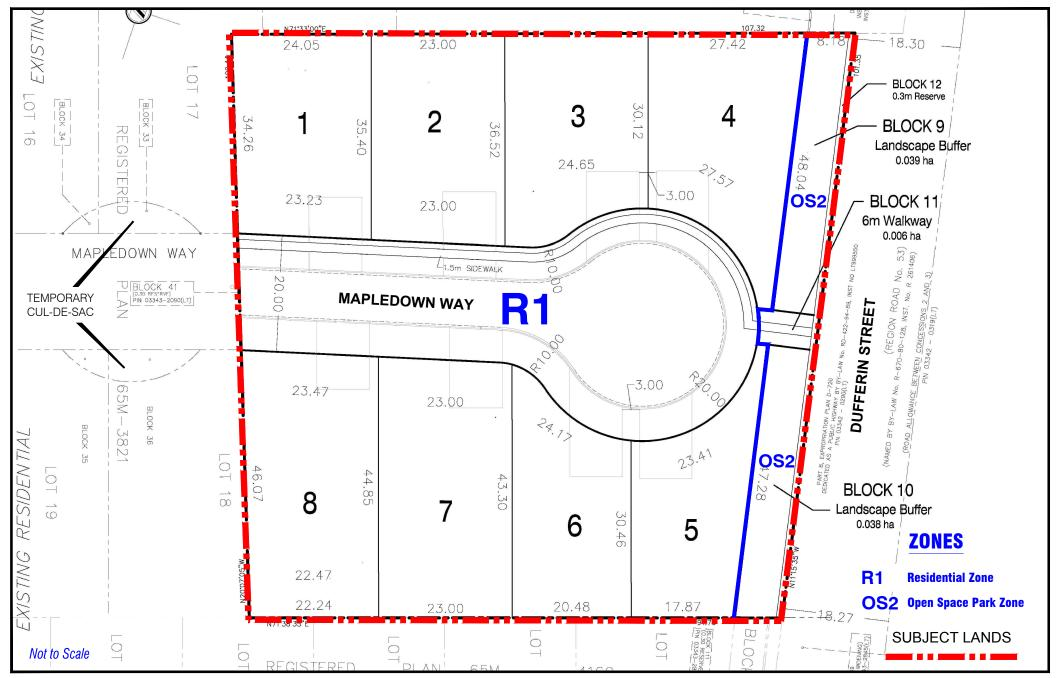


Attachment

FILES: Z.17.038 & 19T-17V013

DATE:

September 17, 2018



Draft Plan of Subdivision
File 19T-17V013 and Proposed Zoning

APPLICANT: LOCATION:

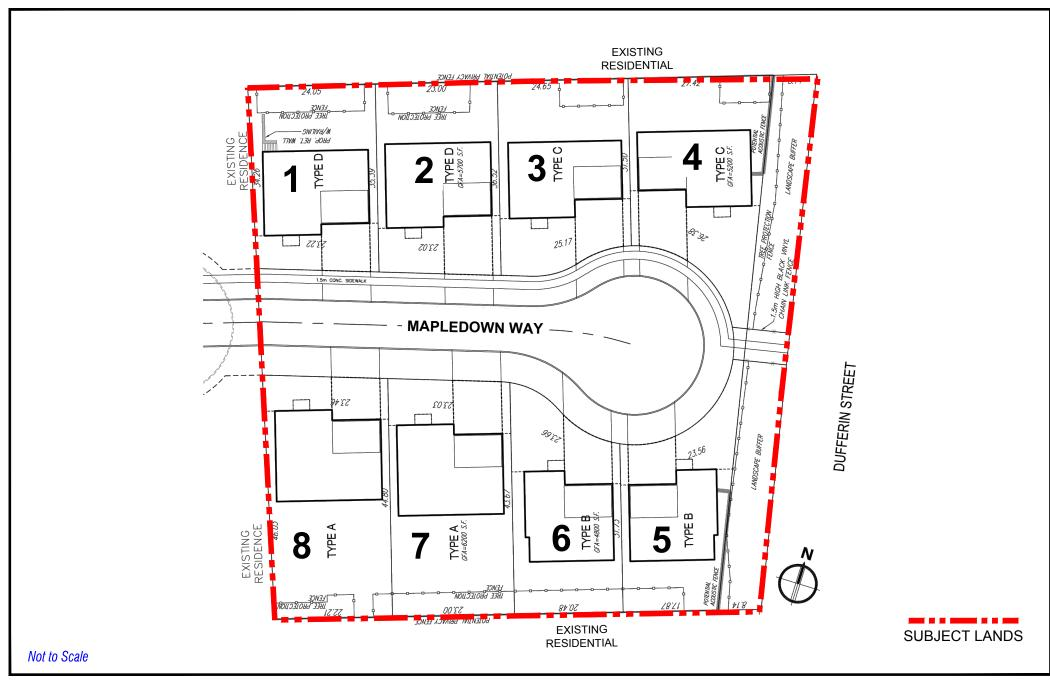
Nulook Developments Inc. Part of Lot 28, Concession 3



Attachment

FILES: Z.17.038 & 19T-17V013 DATE:

September 17, 2018



Preliminary Site Plan

LOCATION:

Part of Lot 28, Concession 3

APPLICANT:

Nulook Developments Inc.



Attachment

FILES: Z.17.038 & 19T-17V013

> DATE: September 17, 2018