

## **Context Location Map**

**LOCATION:** Parts 7 to 13, 65R-37023; Part of Lot 2, Concession 9

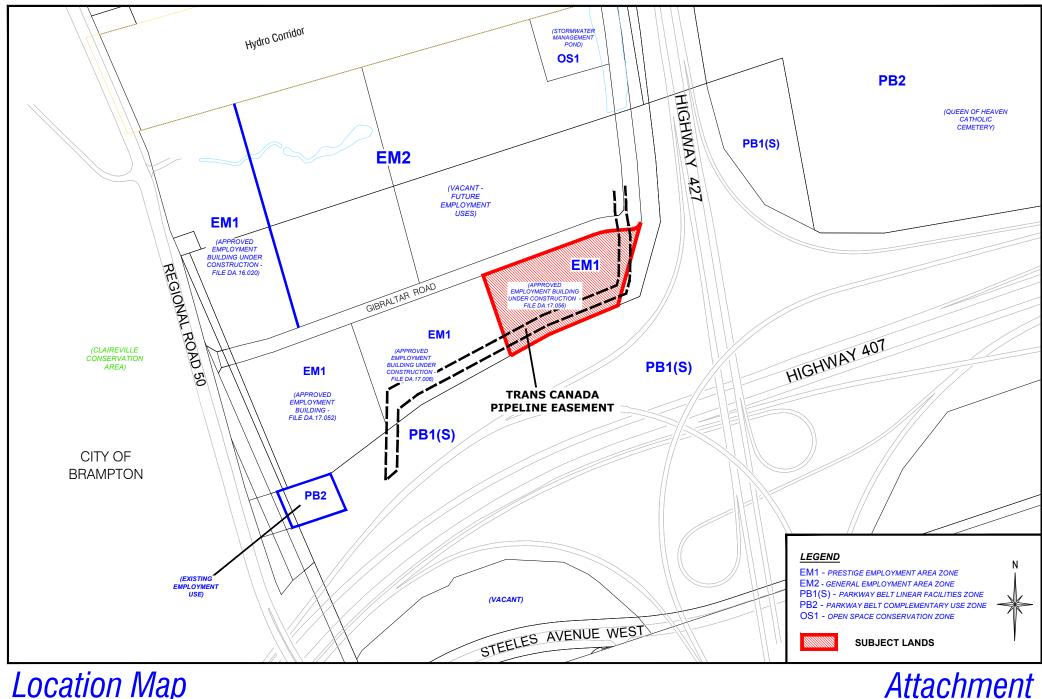
APPLICANT:

Gibraltar Industrial Project GP Inc. N:\GIS\_Archive\Attachments\19CDM\19cdm-18v002.dwg



Attachment

DATE: September 17, 2018



## Location Map

LOCATION: Parts 7 to 13, 65R-37023; Part of Lot 2, Concession 9

**APPLICANT:** 

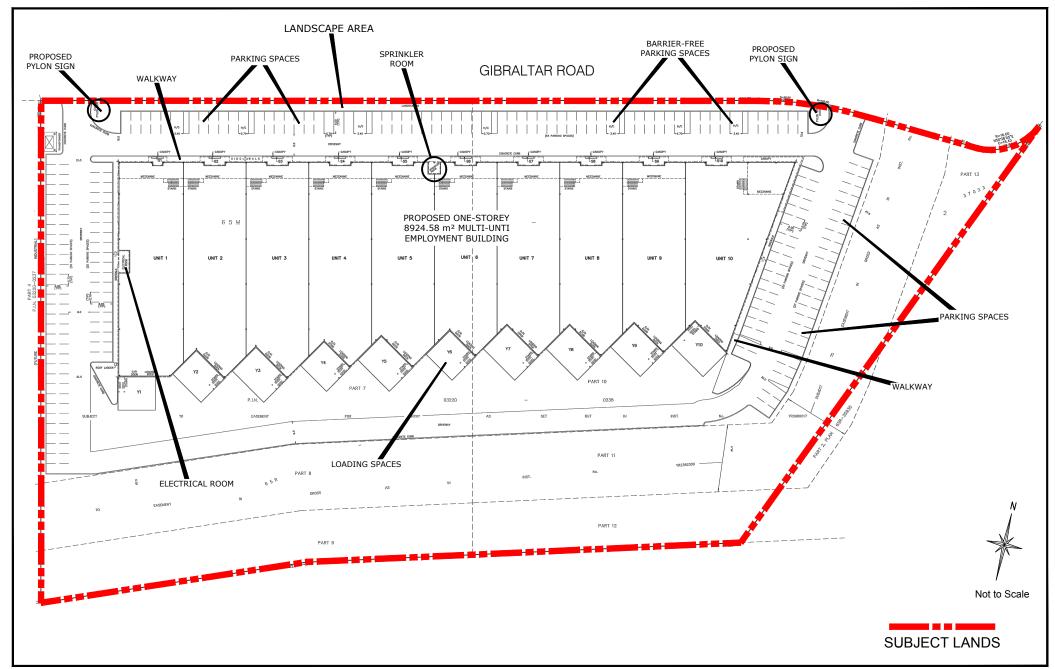
Gibraltar Industrial Project GP Inc.

N:\GIS\_Archive\Attachments\19CDM\19cdm-18v002.dwg



FILE: 19CDM-18V002 **RELATED FILE:** DA.17.056 DATE:

September 17, 2018

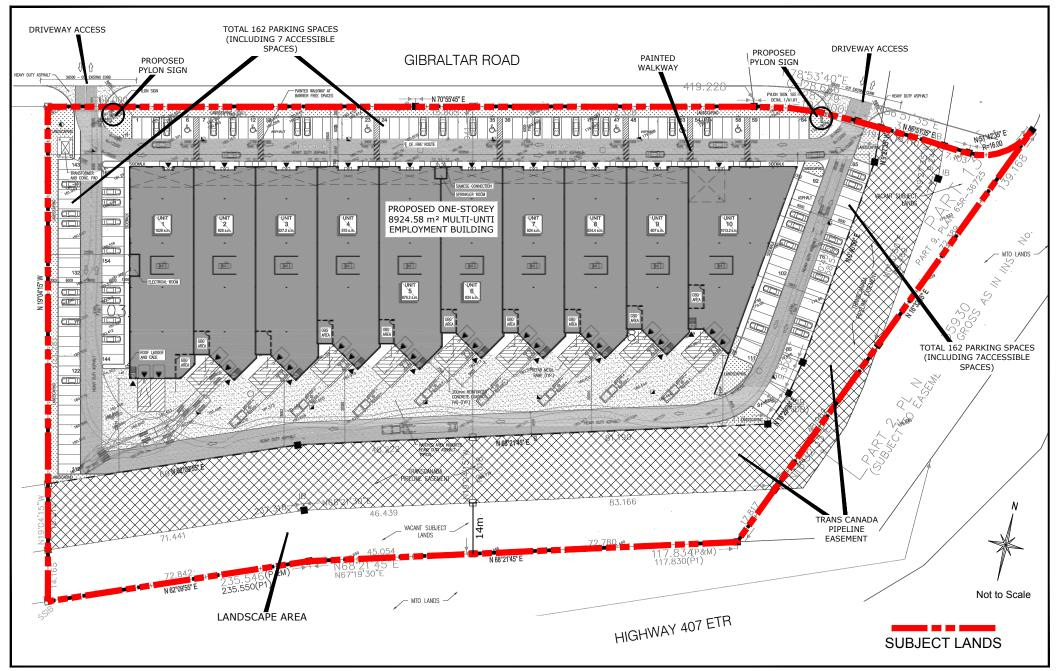


## Proposed Draft Plan of Condominium File 19CDM-18V002

**APPLICANT:** Gibraltar Industrial Project GP Inc. **LOCATION:** Parts 7 to 13, 65R-37023; Part of Lot 2, Concession 9







## Approved Site Plan: File DA.17.056

**LOCATION:** Parts 7 to 13, 65R-37023; Part of Lot 2, Concession 9

APPLICANT: Gibraltar Industrial Project GP Inc. N:\GIS\_Archive\Attachments\19CDM\19cdm-18v002.dwg



Attachment

FILE: 19CDM-18V002 RELATED FILE: DA.17.056 DATE: September 17, 2018