

Zoning By-law Amendment Z.22.044

1840, 1850, 1860, 1890 and 1900 Major Mackenzie Drive West and 150, 170, 190 and 200 McNaughton Road East City of Vaughan



Subject Lands

- Bound by Major Mackenzie Drive West, McNaughton Road East, Troon Avenue
- 18.39 hectares (45.44 acres)
- Two (2) existing anchor commercial uses (Walmart and Lowes) and a number of single-use and multi-use buildings
- Contains further commercial developments that have either been approved or are currently going through the site plan approval process





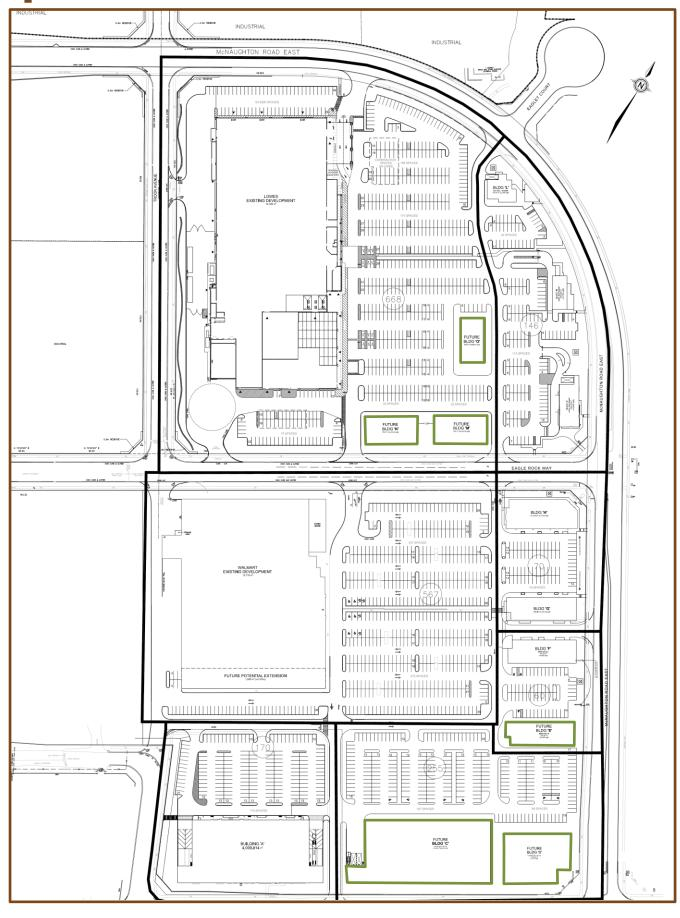


Concept Plan

Site Statistics:

- No proposed development.
- Application required to bring existing zoning into compliance with the LPAT (currently known as OLT) Decision which increased the commercial GFA from 25,000 sm to 29,850 sm
- Total GFA of Subject Lands 29,850 sm
- Proposed Parking of 1,380
 (@ rate of 3.0 spaces / 100 sm)
- Provided Parking of 1,936

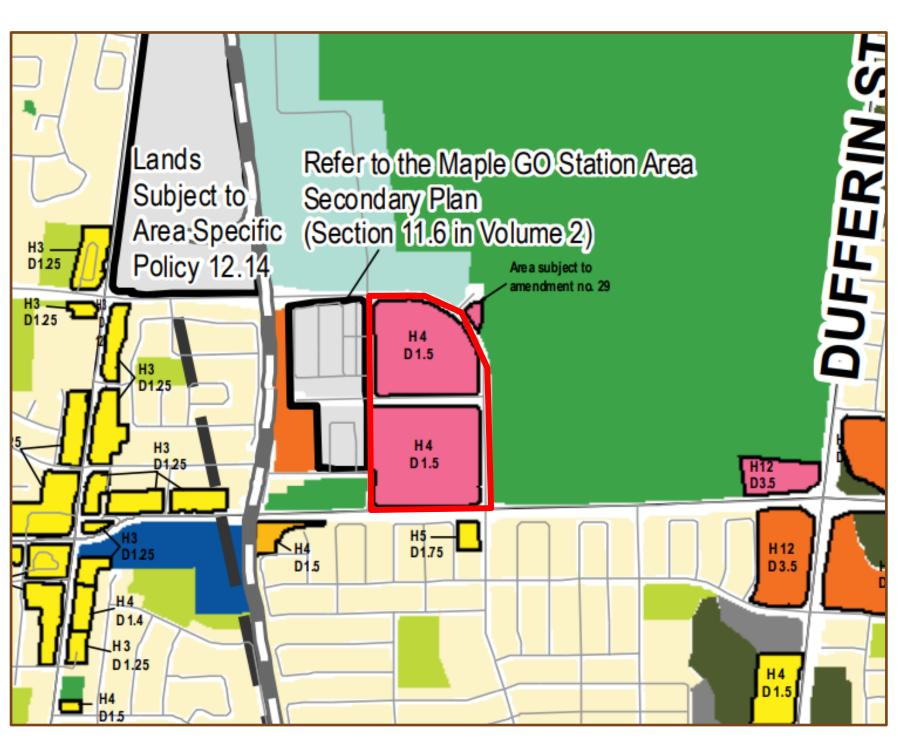






Vaughan Official Plan (2010)

- Designated 'Community Commercial Mixed Use'
- Appeal was to Section 12.3 –
 Area Specific Policies (Keele
 Valley Landfill Area) of VOP
 2010.
- Provisions to increase GFA for retail use from 25,000 sm to 29,850 sm by the LPAT (now known as OLT) on January 17, 2020.
- The proposed ZBA is therefore intended to bring the zoning regulations into conformity with existing and approved VOP 2010 policies.

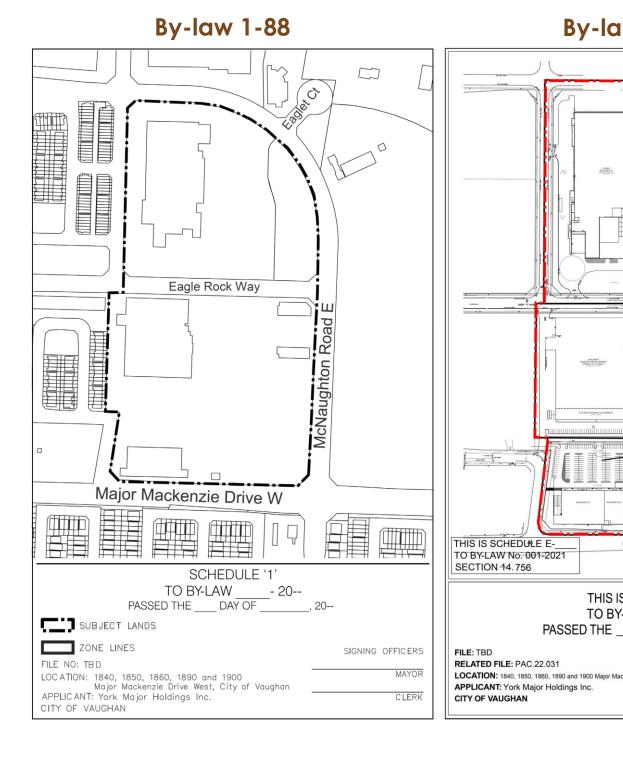






Zoning By-law Amendment

- Increase permitted maximum GFA of commercial uses (excluding retail warehouses) to 29,850 sm
- Introduce a blended parking rate of 3.0 spaces / 100 sm



By-law 001-21

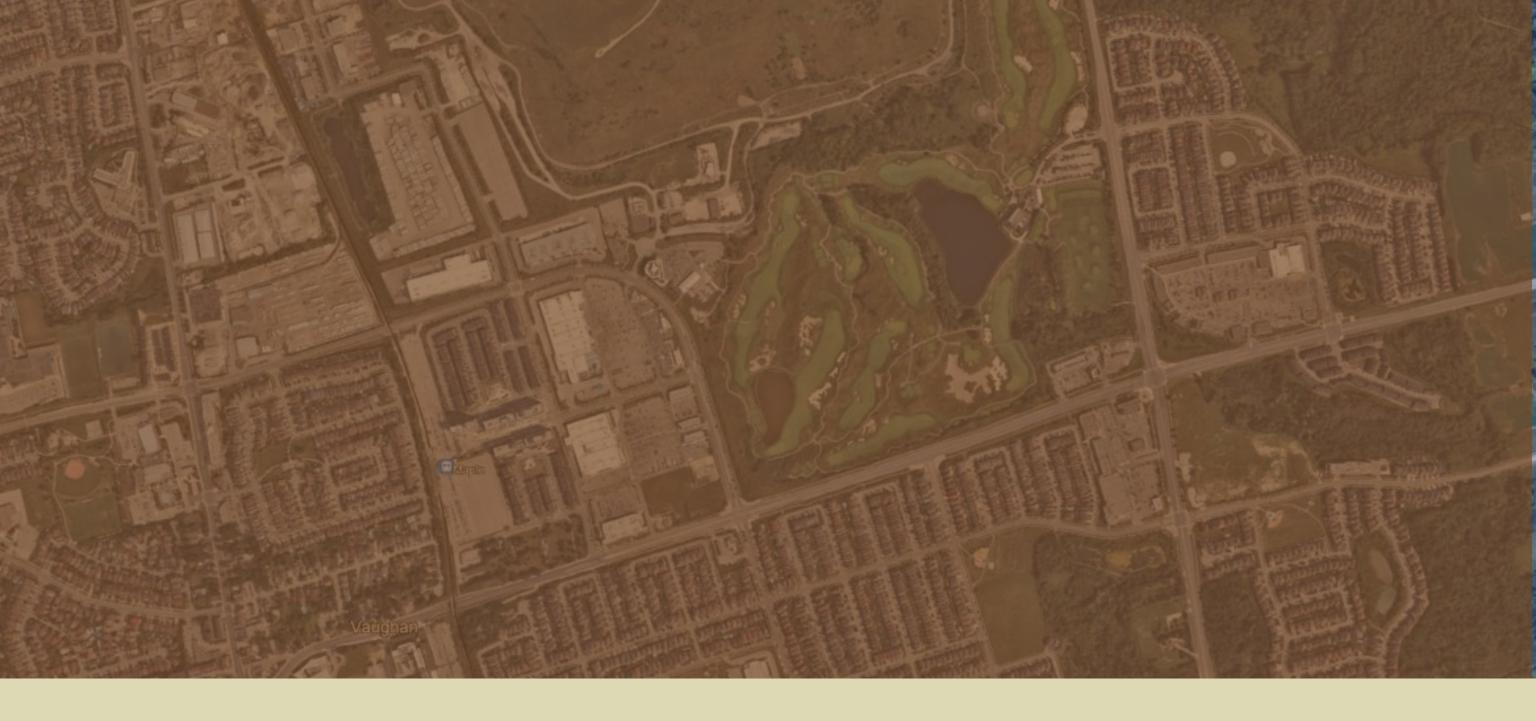
MAJOR MACKENZIE DRIVE

SIGNING OFFICERS

THIS IS SCHEDULE '1'
TO BY-LAW XXX-20--

PASSED THE ____ DAY OF ___





Questions?

Lucy Pronk, M.Sc., MCIP, RPP lpronk@klmplanning.com

