

### **Location Map**

LOCATION:

Part Lots 7 & 8, Concession 5

APPLICANT:

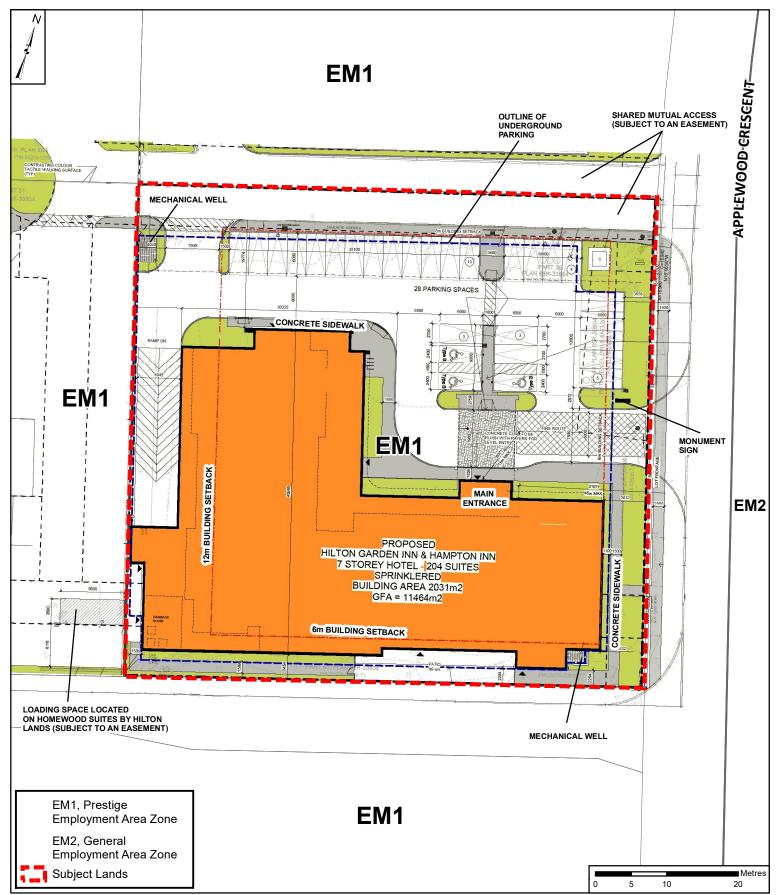
616 Applewood Inc,



#### **Attachment**

FILE: DA.18.048

**DATE:** April 2, 2019



# Site Plan and Zoning

LOCATION:

Part Lots 7 & 8, Concession 5

APPLICANT:

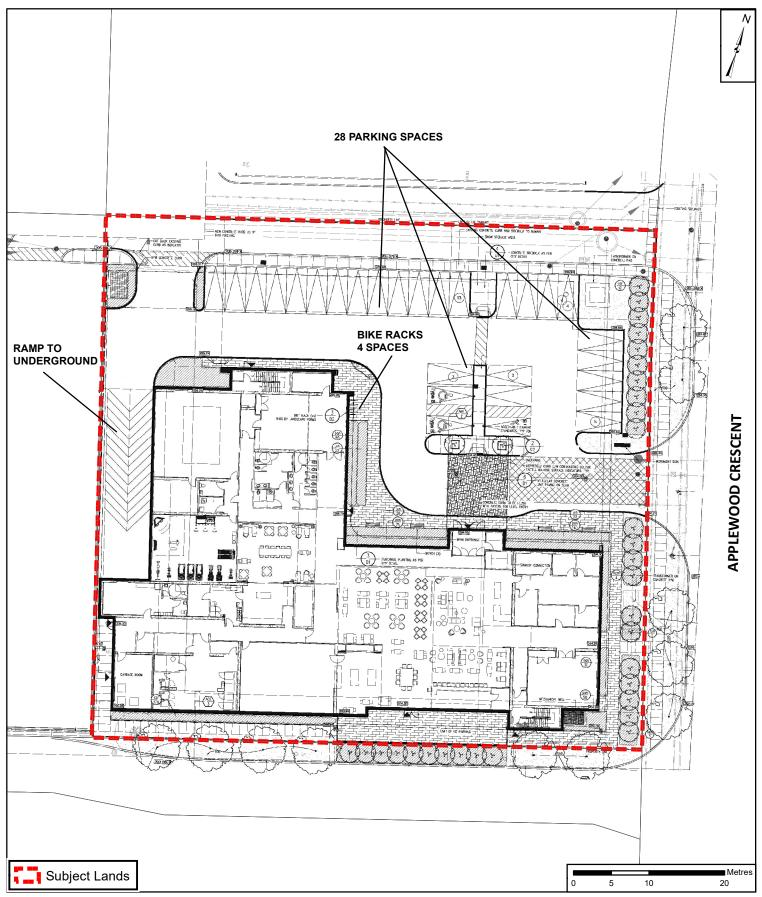
616 Applewood Inc,



#### **Attachment**

DA.18.048

April 2, 2019



# Landscape Plan

LOCATION:

Part Lots 7 & 8, Concession 5

APPLICANT:

616 Applewood Inc,



#### **Attachment**

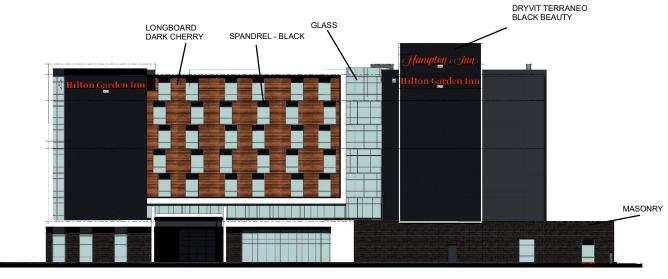
DA.18.048

Printed on: 2/25/2019

April 2, 2019



EAST ELEVATION (FACING APPLEWOOD CRESCENT)



**NORTH ELEVATION** 

ot to Scale

# **Building Elevations - East & North**

LOCATION:

Part Lots 7 & 8, Concession 5

**APPLICANT:** 

616 Applewood Inc,



#### **Attachment**

**FILES:** DA.18.048

**DATE:** April 2, 2019



# **Building Elevations - West & South and Monument Sign**

LOCATION:

Part Lots 7 & 8, Concession 5

**APPLICANT:** 

616 Applewood Inc,



#### **Attachment**

FILES: DA.18.048

**DATE:** April 2, 2019