CITY OF VAUGHAN

EXTRACT FROM COUNCIL MEETING MINUTES OF MARCH 21, 2023

Item 4, Report No. 12, of the Committee of the Whole (Public Meeting), which was adopted without amendment by the Council of the City of Vaughan on March 21, 2023.

4. BLOCK 34 W - RESIDENTIAL LANDS PARCEL #1 - OP.22.017, Z.22.037 - 11075 AND 11091 WESTON RD, PARCEL #2 - OP.22.018, Z.22.038 -11211 WESTON RD, PARCEL #3 - Z.22.039 - 11031 WESTON RD, KIRBY RD AND WESTON RD

The Committee of the Whole (Public Meeting) recommends:

- 1. That the recommendations contained in the following report of the Deputy City Manager, Planning & Growth Management, dated February 28, 2023, be approved;
- 2. That the comments by Rosemarie Humphries, Humphries Planning Group Inc., Pippin Road, Vaughan, on behalf of the applicant, and Communication C7, presentation material, dated February 28, 2023, be received; and
- 3. That the following Communications be received:
 - C1. Ed Hiutun, Stevenson Whelton Barristers, Keele Street, Vaughan, dated February 15, 2023; and
 - C8. Pietro Andrisani, Weston Road, Vaughan, dated February 27, 2023.

Recommendations

- 1. THAT the Public Meeting report for the following applications BE RECEIVED, and that any issues identified be addressed by the Development Planning Department in a comprehensive report to the Committee of the Whole:
 - a) Parcel #1 Official Plan Amendment and Zoning By-law Amendment OP.22.017 and Z.22.037 (Cornice Developments Ltd., Fertile Investments Inc., Fawn Grove Holdings Inc. and 1360737 Ontario limited)

(Related File: Draft Plan of Subdivision Application 19T-22V011)

- b) Parcel #2 Official Plan Amendment and Zoning By-law Amendment Files OP.22.018 and Z.22.038 (Weston Real Estate Holdings Inc.)
- c) Parcel #3 Zoning By-law Amendment File Z.22.039 (Edenbrook (Weston) Inc.)



Committee of the Whole (Public Meeting) Report

DATE: Tuesday, February 28, 2023 WARD: 1

TITLE: BLOCK 34 WEST – RESIDENTIAL LANDS

PARCEL #1 – CORNICE DEVELOPMENTS LTD., FERTILE INVESTMENTS INC., FAWN GROVE HOLDINGS INC. AND 1360737 ONTARIO LIMITED OFFICIAL PLAN AMENDMENT FILE OP.22.017 ZONING BY-LAW AMENDMENT FILE Z.22.037 11075 AND 11091 WESTON ROAD

PARCEL #2 – WESTON REAL ESTATE HOLDINGS INC. OFFICIAL PLAN AMENDMENT FILE OP.22.018 ZONING BY-LAW AMENDMENT FILE Z.22.038 11211 WESTON ROAD

PARCEL #3 – EDENBROOK (WESTON) INC. ZONING BY-LAW AMENDMENT FILE Z.22.039 11031 WESTON ROAD

SOUTHEAST QUADRANT OF KIRBY ROAD AND WESTON ROAD – WEST SIDE OF HIGHWAY 400

FROM:

Haiqing Xu, Deputy City Manager, Planning and Growth Management

ACTION: FOR INFORMATION

Purpose

To receive comments from the public and the Committee of the Whole on applications to redesignate and rezone the subject lands to permit residential draft plans of subdivision consisting of single detached dwellings, street townhouse dwellings, apartment units and mid-rise residential buildings. The development also includes a

parkland block (0.45 ha), open space blocks, stormwater management pond blocks, future development blocks and a street network (streets A through F) as shown on Attachments 2 to 3.

Report Highlights

- The Owners propose to redesignate and rezone the subject lands to permit residential plans of subdivision with single detached dwellings, street townhouse dwellings, apartment units and mid-rise residential buildings.
- Official Plan and Zoning By-law Amendments Plans are required to permit the proposed development.
- This report identifies preliminary issues to be considered in a technical report to be prepared by the Development Planning Department at a future Committee of the Whole meeting.

Recommendation

- 1. THAT the Public Meeting report for the following applications BE RECEIVED, and that any issues identified be addressed by the Development Planning Department in a comprehensive report to the Committee of the Whole:
 - a) Parcel #1 Official Plan Amendment and Zoning By-law Amendment OP.22.017 and Z.22.037 (Cornice Developments Ltd., Fertile Investments Inc., Fawn Grove Holdings Inc. and 1360737 Ontario limited) (Related File: Draft Plan of Subdivision Application 19T-22V011)
 - b) Parcel #2 Official Plan Amendment and Zoning By-law Amendment Files OP.22.018 and Z.22.038 (Weston Real Estate Holdings Inc.)
 - c) Parcel #3 Zoning By-law Amendment File Z.22.039 (Edenbrook (Weston) Inc.)

Background

Location: Parcel #1 - 11075 and 11091 Weston Road, Parcel #2 - 11211 Weston Road and Parcel # 3 - 11031 Weston Road (the 'Subject Lands') are located mid-point between Kirby Road and Teston Road, on the east side of Weston Road, just west of Highway 400. The Subject Lands and the surrounding land uses are shown on Attachment 1.

A total of 4 additional applications – (OP.22.019 and Z.22.040) Weston Valley Investments (Block 34) Inc. and (OP.22.020 and Z.22.041) Western Point Builders Inc. (Related Files 19T-22V014 and 19T-22V015) were submitted for the northern portion of Block 34 West for Employment/Commercial blocks. Applications OP.22.019 and Z.22.040 and OP.22.020 and Z.22.041 (Related Files 19T-22V014 and 19T-22V015) will be heard under a separate Item at the February 28, 2023, Public Meeting and is provided here for background information purposes only

Date of Pre-Application Consultation Meetings: November 11th, 2021 (all 5 Applications)

Date applications were deemed complete: December 16th, 2022 (all 5 Applications)

Official Plan Amendment and Zoning By-law Amendment Applications have been submitted to permit the proposed development

The Owners have submitted the following applications ('Applications') for the Subject Lands to permit the proposed development as shown on Attachments 2 to 3:

- 1. Parcel #1 Official Plan Amendment and Zoning By-law Amendment Application Files OP.22.017 and Z.22.037 (Related Draft Plan of Subdivision File 19T-22V011):
 - a) Official Plan Amendment File OP.22.017 to amend the policies of Vaughan Official Plan 2010, Volume 2, Section 11.4 - Highway 400 North Employment Lands Secondary Plan to redesignate a portion of the Subject Lands fronting Weston Road from "Low-Rise Residential" to "Mid-Rise Residential"
 - b) Zoning By-law Amendment File Z.22.037 to:
 - amend Zoning By-law 1-88 to rezone the Subject Lands from "OS1 - Open Space Conservation Zone" and "A -Agricultural Zone" as shown on Attachment 2, to "RA3 – Apartment Residential Zone", "RT1 – Residential Townhouse Zone", "R3 – Residential Zone", "R4 – Residential Zone", "OS1 – Open Space Conservation Zone" and "OS2 – Open Space Park Zone" in the manner shown on Attachment 2, together with the site-specific zoning exceptions identified in Table 1 of Attachment 4
 - amend Zoning By-law 001-2021 to rezone the Subject Lands from "EP - Environmental Protection Zone" and "FD - 1110 Future Development Zone" subject to site specific exception 1110 as shown on Attachment 2, to "RM3 – Multiple Unit Residential Zone", "RT1 – Townhouse Residential Zone", "R4 – Fourth Density Residential Zone", "OS1 – Public Open Space Zone" and "EP – Environmental Protection Zone" in the manner shown on Attachment 2, together with the sitespecific zoning exceptions identified in Table 2 of Attachment 4

 A related Draft Plan of Subdivision File 19T-22V011, as shown on Attachment 2, to facilitate a residential plan of subdivision consisting of the following:

Lots/ Blocks	Land Use	Area (ha)
Blocks 1-89	Low Density Residential	3.32
Blocks 90-94	Future Residential	0.18
Block 95	Mid-Rise Residential	0.51
Block 96	Medium Density Residential	0.27
Bock 97	Park	0.45
Block 98	Stormwater Management	0.69
Block 99	Open Space	4.59
Block 100	Road Widening	0.05
Block 101	6 m walkway	0.02
Blocks 102-121	0.3 m road widening	0.01
Proposed	Roads/Streets	2.01
Streets A-E		
Total		12.10 ha

- Parcel #2 Official Plan Amendment and Zoning By-law Amendment Application Files OP.22.018 and Z.22.038 (Related Draft Plan of Subdivision File 19T-22V012):
 - a) Official Plan Amendment File OP.22.018 to amend the policies of Vaughan Official Plan 2010, Volume 2, Section 11.4 - Highway 400 North Employment Lands Secondary Plan to redesignate a portion of the Subject Lands fronting Weston Road from "Low-Rise Residential" to "Mid-Rise Residential"
 - b) Zoning By-law Amendment File Z.22.038 to:
 - amend Zoning By-law 1-88 to rezone the Subject Lands from "OS1 - Open Space Conservation Zone" and "A -Agricultural Zone" as shown on Attachment 2, to "A – Agricultural Zone", "RT1 – Residential Townhouse Zone", "RA3 – Apartment Residential Zone", "OS1 – Open Space Conservation Zone" and "OS2 – Open Space Park Zone" in the manner shown on Attachment 2, together with the sitespecific zoning exceptions identified in Table 1 of Attachment 4
 - ii) amend Zoning By-law 001-2021 to rezone the Subject Lands from "EP -Environmental Protection Zone" and "FD -1110 Future Development Zone" subject to site specific exception 1110 as shown on Attachment 2, to "RT1 –

Townhouse Residential Zone", "RM3 – Multiple Unit Residential", "FD – Future Development Zone", "OS1 – Public Open Space Zone" and "EP – Environmental Protection Zone" in the manner shown on Attachment 2, together with the site-specific zoning exceptions identified in Table 2 of Attachment 4

 A related Draft Plan of Subdivision File 19T-22V012 as shown on Attachment 2, to facilitate a residential plan of subdivision consisting of the following:

Lots/ Blocks	Land Use	Area (ha)
Blocks 1-7	Street Townhouse	0.67
Block 8	Residential Open Space	0.04
Block 9	Future Development	0.10
Block 10	Road Widening	0.06
Block 11	Greenbelt	8.18
Block 12	Mid-Rise	0.86
Blocks 13-17	Residential	0.00
Block 18	0.3 m Reserves	0.02
	Pedestrian	
	Walkway	
Proposed	Streets/Roads	0.58
Street A and B		
Total		10.50 ha
		110

- 3. Parcel #3 Zoning By-law Amendment File Z.22.039:
 - a) Zoning By-law Amendment File Z.22.039 to:
 - amend Zoning By-law 1-88 to rezone the Subject Lands from "OS1 - Open Space Conservation Zone" and "A -Agricultural Zone" as shown on Attachment 2, to "R3 – Residential Zone", "R4 – Residential Zone", "OS1 – Open Space Conservation Zone" and "OS2 – Open Space Park Zone" in the manner shown on Attachment 2, together with the site-specific zoning exceptions identified in Table 1 of Attachment 4
 - ii) amend Zoning By-law 001-2021 to rezone the Subject Lands from "EP Environmental Protection Zone" and "FD -1110 Future Development Zone" subject to site specific exception 1110 as shown on Attachment 2, to "R3 – Third

Density Residential Zone", "R4 – Fourth Density Residential Zone", "OS1 – Public Open Space Zone" and "EP – Environmental Protection Zone" in the manner shown on Attachment 2, together with the site-specific zoning exceptions identified in Table 2 of Attachment 4

 A related Draft Plan of Subdivision File 19T-22V013 as shown on Attachment 2, to facilitate a residential plan of subdivision consisting of the following:

Lots/	Land Use	Area
Blocks		(ha)
Blocks 1-30	Low Density Residential	1.68
Block 31	Future Residential	0.13
Block 32	Stormwater	0.56
	Management	
Block 33	Open Space	0.98
Block 34	Road Widening	0.02
Street A	Streets/Roads	0.31
Total		3.68ha

Public Notice was provided in accordance with the Planning Act and Council's Notification Protocol

a) Date the Notice of Public Meeting was circulated: December 22, 2022.

The Notice of Public Meeting was also posted on the City's website at www.vaughan.ca and Notice Signs were installed along both Weston Road and Kirby Road in accordance with the City's Notice Signs Procedures and Protocols

- b) Circulation Area: To all property owners within 750 m of the Subject Lands, including the residential properties to the south, and to the MacKenzie Ridge Ratepayers Association and to anyone on file with the Office of the City Clerk having requested notice
- c) The following is a summary of written comments received as of February 14th, 2023. The comments are organized by theme as follows:

Proposed Park Blocks and Road Alignment for Future Development Blocks

- The development shows a park block contemplated on future development lands not part of the Applications which is of concern (shown on Attachment 3).
- Concerns regarding the proposed road alignment within the future development blocks extending to Weston Road (within Block 34) lining up with existing roads extending to Weston Road from Block 41 to the west (shown on Attachment 2).

Any additional written comments received will be forwarded to the Office of the City Clerk to be distributed to the Committee of the Whole as a Communication and be reviewed and addressed by the Development Planning Department in a future technical report to the Committee of the Whole

Analysis and Options

An amendment to Vaughan Official Plan 2010 for Parcels #1 and #2 is required to permit the development

Parcel #1 – Official Plan Amendment Application File OP.22.017

Official Plan Designation:

- "Community Areas", "Natural Areas and Countryside" and within the Greenbelt Plan Area on Schedule 1 – Urban Structure by Vaughan Official Plan 2010 ('VOP 2010')
- "Greenbelt Natural System Areas" and "Low-Rise Residential" by Vaughan Official Plan, 2010, Vol. 2 - Section 11.4 Highway 400 North Employment Lands Secondary Plan
- This designation permits low-rise residential uses within the "Low-Rise Residential" land use designation
- An amendment to VOP 2010 is required to redesignate the lands to permit the proposed residential uses which include townhouses and mid-rise buildings

Parcel #2 – Official Plan Amendment Application File OP.22.018

Official Plan Designation:

- "Community Areas", "Natural Areas and Countryside" and within the Greenbelt Plan Area on Schedule 1 – Urban Structure by Vaughan Official Plan 2010 ('VOP 2010')
- "Greenbelt Natural System Areas" and "Low-Rise Residential" by Vaughan Official Plan, 2010, Vol. 2 - Section 11.4 Highway 400 North Employment Lands Secondary Plan
- This designation permits low-rise residential uses within the "Low-Rise Residential" land use designation
- An amendment to VOP 2010 is required to redesignate the lands to permit the proposed residential uses which include townhouses and mid-rise buildings

Council enacted Zoning By-law 001-2021 on October 20, 2021, as the new Vaughan Comprehensive Zoning By-law

Applications to amend both Zoning By-law 1-88 and Zoning By-law 001-2021 are required because Zoning By-law 001-2021 is not in force for the Subject Lands due to it being under appeal.

Parcel #1 - Zoning By-law Amendment File Z.22.037

Zoning By-law 1-88:

 "A – Agricultural Zone" and "OS1 – Open Space Conservation Zone" by Zoning Bylaw 1-88

- These Zones do not permit the proposed uses
- The Owners propose to rezone the Subject Lands to "RA3 Apartment Residential Zone", "RT1 Residential Townhouse Zone", "R3 Residential Zone", "R4 Residential Zone", "OS1 Open Space Conservation Zone" and "OS2 Open Space Park Zone" together with the site-specific zoning exceptions shown on Attachment 2 and included in Table 1 of Attachment 4 to permit the Development

Zoning By-law 001-2021:

- "EP Environmental Protection Zone" and "FD-1110 Future Development Zone" subject to site specific exception 1110 by Zoning By-law 001-2021
- These Zones do not permit the proposed uses
- The Owners propose to rezone the Subject Lands to "R3 Third Density Residential Zone", "R4 – Fourth Density Residential Zone", "RM3 – Multiple Unit Residential Zone", "RT1 – Townhouse Residential Zone", "OS1 – Public Open Space Zone", and "EP – Environmental Protection Zone" together with the site-specific zoning exceptions shown on Attachment 2 and included in Table 2 of Attachment 4 to permit the Development

Parcel #2 - Zoning By-law Amendment File Z.22.038

Zoning By-law 1-88

- "A Agricultural Zone" and "OS1 Open Space Conservation Zone" by Zoning Bylaw 1-88 "A – Agricultural Zone" and "OS1 – Open Space Conservation Zone" by Zoning By-law 1-88
- These Zones do not permit the proposed uses
- The Owners propose to rezone the Subject Lands to "A Agricultural Zone", "RA3 Apartment Residential Zone", "RT1 – Residential Townhouse Zone", "OS1 – Open Space Conservation Zone" and "OS2 – Open Space Park Zone" together with the site-specific zoning exceptions shown on Attachment 2 and included in Table 1 of Attachment 4 to permit the Development

Zoning By-law 001-2021

- "EP Environmental Protection Zone" and "FD-1110 Future Development Zone" subject to site specific exception 1110 by Zoning By-law 001-2021
- These Zones do not permit the proposed uses
 The Owners propose to rezone the Subject Lands to "RM3 Multiple Unit
 Residential Zone", "RT1 Townhouse Residential Zone", "OS1 Public Open
 Space Zone", "EP Environmental Protection Zone" and "FD Future Development
 Zone" together with the site-specific zoning exceptions shown on Attachment 2 and
 included in Table 2 of Attachment 4 to permit the Development

Parcel #3 - Zoning By-law Amendment File Z.22.039

Zoning By-law 1-88:

 "A – Agricultural Zone" and "OS1 – Open Space Conservation Zone" by Zoning Bylaw 1-88."A – Agricultural Zone" and "OS1 – Open Space Conservation Zone" by Zoning By-law 1-88

- These Zones do not permit the proposed uses
- The Owners propose to rezone the Subject Lands "R3 Residential Zone", "R4 Residential Zone", "OS1 – Open Space Conservation Zone" and "OS2 – Open Space Park Zone" together with the site-specific zoning exceptions shown on Attachment 2 and included in Table 1 of Attachment 4 to permit the Development

Zoning By-law 001-2021:

- "EP Environmental Protection Zone" and "FD-1110 Future Development Zone" subject to site specific exception 1110 by Zoning By-law 001-2021.
- These Zones do not permit the proposed uses
- The Owners propose to rezone the Subject Lands to "R3 Third Density Residential Zone", "R4 – Fourth Density Residential Zone", "OS1 – Public Open Space Zone" and "EP – Environmental Protection Zone" together with the site-specific zoning exceptions shown on Attachment 2 and included in Table 2 of Attachment 4 to permit the Development

Following a preliminary review of the Applications, the Development Planning Department has identified the following matters to be reviewed in greater detail

	MATTERS TO BE REVIEWED	COMMENT(S)
а.	Conformity and Consistency with Provincial Policies, York Region and City Official Plan Policies	 The Applications will be reviewed for consistency and conformity with the Provincial Policy Statement, 2020 (the 'PPS'), A Place to Grow: Growth Plan for the Greater Golden Horseshoe, 2019, as amended (the 'Growth Plan'), the policies of the York Region Official Plan, 2022 ('YROP') and VOP 2010 Vol. 2 - Section 11.4 Highway 400 North Employment Lands Secondary Plan The appropriateness of the amendments to VOP 2010 Vol. 2 will be reviewed in consideration of the proposed land use designation, building height and density as well as the surrounding land uses including the residential community to the south
b.	Appropriateness of Amendments to Zoning By-laws 1- 88 and 001-2021	 The appropriateness of the rezoning and site-specific exceptions will be reviewed in consideration of the existing and planned surrounding land uses
C.	Related Draft Plan of Subdivision Applications (19T-22V011, 19T- 22V012 and 19T- 22V013)	 Should the Applications be approved, the required conditions will be included to address site access, road alignments and connections, servicing and grading, environmental, noise, and other municipal, regional and public agency and utility requirements.

	MATTERS TO BE REVIEWED	COMMENT(S)
d.	Studies and Reports	 The Owners submitted studies and reports in support of the Applications available on the city's website at <u>https://maps.vaughan.ca/planit/</u> (PLANit Viewer) and must be approved to the satisfaction of the City or respective approval authority. Additional studies and/or reports may be required as part of the application review process
е.	Allocation and Servicing	 The availability of water and sanitary servicing capacity for the Development must be identified and allocated by Vaughan Council, if the applications are approved. If servicing allocation is unavailable, the lands will be zoned with a Holding Symbol "(H)", which will be removed once servicing capacity is identified and allocated to the lands by Vaughan Council
f.	Urban Design Guidelines	 The Development will be reviewed in consideration of the City of Vaughan City-wide Urban Design Guidelines
g.	Public Agency/Municipal Review	 The Applications must be reviewed by York Region, the Toronto and Region Conservation Authority (TRCA), TransCanada Pipelines Limited, external public agencies and utilities and the Public, Separate, and French School Boards
h.	Sustainable Development	 The Applications will be reviewed in consideration of the City of Vaughan's Policies and Sustainability Metrics Program. The Development provides a Gold score of 41
i.	Parkland Dedication	 The Applications will be reviewed in consideration of the requirements of the <i>Planning Act</i> and the City of Vaughan's Parkland Dedication Policy
j.	The CBC By-law will be applicable	 The development meets the criteria for Community Benefits Charges ('CBC'). The City passed the CBC By-law on September 14, 2022, which is therefore the applicable mechanism used to collect community benefits

	MATTERS TO BE REVIEWED	COMMENT(S)
k.	Affordable Housing	 The Applications will be reviewed in consideration of Provincial, Regional and City policies to ensure that the development provides an appropriate level, range and mix of unit sizes and types to meet the City's affordable housing goals. At this time, the Applications do not propose or contemplate any affordable housing or units
Ι.	Existing Residential Community to the South	 The Owner shall address and ensure that the development is mindful and compatible with the existing residential community to the south. The development includes single detached dwellings that will back onto the rear property lines of the existing estate residential dwelling lots to the south
m.	TRCA	 The Subject lands contain natural features including a Provincially Significant Wetland (PSW) and are within the Regulated Area of the TRCA. The Owner shall ensure the appropriate buffers are provided to said features to the satisfaction of the TRCA and City prior to approval.
n.	TransCanada PipeLines Limited (TCPL)	 A TransCanada Pipeline runs east-west along the northerly boundary of Parcel #2. Parcel #2 proposes medium-density residential uses and Townhouse residential uses (refer to Attachments 2 to 3) TCPL has provided development and regulatory requirements for the development to be included as conditions of the related Draft Plan approval and Subdivision Agreement. TCPL is requesting a Noise and Vibration Study for development within 750 m of the TransCanada compressor station. Additional conditions include obtaining approval from TCPL prior to any form of construction, disturbance, or use of, along or under a TCPL right-of-way
0.	Tree Protection	 Should the Applications be approved, the Owners will be required to enter into a Tree Protection Agreement with the City of Vaughan in accordance with By-law 052-2018 to protect any existing trees on the Subject Lands that are in good condition.

	MATTERS TO BE REVIEWED	COMMENT(S)	
p.	МТО	 The Applications are subject to review by the MTO as the Subject Lands are in close proximity to Highway 400. A 14 m setback may be required. 	

Financial Impact

There are no financial requirements for new funding associated with this report

Broader Regional Impacts/Considerations

The Applications have been circulated to the York Region Community Planning and Development Services Department for review and comment. Any issues will be addressed when the technical report is considered. The Owners have requested exemption of Regional Approval for OP.22.017 and OP.22.018. At the time of the preparation of this report, exemption from York Region approval was not confirmed

Conclusion

The preliminary issues identified in this report and any other issues identified through the processing of the Applications will be considered in the technical review of the Applications. Comments from the public and Vaughan Council expressed at the Public Meeting or in writing will be addressed in a comprehensive report to a future Committee of the Whole meeting

For more information, please contact Christina Ciccone, Senior Planner, Development Planning Department, ext. 8773

Attachments

- 1. Context and Location Map
- 2. Proposed Official Plan, Zoning and Draft Plans of Subdivision
- 3. Master Landscape Plan
- 4. Site Specific Exceptions Zoning Tables, By-laws 1-88 and 001-2021

Prepared by

Christina Ciccone, Senior Planner, ext. 8773 Mark Antoine, Senior Manager of Development Planning, ext. 8212 Carmela Marrelli, Senior Manager of Development Planning, ext. 8791 Nancy Tuckett, Director, Director of Development Planning, ext. 8529

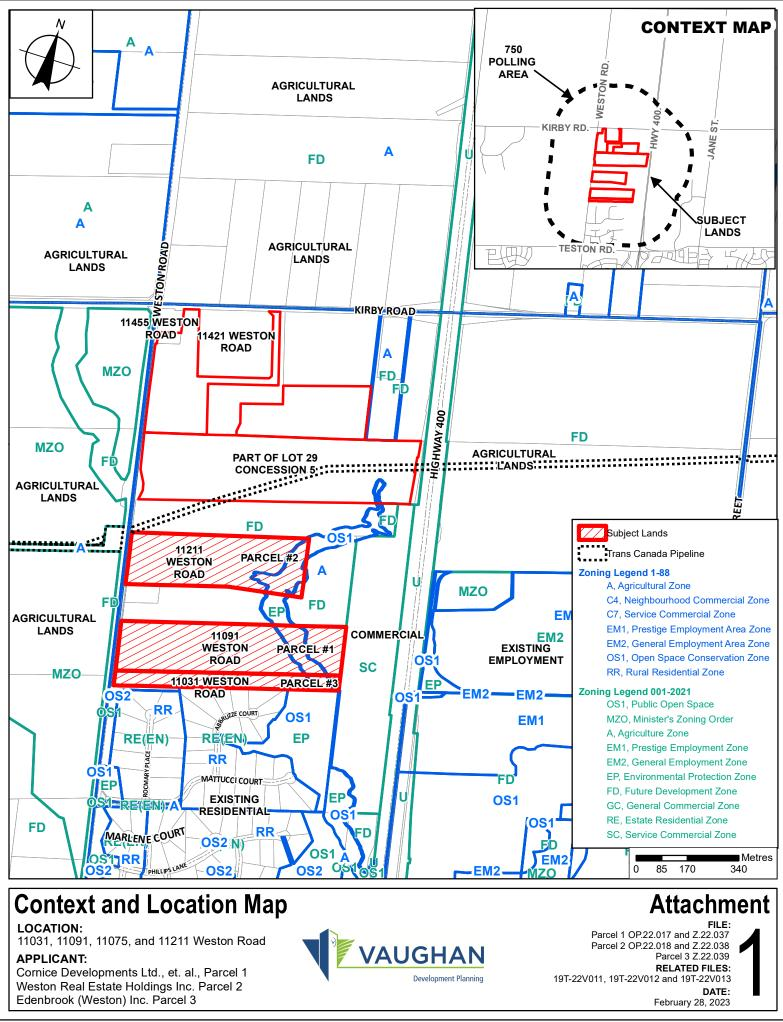
Approved by

enoing

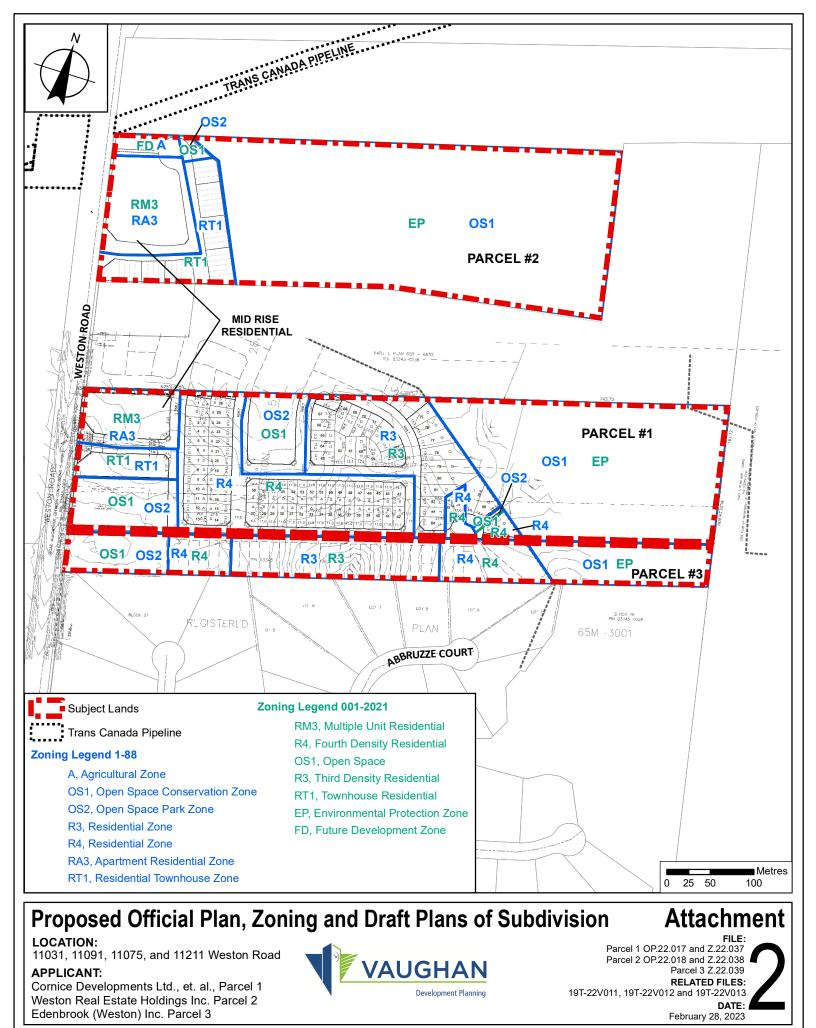
Haiqing Xu, Deputy City Manager, Planning and Growth Management

Reviewed by

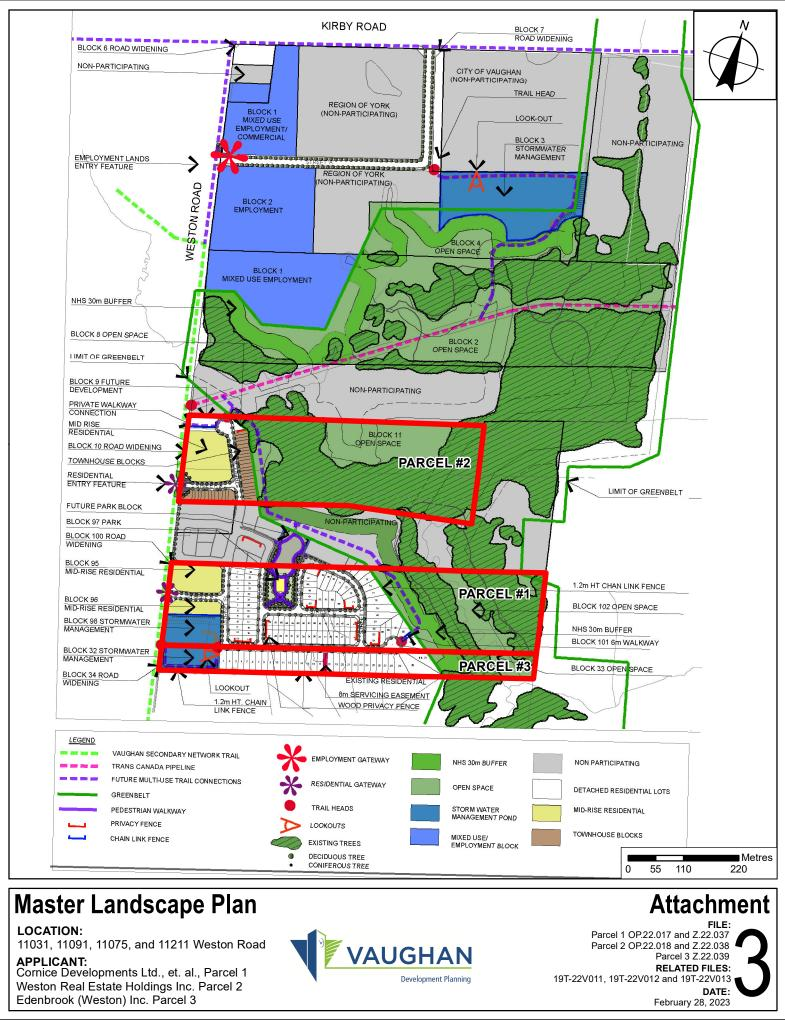
Nick Spensieri, City Manager



N:\GIS_Archive\Attachments\Block34W\SouthLands\Jan4_Block34W_C_1_Context&LocationMap_S.mx



N:\GIS_Archive\Attachments\Block34W\SouthLands\Jan4_Block34W_C_2_OP_Zoning_DraftPlan_S.mxo



l:\GIS_Archive\Attachments\Block34W\SouthLands\Jan4_Block34W_C_3_LandscapePlan_S.mxd

Parcel #1 - Zoning By-law Amendment File Z.22.037

Zoning By-law 1-88

Table 1

	Zoning By-law 1-88 Standard	RA3 Residential Zone Requirement	Proposed Exceptions to the RA3 Residential Zone Requirement
a.	Minimum Front Yard	7.5 m	3 m
b.	Minimum Interior Side Yard	4.5 m	3 m
C.	Minimum Exterior Side Yard	7.5 m	3 m
d.	Minimum Rear Yard	7.5 m	3 m
e.	Minimum Lot Area	67 m² /unit	20 m²/unit
f.	Maximum Building Height	44 m	48 m
g.	Definition of a "Landscape Area"	Means an area of land comprising trees, shrubs, flowers, grass or other horticultural elements. Landscaping may include paths, patios, walkways, decorative stonework or other architectural elements.	Shall mean an area of land used exclusively for soft and hard landscape.
h.	Minimum Landscaped Area	A strip of land not less than 6 m in width shall be provided along a lot line which abuts a street line, and shall be used for no other purpose than landscaping.	Minimum landscape strip shall be 3 m

Proposed Exceptions to Zoning By-law 1-88 **RA3 Residential Zone** the RA3 Residential Zone Standard Requirement Requirement Minimum Soft A minimum of 60% of the Minimum required i. landscape area shall be Landscaped Area required Minimum Landscaped Front or 33% composed of soft and Exterior Yard as defined in hard landscaping. Section 4.1.4 f) shall be composed of soft landscaping. Bachelor Unit - 15 m² Bachelor Unit - 4 m² Minimum Amenity Area j minimum indoor/outdoor per unit One Bedroom Unit - 20 m² One Bedroom Unit - 4 m² minimum indoor/outdoor per unit minimum Two Bedroom Unit - 55 m² minimum Two Bedroom Unit - 4 m² indoor/outdoor per unit Three Bedroom Unit - 90 m² minimum Three Bedroom Unit- 4 m² indoor/outdoor per unit Four Bedroom Unit or larger -110 m² minimum Four Bedroom Unit or larger - 4 m² indoor/outdoor per unit **Proposed Exceptions to** Zoning By-law 1-88 **R3 Residential Zone** the R3 Residential Zone Standard Requirement Requirement Maximum Lot Coverage 40% 50% k. Minimum Exterior Side Ι. 4.5 m 2.4 m Yard Minimum Rear Yard 7.5 m m. 6 m 360 m² /unit 315 m²/unit Minimum Lot Area n. 9.5 m Maximum Building 11 m 0. Height

	Zoning By-law 1-88 Standard	R3 Residential Zone Requirement	Proposed Exceptions to the R3 Residential Zone
р.	Definition of a "Landscape Area"	Means an area of land comprising trees, shrubs, flowers, grass or other horticultural elements. Landscaping may include paths, patios, walkways, decorative stonework or other architectural elements.	Requirement Shall mean an area of land used exclusively for soft and hard landscape.
q.	Minimum Soft Landscaped Area	A minimum of 60% of the required Minimum Landscaped Front or Exterior Yard as defined in Section 4.1.4 f) shall be composed of soft landscaping.	Minimum required landscape area shall be 33% composed of soft and hard landscaping.
r.	Maximum Lot Coverage	45%	55%
S.	Minimum Lot Area	271 m ² /unit	240 m ² /unit
t.	Maximum Building Height	44 m	12 m
U.	Definition of a "Landscape Area"	Means an area of land comprising trees, shrubs, flowers, grass or other horticultural elements. Landscaping may include paths, patios, walkways, decorative stonework or other architectural elements.	Shall mean an area of land used exclusively for soft and hard landscape.

	Zaning Divlow 4.00 D2 Desidential Zana Proposed Exceptions to		
	Zoning By-law 1-88 Standard	R3 Residential Zone Requirement	the R3 Residential Zone Requirement
v.	Minimum Soft Landscaped Area	A minimum of 60% of the required Minimum Landscaped Front or Exterior Yard as defined in Section 4.1.4 f) shall be composed of soft landscaping.	Minimum required landscape area shall be 33% composed of soft and hard landscaping.
	Zoning By-law 1-88 Standard	R4 Residential Zone Requirement	Proposed Exceptions to the R4 Residential Zone Requirement
W.	Maximum Lot Coverage	45%	55%
Х.	Minimum Lot Area	271 m²/unit	240 m²/unit
у.	Maximum Building Height	44 m	12 m
Ζ.	Definition of a "Landscape Area"	Means an area of land comprising trees, shrubs, flowers, grass or other horticultural elements. Landscaping may include paths, patios, walkways, decorative stonework or other architectural elements.	Shall mean an area of land used exclusively for soft and hard landscape.
aa.	Minimum Soft Landscaped Area	A minimum of 60% of the required Minimum Landscaped Front or Exterior Yard as defined in Section 4.1.4 f) shall be composed of soft landscaping.	Minimum required landscape area shall be 33% composed of soft and hard landscaping.

	Zoning By-law 1-88	RT1 Residential Zone	Proposed Exceptions to the RT1 Residential Zone
	Standard	Requirement	Requirement
bb.	Minimum Lot Depth	Standard Lot – 27 m On a Lot Accessed by a	24 m
		Lane - 30 m	
CC.	Minimum Exterior Side Yard	4.5 m	2.4 m
dd.	Maximum Building Height	11 m	12 m
ee.	Definition of a "Landscape Area"	Means an area of land comprising trees, shrubs, flowers, grass or other horticultural elements. Landscaping may include paths, patios, walkways, decorative stonework or other architectural elements.	Shall mean an area of land used exclusively for soft and hard landscape.
ff.	Minimum Soft Landscaped Area	A minimum of 60% of the required Minimum Landscaped Front or Exterior Yard as defined in Section 4.1.4 f) shall be composed of soft landscaping.	Minimum required landscape area shall be 33% composed of soft and hard landscaping.
	Zoning By-law 1-88 Standard	OS1 – Open Space Conservation Zone Requirement	Proposed Exceptions to the OS1 – Open Space Conservation Zone Requirement
gg.	Permitted Uses	Permitted uses include Recreational, Institutional and Conservation. Stormwater Management Facilities are not a Permitted Use.	Permit the additional following Uses: - Stormwater Management Facility

		OS1 – Open Space	Proposed Exceptions to
	Zoning By-law 1-88 Standard	Conservation Zone Requirement	the OS1 – Open Space Conservation Zone Requirement
hh.	Definition of a "Landscape Area"	Means an area of land comprising trees, shrubs, flowers, grass or other horticultural elements. Landscaping may include paths, patios, walkways, decorative stonework or other architectural elements.	Shall mean an area of land used exclusively for soft and hard landscape.
ii.	Minimum Soft Landscaped Area	A minimum of 60% of the required Minimum Landscaped Front or Exterior Yard as defined in Section 4.1.4 f) shall be composed of soft landscaping.	Minimum required landscape area shall be 33% composed of soft and hard landscaping.
	Zoning By-law 1-88 Standard	OS2 – Open Space Park Zone Requirement	Proposed Exceptions to the OS2 – Open Space Park Zone Requirement
jj.	Permitted Uses	A Community Garden and a Stormwater Management Facility are not permitted uses.	Permit the additional following uses: -Community Garden -Stormwater Management Facility
kk.	Definition of a "Landscape Area"	Means an area of land comprising trees, shrubs, flowers, grass or other horticultural elements. Landscaping may include paths, patios, walkways, decorative stonework or other architectural elements.	Shall mean an area of land used exclusively for soft and hard landscape.

	Zoning By-law 1-88 Standard	OS2 – Open Space Park Zone Requirement	Proposed Exceptions to the OS2 – Open Space Park Zone Requirement
II.	Minimum Soft	A minimum of 60% of the	Minimum required
	Landscaped Area	required Minimum	landscape area shall be
		Landscaped Front or	33% composed of soft and
		Exterior Yard as defined in	hard landscaping.
		Section 4.1.4 f) shall be	
		composed	
		of soft landscaping.	
mm.	Minimum Front Yard	15 m	9 m
nn.	Minimum Interior Side	15 m	4.5 m
	Yard		
00.	Minimum Exterior Side	15 m	4.5 m
	Yard		

Additional zoning exceptions may be identified through the detailed review of the Applications and will be considered in a technical report to a future Committee of the Whole meeting.

Zoning By-law 001-2021

<u>Table 2</u>

	Zoning By-law 001-2021 Standard	R3 - Third Density Residential Zone Requirement	Proposed Exceptions to the R3 - Third Density Residential Zone Requirement
a.	Maximum Height	9.5 m	11 m
b.	Definition of "Landscape"	Means an area of land used exclusively for soft landscape.	Landscape, shall mean an area of land used exclusively for soft and hard landscape.
с.	Definition of "Landscape, Hard"	Means an area of land surfaced by materials such as unit pavers, patio stones, concrete, decorative stonework or other architectural elements designed and used to enhance the visual amenity of a property.	Shall mean an area of land surfaced by materials such as unit pavers, patio stones, concrete, decorative stonework or other architectural elements designed, including planters, and used to enhance the visual amenity of a property.
	Zoning By-law 001-2021 Standard	R4 - Fourth Density Residential Zone Requirement	Proposed Exceptions to the R4 - Fourth Density Residential Zone Requirement
d.	•••	-	
d. e.	001-2021 Standard	Residential Zone Requirement	R4 - Fourth Density Residential Zone Requirement

	Zoning By-law 001-2021 Standard	RM3 - Fourth Density Residential Zone Requirement	Proposed Exceptions to the RM3 - Fourth Density Residential Zone Requirement
g.	Maximum Height	11 m	12 m
h.	Definition of "Landscape"	Means an area of land used exclusively for soft landscape.	Landscape, shall mean an area of land used exclusively for soft and hard landscape.
i.	Definition of "Landscape, Hard"	Means an area of land surfaced by materials such as unit pavers, patio stones, concrete, decorative stonework or other architectural elements designed and used to enhance the visual amenity of a property.	Shall mean an area of land surfaced by materials such as unit pavers, patio stones, concrete, decorative stonework or other architectural elements designed, including planters, and used to enhance the visual amenity of a property.
j.	Minimum Lot Area	65 m ² /unit	20 m ² /unit
k.	Minimum Front Yard	7.5 m	3 m
I.	Minimum Rear Yard	7.5 m	3 m
m.	Minimum Interior Side Yard	7.5 m	3 m
n.	Minimum Exterior Side Yard	7.5 m	3 m
0.	45-degress Angular Plane Requirement	A 45-degree angular plane shall be required in RM3 Zone and shall be applied from the rear lot line. This provision shall apply where the RM3 Zone abuts any other Residential Zone except another RM2 or RM3 Zone.	Shall Not Apply
р.	Minimum podium height	10.5 m	Shall Not Apply

		Zoning By-law 001-2021 Standard	RM3 - Fourth Density Residential Zone Requirement	
q.	Maximum podium height	20 m	Shall Not Apply	
r.	Minimum tower step-back	3 m	Shall Not Apply	
S.	Maximum tower floor plate	850 m	Shall Not Apply	
t.	Minimum tower separation	30 m	Shall Not Apply	
u.	Minimum tower setback from any rear lot line and interior side lot line	12.6 m	Shall Not Apply	

Additional zoning exceptions may be identified through the detailed review of the Applications and will be considered in a technical report to a future Committee of the Whole meeting.

Parcel #2 - Zoning By-law Amendment File Z.22.038

Zoning By-law 1-88

<u>Table 1</u>

	Zoning By-law 1- 88 Standard	RA3 Residential Zone Requirement	Proposed Exceptions to the RA3 Residential Zone Requirement
a.	Minimum Front Yard	7.5 m	3 m
b.	Minimum Interior Side Yard	4.5 m	3 m
C.	Minimum Exterior Side Yard	7.5 m	3 m
d.	Minimum Rear Yard	7.5 m	3 m
e.	Minimum Lot Area	67 m²/unit	20 m ² /unit
f.	Maximum Building Height	44 m	48 m
g.	Definition of a "Landscape Area"	Means an area of land comprising trees, shrubs, flowers, grass or other horticultural elements. Landscaping may include paths, patios, walkways, decorative stonework or other architectural elements.	Shall mean an area of land used exclusively for soft and hard landscape.

			Proposed Exceptions to the
	Zoning By-law 1- 88 Standard	RA3 Residential Zone Requirement	RA3 Residential Zone Requirement
h.	Minimum Landscaped Area	A strip of land not less than 6.0 m in width shall be provided along a lot line which abuts a street line, and shall be used for no other purpose than landscaping.	Minimum landscape strip shall be 3 m.
i.	Minimum Soft Landscaped Area	A minimum of sixty percent (60%) of the required Minimum Landscaped Front or Exterior Yard as defined in Section 4.1.4 f) shall be composed of soft landscaping.	Minimum required landscape area shall be 33% composed of soft and hard landscaping.
j	Minimum Amenity Area Zoning By-law 1- 88 Standard	Bachelor Unit - 15 m ² minimum One Bedroom Unit - 20 m ² minimum Two Bedroom Unit - 55 m ² minimum Three Bedroom Unit - 90 m ² minimum Four Bedroom Unit or larger - 110 m ² minimum RT1 Residential Zone Requirement	Bachelor Unit - 4 m ² indoor/outdoor per unit One Bedroom Unit - 4 m ² indoor/outdoor per unit minimum Two Bedroom Unit - 4 m ² indoor/outdoor per unit Three Bedroom Unit - 4 m ² indoor/outdoor per unit Four Bedroom Unit or larger - 4 m ² indoor/outdoor per unit Proposed Exceptions to the RT1 Residential Zone
k.	Minimum Lot	Standard Lot – 27 m	Requirement
κ.	Depth	On a Lot Accessed by a Lane - 30 m	24 m
١.	Minimum Exterior Side Yard	4.5 m	2.4 m
m.	Maximum Building Height	11 m	12 m

	By law 1 66 and By law 661 2021			
	Zoning By-law 1- 88 Standard	RT1 Residential Zone Requirement	Proposed Exceptions to the RT1 Residential Zone Requirement	
n.	Definition of a "Landscape Area"	Means an area of land comprising trees, shrubs, flowers, grass or other horticultural elements. Landscaping may include paths, patios, walkways, decorative stonework or other architectural elements.	Shall mean an area of land used exclusively for soft and hard landscape.	
0.	Minimum Soft Landscaped Area	A minimum of sixty percent (60%) of the required Minimum Landscaped Front or Exterior Yard as defined in Section 4.1.4 f) shall be composed of soft landscaping.	Minimum required landscape area shall be 33% composed of soft and hard landscaping.	
	Zoning By-law 1- 88 Standard	OS1 – Open Space Conservation Zone Requirement	Proposed Exceptions to the OS1 – Open Space Conservation Zone Requirement	
р.	Permitted Uses	Permitted uses include Recreational, Institutional and Conservation. Stormwater Management Facilities are not a Permitted Use.	Permit the additional following Uses: - Stormwater Management Facility	
q.	Definition of a "Landscape Area"	Means an area of land comprising trees, shrubs, flowers, grass or other horticultural elements. Landscaping may include paths, patios, walkways, decorative stonework or other architectural elements.	Shall mean an area of land used exclusively for soft and hard landscape.	

	Zoning By-law 1- 88 Standard	OS1 – Open Space Conservation Zone Requirement	Proposed Exceptions to the OS1 – Open Space Conservation Zone Requirement	
r.	Minimum Soft Landscaped Area	A minimum of sixty percent (60%) of the required Minimum Landscaped Front or Exterior Yard as defined in Section 4.1.4 f) shall be composed of soft landscaping.	Minimum required landscape area shall be 33% composed of soft and hard landscaping.	
	Zoning By-law 1- 88 Standard	OS2 – Open Space Park Zone Requirement	Proposed Exceptions to the OS2 – Open Space Park Zone Requirement	
S.	Permitted Uses	A Community Garden and a Stormwater Management Facility are not permitted uses.	Permit the additional following uses: -Community Garden -Stormwater Management Facility	
t.	Definition of a "Landscape Area"	Means an area of land comprising trees, shrubs, flowers, grass or other horticultural elements. Landscaping may include paths, patios, walkways, decorative stonework or other architectural elements.	shall mean an area of land used exclusively for soft and hard landscape.(please add header) I can't add a comment on side	
(u.	Minimum Soft Landscaped Area	A minimum of sixty percent (60%) of the required Minimum Landscaped Front or Exterior Yard as defined in Section 4.1.4 f) shall be composed of soft landscaping.	Minimum required landscape area shall be 33% composed of soft and hard landscaping.	
۷.	Minimum Front Yard	15 m	9 m	
W.	Minimum Interior Side Yard	15 m	4.5 m	
Х.	Minimum Exterior Side Yard	15 m	4.5 m	

Additional zoning exceptions may be identified through the detailed review of the Applications and will be considered in a technical report to a future Committee of the Whole meeting.

Zoning By-law 001-2021

<u>Table 2</u>

	Zoning By-law 001-2021 Standard	RM3 – Multiple Unit Residential Zone Requirement	Proposed Exceptions to the RM3 - Multiple Unit Residential Zone Requirement
а.	Maximum Height	11 m	12 m
b.	Definition of "Landscape"	Means an area of land used exclusively for soft landscape.	Landscape, shall mean an area of land used exclusively for soft and hard landscape.
С.	Definition of "Landscape, Hard"	Means an area of land surfaced by materials such as unit pavers, patio stones, concrete, decorative stonework or other architectural elements designed and used to enhance the visual amenity of a property.	Shall mean an area of land surfaced by materials such as unit pavers, patio stones, concrete, decorative stonework or other architectural elements designed, including planters, and used to enhance the visual amenity of a property.
d.	Minimum Lot Area	65 m ² /unit	20 m ² /unit
e.	Minimum Front Yard	7.5 m	3 m
f.	Minimum Rear Yard	7.5 m	3 m
g.	Minimum Interior Side Yard	7.5 m	3 m
h.	Minimum Exterior Side Yard	7.5 m	3 m

	Zoning By-law	RM3 – Multiple Unit	Proposed Exceptions to the
	001-2021	Residential Zone	RM3 - Multiple Unit Residential
	Standard	Requirement	Zone Requirement
i.	45-degress	A 45-degree angular plane	Shall Not Apply
	Angular Plane	shall be required in RM3	
	Requirement	Zone and shall be applied	
		from the rear lot line. This	
		provision shall apply where	
		the RM3 Zone abuts any	
		other Residential Zone	
		except another RM2 or RM3	
		Zone.	
j.	Minimum podium	10.5 m	Shall Not Apply
	height		
k.	Maximum podium	20 m	Shall Not Apply
	height		
Ι.	Minimum tower	3 m	Shall Not Apply
	step-back		
m.	Maximum tower	850 m	Shall Not Apply
	floor plate		
n.	Minimum tower	30 m	Shall Not Apply
	separation		
0.	Minimum tower	12.6 m	Shall Not Apply
	setback from any		
	rear lot line and		
	interior side lot line		

Additional zoning exceptions may be identified through the detailed review of the Applications and will be considered in a technical report to a future Committee of the Whole meeting.

Attachment 4: Site Specific Exceptions - Zoning Tables By-law 1-88 and By-law 001-2021 Parcel #3 - Zoning By-law Amendment File Z.22.039

Zoning By-law 1-88

Table 1

	Zoning By-law 1-88 Standard	R3 Residential Zone Requirement	Proposed Exceptions to the R3 Residential Zone Requirement
a.	Maximum Lot Coverage	40%	50%
b.	Minimum Exterior Side Yard	4.5 m	2.4 m
C.	Minimum Rear Yard	7.5 m	6 m
d.	Minimum Lot Area	360 m²/unit	315 m²/unit
e.	Maximum Building Height	9.5 m	11 m
f.	Definition of a "Landscape Area"	Means an area of land comprising trees, shrubs, flowers, grass or other horticultural elements. Landscaping may include paths, patios, walkways, decorative stonework or other architectural elements.	Shall mean an area of land used exclusively for soft and hard landscape.
g.	Minimum Soft Landscaped Area	A minimum of sixty percent (60%) of the required Minimum Landscaped Front or Exterior Yard as defined in Section 4.1.4 f) shall be composed of soft landscaping.	Minimum required landscape area shall be 33% composed of soft and hard landscaping.

	Zoning By-law	R4 Residential Zone	Proposed Exceptions to the R4 Residential Zone
	1-88 Standard	Requirement	Requirement
h.	Maximum Lot Coverage	45%	55%
i.	Minimum Lot Area	271 m ² /unit	240 m ² /unit
j.	Maximum Building Height	44 m	12 m
k.	Definition of a "Landscape Area"	Means an area of land comprising trees, shrubs, flowers, grass or other horticultural elements. Landscaping may include paths, patios, walkways, decorative stonework or other architectural elements.	Shall mean an area of land used exclusively for soft and hard landscape.
Ι.	Minimum Soft Landscaped Area	A minimum of sixty percent (60%) of the required Minimum Landscaped Front or Exterior Yard as defined in Section 4.1.4 f) shall be composed of soft landscaping.	Minimum required landscape area shall be 33% composed of soft and hard landscaping.
	Zoning By-law 1-88 Standard	OS1 – Open Space Conservation Zone Requirement	Proposed Exceptions to the OS1 – Open Space Conservation Zone Requirement
m.	Permitted Uses	Permitted uses include Recreational, Institutional and Conservation. Stormwater Management Facilities are not a Permitted Use.	Permit the additional following Uses: - Stormwater Management Facility

Proposed Exceptions to the OS1 – Open Space OS1 – Open Space **Zoning By-law Conservation Zone** 1-88 Standard **Conservation Zone** Requirement Requirement Definition of a Shall mean an area of land used Means an area of land n. comprising trees, "Landscape exclusively for soft and hard Area" shrubs, flowers, grass or other landscape. horticultural elements. Landscaping may include paths, patios, walkways, decorative stonework or other architectural elements. Minimum Soft A minimum of sixty percent Minimum required landscape ο. Landscaped Area (60%) of the required Minimum area shall be 33% composed of Landscaped Front or Exterior soft and hard landscaping. Yard as defined in Section 4.1.4 f) shall be composed of soft landscaping. Proposed Exceptions to the Zoning By-law **OS2 – Open Space Park OS2 – Open Space Park Zone** 1-88 Standard Zone Requirement Requirement Permitted Uses A Community Garden and a Permit the additional following р. Stormwater Management uses: Facility are not permitted uses. -Community Garden -Stormwater Management Facility Definition of a Means an area of land shall mean an area of land used q. "Landscape comprising trees, exclusively for soft and hard Area" shrubs, flowers, grass or other landscape. horticultural elements. Landscaping may include paths, patios, walkways, decorative stonework or other architectural elements. Minimum Soft Minimum required landscape r. A minimum of sixty percent Landscaped Area (60%) of the required Minimum area shall be 33% composed of Landscaped Front or Exterior soft and hard landscaping. Yard as defined in Section 4.1.4 f) shall be composed of soft landscaping.

	Zoning By-law 1-88 Standard	OS2 – Open Space Park Zone Requirement	Proposed Exceptions to the OS2 – Open Space Park Zone Requirement
S.	Minimum Front Yard	15 m	9 m
t.	Minimum Interior Side Yard	15 m	4.5 m
u.	Minimum Exterior Side Yard	15 m	4.5 m

Additional zoning exceptions may be identified through the detailed review of the Applications and will be considered in a technical report to a future Committee of the Whole meeting.

Zoning By-law 001-2021

<u>Table 2</u>

	Zoning By-law 001-2021 Standard	R3 - Third Density Residential Zone Requirement	Proposed Exceptions to the R3 - Third Density Residential Zone Requirement
a.	Maximum Height	9.5 m	11 m
b.	Definition of "Landscape"	Means an area of land used exclusively for soft landscape.	Landscape, shall mean an area of land used exclusively for soft and hard landscape.
C.	Definition of "Landscape, Hard"	Means an area of land surfaced by materials such as unit pavers, patio stones, concrete, decorative stonework or other architectural elements designed and used to enhance the visual amenity of a property.	Shall mean an area of land surfaced by materials such as unit pavers, patio stones, concrete, decorative stonework or other architectural elements designed, including planters, and used to enhance the visual amenity of a property.
	Zoning By-law 001-2021 Standard	R4 - Fourth Density Residential Zone	Proposed Exceptions to the R4 - Fourth Density Residential Zone Requirement
d.	001-2021	R4 - Fourth Density	- Fourth Density Residential
d. e.	001-2021 Standard	R4 - Fourth Density Residential Zone Requirement	- Fourth Density Residential Zone Requirement

Additional zoning exceptions may be identified through the detailed review of the Applications and will be considered in a technical report to a future Committee of the Whole meeting.