

Context Location Map

LOCATION:

Part Lot 23, Concession 4

APPLICANT:

Hatpin Developments Inc.



Attachment

Z.16.044, DA.18.002



Location Map

LOCATION:

Part of Lot 23, Concession 4

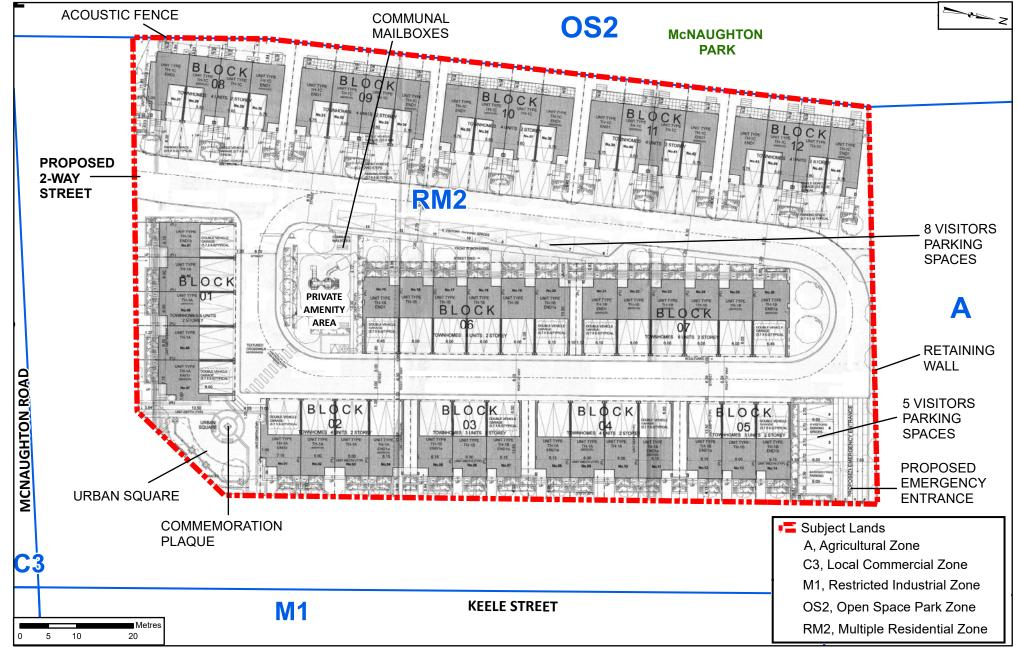
APPLICANT:

Hatpin Developments Inc.



Attachment

FILES: Z.16.044, DA.18.002



Site Plan and Proposed Zoning

LOCATION:

Part of Lot 23, Concession 4

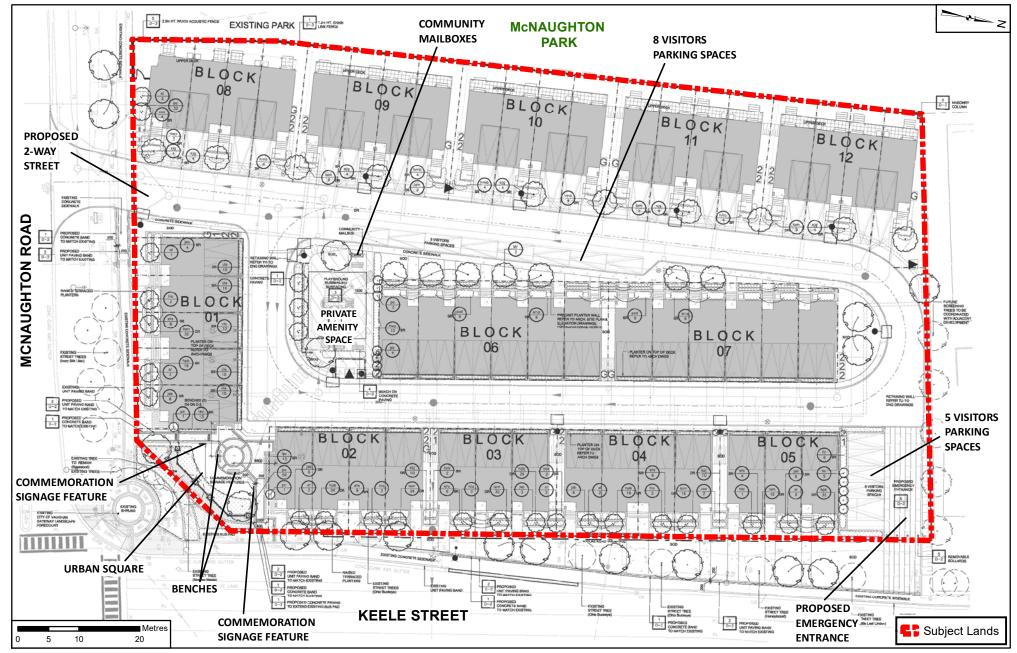
APPLICANT:

Hatpin Developments Inc.



Attachment

FILES: Z.16.044, DA.18.002



Landscape Plan

LOCATION:

Part of Lot 23, Concession 4

APPLICANT:

Hatpin Developments Inc.



Attachment

FILES:

Z.16.044, DA.18.002



BLOCKS 1 - 5: EAST ELEVATIONS - (FACING KEELE STREET)



BLOCKS 8 - 12: EAST ELEVATIONS (FACING INTERIOR STREET)



BLOCKS 6 & 7: WEST ELEVATIONS (FACING INTERIOR STREET)

Not to Scale

Building Elevations (McNaughton Road, Keele Street & Interior Street)

APPLICANT: LOCATION:

Hatpin Developments Inc. Part Lots 23, Concession 4



Attachment

FILES: Z.16.044, DA.18.002



BLOCK 1: NORTH ELEVATION (FACING INTERIOR STREET)



BLOCK 4: WEST ELEVATION (FACING INTERIOR STREET)



BLOCK 6: WEST ELEVATION (FACING INTERIOR STREET)



BLOCK 9: EAST ELEVATION (FACING INTERIOR STREET)

Not to Scale

Building Elevations (Interior Streets)

LOCATION:

Part Lots 23, Concession 4

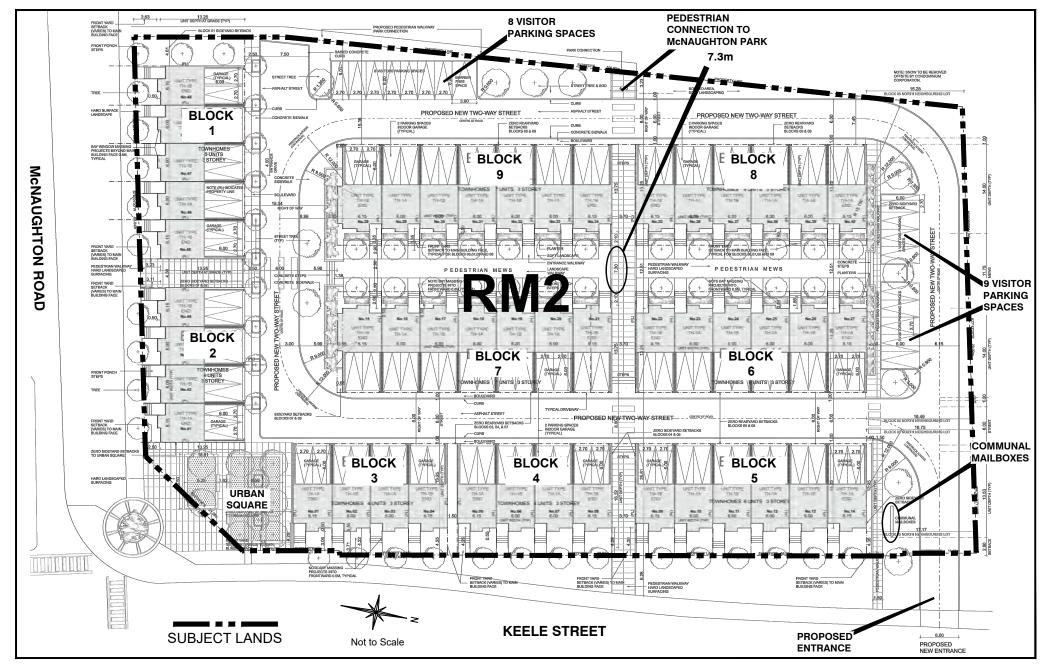
APPLICANT:

Hatpin Developments Inc.



Attachment

FILES: Z.16.044, DA.18.002



Conceptual Site Plan (Public Hearing March 7, 2017)

Location:

Part of Lot 23, Concession 4

Applicant:

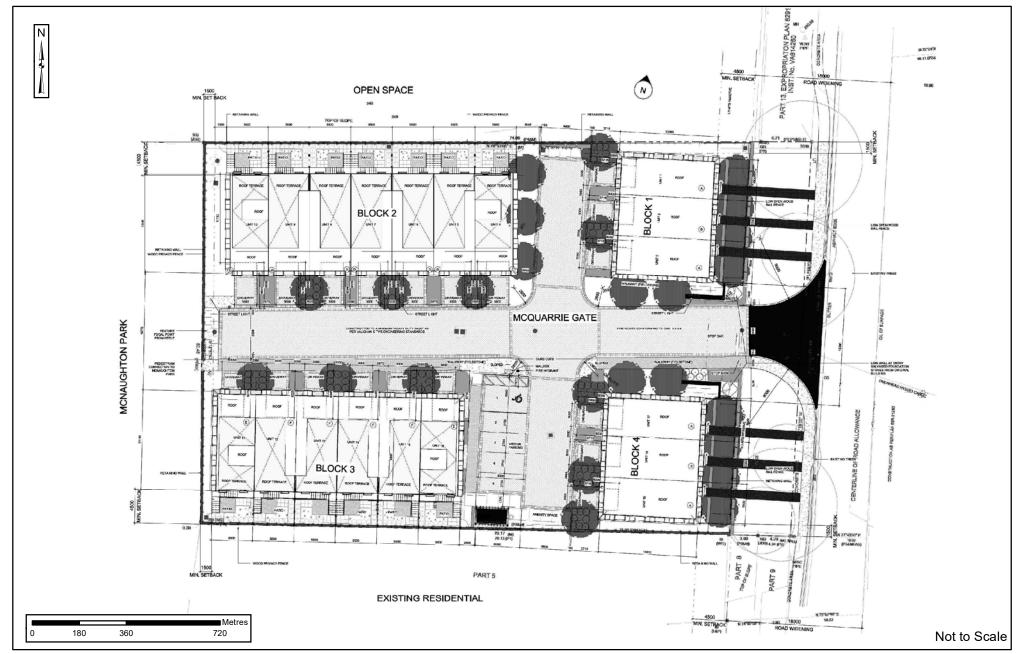
Hatpin Developments Inc.



Attachment

File: Z.16.044, DA.18.002 Date:

March 5, 2019



Site Plan for Gracegreen Real Estate Development Inc. - File DA.15.071

APPLICANT: LOCATION:

Hatpin Developments Inc. Part of Lot 23, Concession 4



Attachment

FILES: Z.16.044, DA.18.002